# **Initial Environmental Examination**

Project Number: 56283-001

July 2023

India: Climate Resilient Brahmaputra Integrated Flood and Riverbank Erosion Risk Management Project in Assam

(Morigaon Subproject, Morigaon District)

Prepared by the Flood and River Erosion Management Agency of Assam for the Asian Development Bank.

#### **CURRENCY EQUIVALENTS**

(As of 22 May 2023) Currency Unit Rupee (INR) 1.00 = \$0.012 \$1.00 = 82.59

#### **ABBREVIATIONS**

AADB - Assam Agroforestry Development Board

ADB - Asian Development Bank

AIFRERMIP - Assam Integrated Flood and Riverbank Erosion Risks

Management Investment Program

DMO - Disaster Management Organization

EARF - Environmental Assessment and Review Framework

EIA - Environmental Impact Assessment
 EIRR - Economic Internal Rate of Return
 EMOP - Environmental Monitoring Plan
 EMP - Environmental Management Plan

FREMAA - Flood and River Erosion Management Agency of Assam

FRERM - Flood and Riverbank Erosion Risk Management

IEE - Initial Environmental Examination

IUCN - International Union for Conservation of Nature IWAI

Inland Water Transport Authority

MFF - Multitranche financing facility

MOEF&CC - Ministry of Environment Forest and Climate Change

NGO - Non Government Organization
PMU - Project Management Unit

PPTA - Project Preparatory Technical Assistance

PCBA - Pollution Control Board, Assam WRD - Water Resources Department

#### **WEIGHTS AND MEASURES**

dB - decibel ha - hectare

km - square kilometer

km - kilometer m - meter mm - millimeter

m<sup>3</sup>/s - cubic meter per second

l - liter

#### **GLOSSARY**

Porcupine Tetrahedron-shaped concrete frames commonly made of six concrete members, each 3 meters long connected with bolts, which are placed in an arrayed manner in the riverbed

to retard river water flow and induce sedimentation.

Revetment A riverbank protection structure constructed on the bottom or banks of a river by placing

a layer of material, such as rock, stones, concrete blocks, or mattresses including sand-

filled geo-textile containers.

Spur A river training structure built from the bank of a river in a direction transverse to the

current, by placing a large quantity of rocks, stones, or concrete blocks (or earth armored

with these heavy materials).

#### **NOTES**

- (i) The fiscal year (FY) of the Government of India ends on 31 March. FY before a calendar year denotes the year in which the fiscal year ends, e.g., FY2023 ends on 31 March 2023.
- (ii) In this report, "\$" refers to US dollars.

This initial environmental examination is a document of the borrower. The views expressed herein do not necessarily represent those of ADB's Board of Directors, Management, or staff, and may be preliminary in nature. Your attention is directed to the "terms of use" section on ADB's website.

In preparing any country program or strategy, financing any project, or by making any designation of or reference to a particular territory or geographic area in this document, the Asian Development Bank does not intend to make any judgments as to the legal or other status of any territory or area.

# **TABLE OF CONTENTS**

EXEC	CUTIVE SUMMARY	1
I. I	NTRODUCTION	5
A.	Project Background	5
В.	Subproject Locations and Components	8
C.	Executing And Implementing Agencies	10
D.	Purpose of this IEE Report	11
E.	Report Structure	12
II. C	DESCRIPTION OF THE SUBPROJECT	13
A.	Project Area	13
B.	Existing Situation	13
C.	Proposed Project and its Rational	14
D.	Proposed Subproject Components	16
E.	Construction Material for Bank Protection	21
F.	Project Benefits	
G.	Implementation Schedule and Project Cost	26
III. A	ANALYSIS OF ALTERNATIVES	27
A.	Introduction	27
B.	Without Project Option	27
C.	With Project Option	27
D.	'Repeated Embankment Retirement' Option	28
IV. F	POLICY, LEGAL, AND ADMINISTRATIVE FRAMEWORK	30
A.	ADB's Environmental Safeguard Policy and Requirement	30
B.	Regulatory Requirements of the Government of India and Assam State	
V. [	DESCRIPTION OF THE ENVIRONMENT	43
A.	Introduction	43
B.	Geographical location	
C.	Project Area of Influence	
D.	Physical Environmental Setting	44
E.	Biological Setting	68
F.	Socio-Economic Settings	92
G.	Physical Cultural Settings	98
VI. A	ANTICIPATED ENVIRONMENTAL IMPACTS AND MITIGATION MEASURES	99
A.	Introduction	99
B.	Summary of Impacts	123
VII. F	PUBLIC CONSULTATION AND INFORMATION DISCLOSURE	124
A.	Overview	124
B.	Public Consultation	
C.	Information Disclosure	130

D.	Adaptive Mechanism	131		
VIII. G	GRIEVANCE REDRESSAL MECHANISM	132		
A.	Need for Project Specific GRM	132		
B.	Division / PIU Level GRC			
C.	District Level GRC	133		
D.	PMU Level GRC	133		
E.	Key Elements of GRM under the project	134		
IX. E	ENVIRONMENTAL MANAGEMENT PLAN	137		
<b>X</b> . <b>C</b>	CONCLUSIONS AND RECOMMENDATIONS	181		
	LIST OF TABLES			
Table	2-1: Details and locations of various components for Morigaon Subproject	. 16		
Table	4-1: Key National Environmental Legislations	. 34		
	4-2: International Conventions and Treaties			
Table	5-1: Project Area of Influence	. 44		
Table	5-2: Land use Pattern in Morigaon District	. 44		
Table	5-3: Land use Within 5 Km Buffer Zone on Either Side of the Project locations	. 45		
Table	5-4: Land use within 1 Km Buffer Zone on either side of the Project locations	. 46		
Table	5-5: Soil Sampling Location within Subproject	. 50		
Table 5-6: Soil Test Report within Subproject		.51		
Table 5-7: Major flood events in Assam state53				
Table	5-8: Flood Affected Areas in the Subproject Districts	. 54		
Table	Table 5-8: Flood Affected Areas in the Subproject Districts			
Table	5-10: Area of Project Districts Affected During the Flood Inundation in May-June 2022	56		
Table	5-11: Major Earthquakes in Assam	. 58		
Table	5-12: Surface Water Sampling Locations	. 60		
Table	5-13: Surface Water Quality Result – Morigaon Subproject	. 60		
Table	5-14: Ground Water Sampling Location	. 62		
Table	5-15: Ground Water Quality Result – Morigaon Subproject	. 63		
Table	5-16: Ambient Air Quality Monitoring Locations and Result	. 65		
Table	5-17: Ambient Noise Monitoring Location & Result	. 66		
Table	5-18: Summary of Key Physical Environmental setting in PAI	. 67		
Table	5-19: Summary of Protected Areas in Assam	. 69		
Table	5-20: Protected Areas and KBAs within 10km of the Project Area	.71		
Table	5-21: Statement of Forest Land in Project Districts	.73		
Table	5-22: Area Estimates of Wetlands in Morigaon	.74		
Table	5-23: List of Butterflies Reported During Primary Survey in Morigaon Subproject	. 82		
Table	Table 5-24: List of Avifauna Reported in Morigaon Subproject.			

Table 5-25: Distribution of Dolphins in Study Area	84
Table 5-26: Dolphins Population sighted in the Dry Season near Project Area	84
Table 5-27: Abundance of dolphin in Brahmaputra mainstream in Project Area	84
Table 5-28: Summary of Endangered Species in Study Area from IBAT Report	87
Table 5-29: Summary of Species Assessment to trigger Critical Habitat in Subproject Area	89
Table 5-30: Summary of Critical Habitat Assessment	89
Table 5-31: Summary of Biological Setting of the PAI	91
Table 5-32: Demographic Details of Project Affected villages	93
Table 5-33: ST and SC Population	94
Table 5-34: Key Socio-economic Features in PAI	97
Table 5-35: Key Physical Cultural Resources in PAI	98
Table 6-1: HE Projects Upstream of Project Area in the Brahmaputra Basin In India	. 109
Table 6-2: Exhaust Emissions for Stationary and Mobile Machinery	. 112
Table 6-3: Increase in Noise Levels due to Operation of various Construction Equipment	. 114
Table 6-4: Educational and Religious properties Impacted in Subproject interventions	. 121
Table 7-1: Summary of Public Consultation Held for Subproject	. 126
Table 7-2: Consultations held with Institutional Stakeholders	. 126
Table 8-1: GRC Members at Division / PIU Level	. 133
Table 8-2: GRC Members at District Level	. 133
Table 8-3: GRC Members at PMU Level	. 134
Table 9-1: Stage Environmental Management Plan (EMP)	. 138
Table 9-2: Environmental Monitoring Plan (EMoP)	. 169
Table 9-3: Capacity Building Program on EMP Implementation	. 177
Table 9-4: EMP Cost	. 179
LIST OF FIGURES	
Figure 1-1: Index Map of CRBIFRERMP Phase - I	9
Figure 1-2: Index Map of Morigaon Subproject	9
Figure 1-3: Location map of Morigaon Subproject	10
Figure 1-4: Organizational Structure for CRBIFRERMP	11
Figure 2-1: Proposed Works	15
Figure 2-2: Representative TCS of AE works	17
Figure 2-3: Photographs of Project Area	17
Figure 2-4: TCS of with Vetiver plantation for protection slope	20
Figure 2-5: Use of Geo textile bags for Existing AE works	22
Figure 2-6: Presence of old Porcupine screens in Project Area	24
Figure 2-7: Typical Cross section & Plan of Porcupine Screens	24

Figure 2-8: Morigaon Subproject - Benefited area	26
Figure 5-1: Land use Within 5 Km Buffer Zone on Either Side of the Project Locations	46
Figure 5-2: Land use Within 1 Km Buffer Zone on Either Side of the Project Locations	47
Figure 5-3: Hydrogeological setup of Morigaon District	49
Figure 5-4: Soil Region Map of Assam	50
Figure 5-5: Soil Sampling Locations within Subproject	51
Figure 5-6: Likelihood of Different Natural Hazards in Assam	52
Figure 5-7: Flood Affected Area in Assam State	54
Figure 5-8: Flood Hazard Map (1998-2007) in Morigaon District	55
Figure 5-9: Flood Inundated areas in Assam State during May-June 2022	56
Figure 5-10: Seismic Zonation Map of India - 2002	
Figure 5-11: Earthquake Hazard Map of Assam	58
Figure 5-12: Seismic Hazard in Morigaon	59
Figure 5-13: Surface Water Quality Monitoring Location within Subproject area	60
Figure 5-14: Ground Water Quality Monitoring Location within Subproject Area	62
Figure 5-15: Ambient Air & Noise Level Monitoring Locations within Subproject Location.	65
Figure 5-16: Ambient Air Quality Monitoring Results	66
Figure 5-17: Ambient Noise Monitoring Result	67
Figure 5-18: Map Showing Protected Areas in Assam	71
Figure 5-19: Map Showing Protected Areas & ESZs in Proximity To Project Sites	72
Figure 5-20: Forest Cover Map of Assam	73
Figure 5-21: Wetland Map of Morigaon	75
Figure 5-22: Photographs of Some Floral Species in the Subproject Area	79
Figure 5-23: Map depicting Dolphins Presence within Project Components Study Area	85
Figure 5-24: Asian Migratory Bird Flyways	86
Figure 5-25: IBAT Screening Map of Key Biodiversity Areas in Project Area	88
Figure 5-26: IBAT Screening Map of Protected Areas in Project Area	88
Figure 8-1: Grievance Redress Process	134
Figure 9-1: Organizational Structure for Environmental Safeguards	174
LIST OF APPENDICES	
Appendix 1: Summary of Flood and Riverbank Erosion Assets to be Constructed	185
Appendix 2: Details of Scope of Works	
Appendix 3: Rapid Environmental Assessment (REA) Checklist	
Appendix 4: National and International Environmental Quality Standards and Guidelines	
Appendix 5: WRD guidelines for Locating, Operating and Rehabilitating Borrow Pits Near Embankment	r the
Appendix 6: IBAT Analysis	
/ NO DO INGO DE 1 NO A 1 I A 1	

Appendix 7: Biodiversity Survey Report by LASA	. 235
Appendix 8: Environmental Monitoring Records	. 259
Appendix 9: Summary of Stakeholder Consultations including Attendance Sheets	. 275
Appendix 10: Annual Environmental Monitoring Report Format	. 288
Appendix 11: Contractor's Monthly Environmental Monitoring Report Format	. 294
Appendix 12: Sample Chance find Protocol	308
Appendix 13: Environmental & Social risk analysis	. 309
Appendix 14: Cumulative Impacts of the Project	323
Appendix 15: Critical Habitat Assessment	330
Risk Management Investment Program (AIFRERMIP)	(Wildlife) tora
Photo Documentations	

### **EXECUTIVE SUMMARY**

- A. The proposed Climate Resilient Brahmaputra Integrated Flood and Riverbank Erosion Risk Management Project (CRBIFRERMP) in Assam will build on the Assam Integrated Flood and Riverbank Erosion Risk Management Investment Program (AIFRERMIP) to increase the reliability and effectiveness of flood and riverbank erosion risk management (FRERM) systems in flood-prone areas. It will focus on the climate-resilient, holistic, integrated, systematic, and reach-wise approach to managing riverbank erosion and the attendant flood risk of the Brahmaputra River in the selected five selected project districts in Assam.
- B. Climate impacts are projected to worsen the floods and riverbank erosion while Assam already suffers from recurrent flooding and continual riverbank erosion from the Brahmaputra River.<sup>2</sup> These are critical development inhibitors of the state as natural hazards and remoteness have led to long-term slower development than the national average, while population growth and density are similar. Therefore, Assam continues to face high poverty, and its socio-economic development has stalled.
- C. To continue the outcome of AIFRERMIP, the project will focus on (i) applying and demonstrating a comprehensive integrated risk-informed approach to build climate and disaster resilience; (ii) transferring knowledge and advanced technologies and practices for holistic natural resources management, asset management, and co-benefits optimization; and (iii) enhancing women's climate and disaster resilience and empowerment. Also, the project will leverage benefits from and collaborate with a World Bank investment aiming at improving integrated water resources management along selected tributaries of the Brahmaputra River system in Assam. <sup>3</sup>
- D. The project is aligned with the following impact: make Assam a disaster resilient state (encompassing substantial and inclusive disaster risk reduction; reduction in loss of lives and livelihoods; increased protection of property and assets; and enhanced capacity to cope with disasters). <sup>4</sup> The project will have the following outcome: climate resilient flood and riverbank erosion mitigation systems in the Brahmaputra River enhanced.
- E. The project will combine structural and non-structural measures in four high-priority floodand erosion prone areas to contribute to the broader stabilization of the river. The four high-priority subprojects characterized by a high risk of riverbank erosion, and valuable assets under threat, are: Dibrugarh (Dibrugarh and Tinsukia districts), Morigaon, Palasbari-Gumi/ Guwahati West (Kamrup rural district) or PGP, and Goalpara. The project CRBIFRERMP aims at delivering on following outputs:
  - (i) Output 1: Climate resilient flood and riverbank erosion risk mitigation measures implemented and maintained in subproject areas.
  - (ii) Output 2: Knowledge-based FRERM planning strengthened

<sup>&</sup>lt;sup>1</sup> ADB. 2010. Report and Recommendation of the President to the Board of Directors: Multitranche Financing Facility - India: Assam Integrated Flood and Riverbank Erosion Risk Management Investment Program, Manila.

<sup>&</sup>lt;sup>2</sup> Since the Great Assam Earthquake in 1950, the river has widened from about 6 kilometers (km) to 9 km along its 650 km course in Assam eroding about 5.5% of Assam cultivable area destroying roads, homesteads, crops, and flood defenses. Since 1954, around 427,000 hectares (ha) of land (equivalent to about 7% of Assam area) have been eroded at an average annual erosion rate of 8,000 ha. Between 2000 and 2018, 93 locations eroded along the main stem of the Brahmaputra River in Assam causing damages to a total length of more than 400 km. Also, 40% of Assam area is prone to flooding by the Brahmaputra River and its tributaries, which is 9.4% of the national flood prone area.

The World Bank-financed <u>Assam Integrated River Basin Management Program (AIRBMP) (\$108 million loan)</u> approval is anticipated in early 2023. It is the first phase of a \$500 million multiphase programmatic approach.

Assam State Disaster Management Authority. 2022. <u>Assam State Disaster Management Plan 2022 Vol. I. (p. 14)</u>.

- (iii) Output 3: Vulnerable people's livelihoods and resilience improved.
- F. Among the non-structural measures Nature-based solutions (NbS) e.g., bioengineering techniques such as the planting of reeds will be pilot tested to be applied to embankment slopes to reduce maintenance requirements from the risk of rain cuts and to provide local stakeholders with income generating activities opportunities through Assam Agroforestry Development Board (AADB). AADB will establish a PIU which will be responsible for implementing the nature-based solutions.
- G. This proposed Morigaon Subproject Initial Environmental Examination (IEE) focuses on continuation of flood protection works along the Brahmaputra River in Morigaon District. There are four project components under the subproject: (i) construction of riverbank revetment and apron works with geo-bags at 5 locations for a total of 15.65 km (Mikirgaon Kathani Tengaguri area for 7.5 km, Kupatimari Balidunga area for 1.9 km, Upstream of Panchali Spur for 0.25 km, Down strean of Panchali Spur to Baralimari for 2 km and Gagolmari to Garubandha for 4 km), (ii) upgrading embankment works for 1.15 km (iii) adaption works/emergency contingency for 0.25 km and (iv) 7 porcupine screens over 3 layers of pre-stressed concrete covering 1 km.
- H. As per the Government of India (GOI) environmental impact assessment (EIA) Notification, 2006, this subproject does not require Prior Environmental Clearance (EC) from Ministry of Forest, Environment and Climate Change (MoEF&CC) or State Environmental Impact Assessment Authority (SEIAA). However if new quarries (for sand and aggregates) will be opened, the subproject should obtain Prior EC and various government permissions including requirement from Pollution Control Board Assam (PCBA). In view of SPS 2009, the categorization of the project was determined using ADB rapid environmental assessment (REA) checklist. Through this checklist, the environmental categorization of CRBIFRERMP was determined by its most environmentally sensitive component that includes direct, indirect, cumulative, and induced impacts in the area of influence. The potential negative impacts were identified in relation to pre-construction, construction and operation phases through due diligence and compliance with environmental requirements of SPS 2009. Morigaon Subproject was assessed according to its components, location, scale, and sensitivity and the magnitude of its potential environmental impacts and documented in this IEE.
- I. Environmental assessment has been conducted for Morigaon Subproject based on detailed project report (DPR) made available by Flood and River Erosion Management Agency of Assam (FREMAA) and Water Resources Department (WRD) and the data provided by LEA Associates South Asian Pvt Ltd (LASA). LASA has been appointed by FREEMA for data collection, and their scope included (i) environmental quality monitoring for air, water, noise and soil; (ii) wildlife and habitat surveys; (iii) physical and socio-economic data including geographical information system (GIS) mapping for land use; (iv) environmental risks identification and analysis; and (v) public consultations. Based on the environmental assessments of the subproject (i.e. risk rating approach), the potential environmental impacts are not adverse, site-specific and few of them are irreversible. In most cases, mitigation measures are designed which are commonly used at construction sites and known to civil works contractors.
- J. Morigaon Subproject located in Morigaon District, is classified as **Environmental Category B** as per the SPS 2009 as no significant impacts are envisaged. Accordingly, this IEE assesses the environmental impacts and provides mitigation and monitoring measures to ensure that there are no significant impacts as a result of the project.
- K. Negative Impacts are not anticipated on Protected Area (PA). The nearest PA is Pobitora Wildlife Sanctuary (WLS) which is around 3.22 km from the subproject as per kml file shared by Principal Chief Conservator of Forest (Wildlife) and Chief Wildlife Warden, Assam, Govt. of Assam. Similarly, the subproject sites are 12.83 km (as per the kml file shared by Wildlife Department) from the Ecological Sensitive Zone (ESZ) of Amchang WLS. The project sites are also within 5-10 km of Orang National Park (NP), which is on the northern bank of the Brahmaputra River. The ESZ of Pobitora WLS & Orang NP are yet to be notified and thus a 10km radius from the boundary of the

PAs shall be taken as ESZ. On 14<sup>th</sup> July 2023, FREEMA obtained no objection letter from the Office of the Principal Chief Conservator of Forest (Wildlife) and Chief Wildlife Warden, Assam for construction activities within the ESZ of Orang NP and Pobitora WLS. As part of condition, the project will ensure that (i) no porcupines will be installed and no adverse impact shall be caused to Ganges River Dolphin (*Platanista gangetica*) and other riparian wildlife including their habitat during project implementation. Ganges River Dolphins and other endangered species found in the Brahmaputra River and other nearby areas are not exclusive to the project site. Based on biodiversity report prepared by LASA, Ganges River Dolphin has been reported from consultee within 100m - 1 km from the river banks, but primarily in the main channels of the Brahmaputra River.

- The area of analysis (i.e., 1 km) for critical habitat assessment has been taken up for all L. subprojects. In addition to the protected areas and IBA, considering International Finance Corporation (IFC) Performance Standard 6 thresholds, it is determined presence of Ganges River Dolphin (an IUCN endangered species) may trigger critical habitat. The primary surveys were carried out summer period (March - April 2023), and couldn't sight any Ganges River Dolphin in the subproject areas. The presence of this species was noted through secondary data sources (i.e. consultations with locals and fishermen). The secondary data doesn't conclusively establish the presence of ≥ 0.5% of the global population AND ≥ 5 reproductive units of the Dolphins in the subproject areas (Criteria 1a and 1c for critical habitat, IFC). The project is in a highly modified area, where anthropogenic activities are found around the riverbanks such as fishing, agriculture, tea gardens and settlements. There may be potential impact to Ganges River Dolphins due to transport of materials for the works through barges. However, construction works will be done during dry season when dolphins are in the deep channels and not nearby river banks. On the other hand, subproject is critical habitat due to fishing activities of local people - areas having biodiversity of significant social, economic, or cultural importance to local communities. The Dibrugarh subproject also triggers possible critical habitat due to proximity to Dibru-Saikhowa National park. ADB SPS, 2009 requires no net loss of biodiversity for a critical habitat area. The project will demonstrate measures on the lesser impacts to biodiversity through Nature-based solutions (NbS) such as bioengineering techniques of planting reeds along embankment slopes. A Biodiversity Action Plan (BAP) was prepared to provide actions in managing risks against wildlife in the area. It is also proposed that PISC shall be conducting a detailed biodiversity and ecology survey and assessment for the entire project area (encompassing the four subproject areas) during the project implementation period. The data collected from the surveys will further bolster the population census data of the Ganges River Dolphin. The PISC and PMU shall subsequently include the results and any revisions of the BAP to update IEE and submitted to ADB for necessary actions for disclosure.
- M. However, no damage to the habitat of these species is anticipated at this stage. There are no other environmental sensitive resources found in the project area which are likely to be affected by the project. Efforts shall also be made by the contractors to ensure that construction waste does not end up in the water and channels are not obstructed. The geo-bags and other material used by the WRD as emergency flood protection measures needs to be properly disposed. All works along the river areas are minor and involve mostly earth works by local workers. Construction camps will be located outside of the villages and destruction of the existing vegetation will be minimum. Furthermore, care will be taken for construction not to obstruct the breeding period (April August) in the fish breeding sites.
- N. During the construction phase, a number of trees along the embankment are likely to be cut. If the compensatory afforestation at the rate of 1:10 (10 trees to be planted against each tree cut) are implemented effectively and survival rates are monitored, the result will be positive. The cost of compensatory afforestation is part of EMP. Project activities are likely to induce other environmental impacts during construction, but these will be temporary and reversible. Implementation of the prescribed mitigation measures in Chapter 6 (Anticipated Environmental Impacts and Mitigation

Measures) including the environmental management plan and monitoring plan will minimize temporary impacts.

- O. The land acquisition and resettlement impact are likely triggered in both the anti-erosion (AE) works, flood protection works, and the new embankment constructions involving both legal title holders and squatters. The Resettlement Plan (RP) being prepared parallelly for the subproject shall cover the details of the households likely to be affected and compensation to the affected persons as applicable per ADB SPS, national and state laws.
- P. The stakeholders were involved in developing the IEE through discussions on-site and a public consultation workshop at village level, after which views expressed were incorporated into the IEE and in the planning and development of the project. Apart from on-site public consultations, secondary stakeholder <sup>5</sup> meetings were held. The IEE will be made available at public locations and will be disclosed to a wider audience via the ADB and FREMAA websites. The consultation process will be continued and expanded during project implementation to ensure that stakeholders are fully engaged in the project and have the opportunity to participate in its development and implementation. A grievance redress mechanism (GRM) is described within the IEE to ensure any public grievances are addressed quickly.
- Q. The institutional arrangement for implementing environmental management plan (EMP) has been established: the Project Management Unit (PMU) will take an overall responsibility to implement the EMP and to address other environmental issues associated with the project, if any. The PMU is supported by an environment specialist to ensure compliance with environmental safeguards. The PMU will be assisted by WRD and AADB as project implementation units (PIUs). WRD's PIU will be supported by two environment officers for implementing the environmental safeguard requirements. The monitoring system has also been developed. The contractor will appoint an Environment, Health and Safety officer/focal person and will be required to submit a report on the implementation of the EMP on monthly basis while the PIU will also routinely carry out field monitoring. The PMU will be assisted also by the project implementation support consultant's team with an environmental specialist as member of the team. Annual reports on monitoring the implementation of the EMP and monitoring environmental quality will be submitted to ADB.
- R. The proposed subproject will have net benefits in terms of soil erosion and preventing progression of land loss. It is estimated that 40,178 Ha. as well as approx. 2,00,000 numbers of population will be benefited from the subproject interventions. The project is likely to bring positive impact to wetlands, pond fisheries and agricultural productivity due to protection from flood and reduced sedimentation. The introduction of NbS (pilot) shall be beneficial in strengthening the flood protection works and embankment besides rejuvenating some wetlands along the Brahmaputra basis.
- S. The project activities shall have an incremental impact on the local socio-economics by: (a) reducing impact of annual floods, (b) increase source of livelihood in agriculture, fisheries, etc. thus aiding poverty reduction, (c) creating employment opportunities in this project and else, (d) women involvement and empowerment and (e) reducing the negative impacts of climate change. The project shall have overall positive impact on the life of the inhabitants in the subproject area.
- T. Overall, there are no significant negative environmental and socio-economic impacts associated with the proposed project that cannot be mitigated to negligible or acceptable levels. There is full local community acceptance of the project. All required mitigation measures and monitoring are documented in the EMP. The observations and conclusions from the IEE, the project

<sup>&</sup>lt;sup>5</sup> Including various departments of Guwahati University, community in general, forest & wildlife department, fisheries and agriculture department, PCBA, Agriculture and Fisheries departments, Brahmaputra Board, Assam Inland Waterways Transport Development Society (AIWTDS), Assam Rural Infrastructure and Agricultural Services (ARIAS) Society, Assam Agribusiness and Rural Transformation Project (APART), Assam Project on Forest and Biodiversity Conservation Society (APFBCS), various NGOs and CBOs, and the executing and implementing agencies (FREMAA, WRD, AADB,) etc.

appears to be acceptable for implementation, as designed according to GoI and ADB environmental and technical standards and policy requirements.

#### I. INTRODUCTION

### A. Project Background

- 1. The livelihoods of people in the state of Assam are affected by water-related disasters including floods and riverbank erosion especially due to the vast flat floodplain of the Brahmaputra River one of the world's largest rivers. Climate change impacts exacerbate these disasters and are projected to worsen the floods and riverbank erosion while Assam already suffers from recurrent flooding and continual riverbank erosion from the Brahmaputra River. These are critical development inhibitors of the state as natural hazards and remoteness have led to long-term slower development than the national average, while population growth and density are similar. Therefore, Assam continues to face high poverty, and its socioeconomic development has been hindered.
- 2. Riverbank erosion is one of the most prominent causes of disasters in Assam due to highly dynamic morphology of the Brahmaputra River and its tributaries. Since the Great Assam Earthquake in 1950, the river has widened from about 6 kilometers (km) to 9 km along its 650 km course in Assam eroding about 5.5% of Assam cultivable area destroying roads, homesteads, crops, and flood embankments. Since 1954, around 427,000 Hectares (Ha.) of land (equivalent to about 7% of Assam area) have been eroded at an average annual erosion rate of 8,000 Ha. Between 2000 and 2018, 93 locations eroded along the main stem of the Brahmaputra River in Assam causing damages to a total length of more than 400 km. Riverbank erosion disproportionately affects the poor, who face significant social hardships, such as loss of homesteads, lands, and crops, and are often displaced to fringe lands or urban slums. Disaster risks increase as the population grows, and the high population density of the state hinders people moving away from disaster-prone areas.
- 3. Erosion damage also extends to public infrastructure, including roads and flood embankments, and the high occurrence of riverbank erosion hinders construction and rehabilitation of flood embankments. About 40% of the state (i.e., about 9.4% of the national flood prone area) is inundated on average annually during the monsoon by the Brahmaputra River and its tributaries, resulting in damages and loss of assets and crops. The threat of recurrent floods and riverbank erosion also discourages investment and leads to lower economic growth in the riparian areas. Effective flood and riverbank erosion risk management is therefore essential for economic growth, livelihood improvement, and poverty reduction in these locations. With a growing population as well as the expansion of settlements within the floodplain, future development will need to be carefully managed to protect the population from water-induced disasters. In addition, most of the length of the existing embankments system cannot be relied upon for protection from floods; during severe flood events, embankments are often overtopped or even breach which often leads to disaster. Furthermore, the growing population demands more reliable protection from riverbank erosion and flooding to safeguard their increasing assets and to sustain economic development.

- 4. Securing the livelihoods of the population living on floodplain needs to be addressed through public sector interventions aiming at: (i) mitigating the economic losses and social displacement caused by riverbank erosion, (ii) reducing the economic losses resulting from flooding, and (iii) providing a secure environment to facilitate an increase in agricultural and industrial production and to enhance related economic activities.
- 5. The multi tranche financing facility (MFF) between the Government of India and the Asian Development Bank (ADB) for the Assam Integrated Flood and Riverbank Erosion Risk Management Investment Program (AIFRERMIP) was approved by ADB in 2010. The facility increased the reliability and effectiveness of flood and riverbank erosion risk management systems in priority reaches along three subprojects of the Brahmaputra River through structural and nonstructural interventions, policy strengthening, and institutional and knowledge bases. The second and final tranche of the MFF was physically completed on 18 October 2020. Over the past 20 years, ADB has supported development and innovation of a cost-effective systematic river stabilization approach introduced in Assam in 2010 via AIFRERMIP, providing a first opportunity to increase the state's disaster resilience and paving the way for replicability.
- 6. Under the AIFRERMIP, Flood and River Erosion Management Agency of Assam (FREMAA) was established by the state government as the project's executing agency to demonstrate holistic and sustainable Flood and Riverbank Erosion Risk Management (FRERM) in partnership with ADB. The investment has demonstrably strengthened FREMAA through capacity building.
- 7. Following the request of the State Government of Assam for a follow-on project, in early 2022, the Department of Economic Affairs (DEA), Government of India (GoI) posted to ADB a follow-on investment for external assistance of \$400 million under which urban, suburban, and productive rural and other strategic sites have been prioritized for protection by improving key flood and riverbank erosion risk management (FRERM) infrastructure, such as flood embankments, riverbank protection, and flood management structures, and by enhancing or introducing a range of nonstructural protective measures to development capacity at state and local communities level. The title of this new investment is Climate Resilient Brahmaputra Integrated Flood and Riverbank Erosion Risk Management Project (CRBIFRERMP) in Assam.
- 8. The CRBIFRERMP proposed to be financed by ADB will focus on the main stem of the Brahmaputra River in Assam and follow a climate resilient, holistic, integrated, systematic, and reach-wise approach to managing riverbank erosion and the attendant flood risk, while the World Bank-financed Assam Integrated River Basin Management Program (AIRBMP) focuses on river basins of selected tributaries of the Brahmaputra River in Assam.
- 9. The project will combine structural and nonstructural measures in four high-priority floodand erosion prone areas to contribute to the broader stabilization of the river. The four high-priority subprojects characterized by a high risk of riverbank erosion, and valuable assets under threat, are: Dibrugarh, Palashbari-Gumi/Guwahati West, Morigaon, and Goalpara.
  - (i) Output 1: Climate resilient flood and riverbank erosion risk mitigation measures implemented and maintained in subproject areas. The project will combine structural and nonstructural measures in four subproject areas to stabilize their river reaches by applying an integrated river stabilization approach that was developed and refined under the earlier ADB-financed Jamuna–Meghna River Erosion Mitigation Project (JMREMP), AIFRERMIP, and the ongoing Flood and Riverbank Erosion Risk Management Investment Program (FRERMIP) in Bangladesh.<sup>6</sup> Specifically, this output will include: (i) constructing

-

<sup>6</sup> ADB. 2014. Report and Recommendation of the President to the Board of Directors: Multitranche Financing Facility to Bangladesh: Flood and Riverbank Erosion Risk Management Investment Program. Manila. Innovative features developed under JMREMP, AIFRERMIP, and FRERMIP, include sustainable low-cost sand-filled geotextile bag revetments placed underwater in combination with nature-based solutions will be expanded under the project.

about 60 km of riverbank erosion protection and 14 km of adaptation/emergency works to stabilize the river and improve the river's navigability; (ii) placing about 32 km (194 screens) of pro-siltation measures such as porcupines to induce sediment deposition thereby reclaiming riverine land; and (iii) constructing/rehabilitating/widening about 4.4 km of climate resilient flood embankments including regulators, fish passes and drainage structures in critical areas to maintain river-floodplain interconnectivity to enhance biodiversity <sup>7</sup> (See Appendix 1 and 2 for details of the scope of works). As learned from prior investments, construction contracts will include provisions for five years of monitoring, adaptive maintenance, and emergency works from construction completion, to improve sustainability. Nature-based solutions, such as reed plantations that promote sediment deposition and reduce rain cuts on slopes, will be pilot tested.

- Output 2: Knowledge-based FRERM planning strengthened. This output will further (ii) develop key agencies' knowledge bases by improving various decision support tools initiated under AIFRERMIP and will strengthen the state's institutional capacity to deliver FRERM, thereby promoting disaster resilience of the state and affected communities. Specifically, Output 2 will: (i) strengthen flood forecasting and early warning systems in close collaboration with others; (ii) undertake flood mapping to identify people and infrastructure at risk of flooding and facilitate better land use planning and management on risk-sensitive land; (iii) improve erosion prediction and embankment breach models to prioritize maintenance; (iv) enhance asset management systems and conduct life-cycle reliability analyses to improve budget and maintenance decisions; (v) gather data through topographic and bathymetric surveys, flow and sediment measurements, and asset condition surveys; and (vii) strengthen existing guidelines for flood and riverbank protection design to address climate impacts and resilience, update river stabilization principles, and document the effectiveness of nature-based solutions. These outputs will also contribute to an update of the 2020 Flood and Erosion Management Plan.
- (iii) Output 3: Vulnerable people's livelihoods and resilience improved. This output will directly improve the livelihoods and disaster resilience of poor and destitute people living on the flood embankments and charlands within the project areas and who are routinely severely affected by floods and riverbank erosion. It will specifically target women. Interventions will: (i) establish modern weaving centers, provide sewing machines, and train female headed households and female self-help groups to spin, weave, and market silk; (ii) increase vegetable production by providing climate resilient seeds, promoting improved agricultural practices, and extending marketing support; (iii) provide vocational training for unemployed youth; (iv) raise awareness on flood and riverbank erosion; and (v) strengthen disaster preparedness and emergency response (through also provision of equipment at district/regional level). Support for subsistence and small farmers will include: (i) assistance creating agriculture and fisheries businesses; (ii) identifying alternative income opportunities associated with the nature-based solutions in Output 1;8 and (iii) improving rural markets. Further, the graduation approach will be piloted to complement the various state-led initiatives that strengthen beneficiaries' wellbeing by providing livelihood assistance through agriculture, livestock, fisheries, industries, and vocational training

The new or rehabilitated embankments will be designed to accommodate: (i) multipurpose use, (ii) a 100-year flood return period water level, including sufficient base width and freeboard for climate impacts related increases in water levels.

-

New livelihood opportunities will arise from nature-based solutions along embankment slopes and reed plantations on charlands as well as from the revival of *beels* resulting in new fishing opportunities.

activities.<sup>9</sup> Beneficiaries will be producer collectives registered as Farmer Producer Companies (FPC) in the vicinity of the Brahmaputra River.

### **B.** Subproject Locations and Components

10. Under CRBIFRERMP four high-priority subprojects characterized by a high risk of riverbank erosion, and valuable assets under threat have been selected. The locations of the subprojects are (i) Dibrugarh, (ii) Palashbari-Gumi/Guwahati West, (iii) Morigaon, and (iv) Goalpara are shown in Figure 1-1. This report covers the IEE of subproject in Morigaon District.

<sup>9</sup> The graduation approach combines cash transfers with an asset transfer, financial inclusion, tailored skills training, livelihood development, social inclusion, and life-skills coaching and psychosocial support. Cash transfers will be made to FPCs, not individuals.

PUBLIC. This information is being disclosed to the public in accordance with ADB's Access to Information Policy.

.

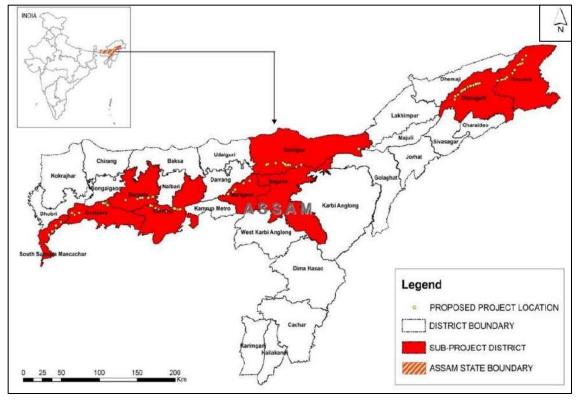


Figure 1-1: Index Map of CRBIFRERMP Phase - I

Source: FREMAA and WRD

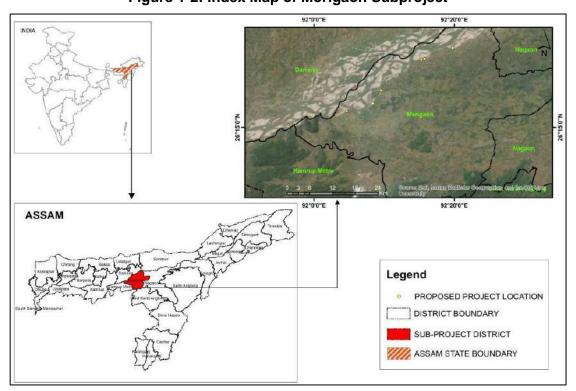


Figure 1-2: Index Map of Morigaon Subproject

Source: FREMAA and WRD

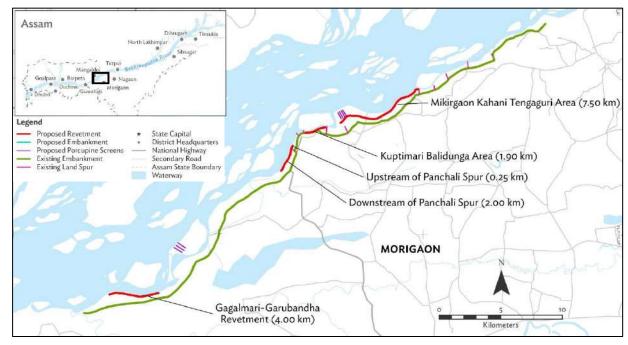


Figure 1-3: Location map of Morigaon Subproject

Source: ADB, WRD & FREMAA

- 11. The Project will involve construction of bank revetment and apron works with geo-bags for a total length of 15.650 km, upgrading the existing embankment for 1.150 km and placing 7 numbers of screen over 3 layers of Prestressed Concrete (PSC) porcupine is proposed covering 1.000 km. The subproject location and alignment are shown in Figures 1-2 and 1-3.
- 12. There are four project components under Morigaon Subproject:
  - (i) Riverbank Revetment/anti-erosion (AE) works with Geo-textile bags for a length of 15.650 km at the following reaches
    - a. Mikirgaon Kathani Tengaguri area: 7.5 km
    - b. Kupatimari Balidunga area: 1.9 km
    - c. Upstream of Panchali Spur: 0.25 km
    - d. Downstream of Panchali Spur to Baralimari: 2 km
    - e. Gagolmari Garubandha: 4 km
  - (ii) Upgrading embankment for a length of 1.15 km
  - (iii) Emergency works for 0.25 km
  - (iv) Porcupine screens at 7 locations for a length of 1 km at the upstream (U/S) of the channels responsible for the erosion are also proposed
- 13. This IEE report is prepared to identify any potential impacts and outcome is preparation of an environmental management plan (EMP) to avoid and minimize the impacts.

### C. Executing And Implementing Agencies

14. The project CRBIFRERMP shall be executed by the State of Assam acting through FREMAA as executing agency and acting as PMU. FREMAA, the executing agency, will oversee, monitor progress, lead the land acquisition process, ensure full compliance with environmental and social

safeguards, and report the progress. WRD - PIU will be the key implementing agency of the project and will be responsible for the works (preparation of bidding documents, procurement, implementation, supervision). Assam Agroforestry Development Board (AADB) will be an implementing agency of the project and will be responsible for the nature-based solutions with the support of FREMAA for the procurement. A PISC shall support and provide assistance to PMU/PIU in execution and implementation of the project. The organizational structure of FREMAA is indicated in the Figure 1-4.

**Partner Agencies** Flood and River Erosion Asian Management Agency of **AIWDTS** Assam Development ASDMA Bank BB (Executing Agency) Water Resources Assam Agroforestry Department **Development Board** (Implementing Agency 1) (Implementing Agency 2) **Project Implementation Units** Project Implementation Units 6 Field Offices: 5 Field Offices: Tinsukia Tinsukia Dibrugarh Dibrugarh Morigaon Morigaon Guwahati West Palasbari-Gumi Palasbari-Gumi Goalpara Goalpara supported by **Project Implementation Support Consultant** 

Figure 1-4: Organizational Structure for CRBIFRERMP

Source: ADB

### D. Purpose of this IEE Report

- 15. ADB requires the consideration of environmental issues in all aspects of the Bank's operations, and the requirements for environmental assessment are described in ADB's Safeguards Policy Statement (SPS) 2009. Accordingly, this initial environmental examination (IEE) has been conducted to assess the environmental impacts and provide mitigation and monitoring measures to ensure that impacts will be addressed because of the subprojects.
- 16. The categorization of the project was determined by using ADB rapid environmental Assessment (REA) checklist (Appendix 3). Due diligence and environmental assessment of the subproject utilized different information such as: (a) environmental quality monitoring for air, water, noise and soil; (b) wildlife and habitat surveys; (c) physical and socio-economic data including geographical information system (GIS) mapping for land use; and (d) public consultations. The

potential negative impacts were identified in relation to pre-construction, construction and operation of the infrastructures through environmental risks identification and analysis (see Appendix 13). Results of the assessment show that the subproject is unlikely to cause significant adverse impacts. Thus, this IEE has been prepared in accordance with ADB SPS requirements for environment Category B.

- 17. This IEE is prepared for selected subproject area at Morigaon District. The project will combine structural and nonstructural measures in four high-priority flood and erosion prone areas to contribute to the broader stabilization of the river. This IEE is based on the detailed project report prepared by the FREMAA and WRD. The IEE is based mainly on field reconnaissance surveys, field monitoring (environmental) survey and secondary sources of information. Stakeholder consultation is an integral part of the IEE.
- 18. The implementation of the subprojects will be governed by GoI and the state of Assam, and other applicable environmental acts, rules, regulations, and standards. Environmental safeguards requirements will be followed in accordance with the ADB SPS, 2009. During the design, construction, and operation, the project will apply pollution prevention and control technologies and practices consistent with ADB SPS, 2009 and international good practice, as reflected in internationally recognized standards.
- 19. FREMAA either directly or through its consultant's shall update the IEE report if there are changes in the designs, components, interventions or project area in the future to adequately reflect the changes.

#### E. Report Structure

20. The report has been structured in compliance with ADB SPS, 2009 and contains the following ten (10) sections including the executive summary at the beginning of the report:

Executive Summary

- I. Introduction
- II. Description of the Project
- III. Analysis of Alternative
- IV. Policy, Legal, and Administrative Framework
- V. Description of the Environment
- VI. Anticipated Environmental Impacts and Mitigation Measures
- VII. Public Consultation and Information Disclosure
- VIII. Grievance Redress Mechanism
- IX. Environmental Management Plan
- X. Conclusion and Recommendations

#### II. DESCRIPTION OF THE SUBPROJECT

#### A. Project Area

- 21. The project area falls in Morigaon District of Assam. The subproject sites are situated between Mikirgaon in Laharighat revenue circle & Garubandha area in Mayong revenue circle. The project sites are under Laharighat, Bhuragaon & Mayong Revenue Circles respectively in Morigaon District of Assam. The subproject area is approachable by road and is at a distance of about 25 km from Morigaon Town on the South bank of Brahmaputra River from Mikirgaon Kathani to Burgaon area. The project sites are as per WRD detailed project report (DPR) are in between 26°26'21.70"N, 92°19'46.07"E and 26°17'19.64"N, 92° 4'40.56"E, at an elevation between 54m 64m from the mean sea level.
- 22. The project area covers thickly populated settlements of Pambori, Kathani, Bagalipara, Mohmari Pathar, Tengaguri Kachari Gaon, Borhollow kanda, 2 No Borkur, Balidunga, Kupatimari, Bhuragaon Rev.Town, Dighaliati, Baramari Pam, Baramari Gaon, Pabakhati, Garubandha etc. The total benefited area will be about 40,178 Ha. and a population of 2,00,000. The location of the project area is given in Figure 1-2.

### B. Existing Situation

- 23. After great earthquake of 1950, silt load of Brahmaputra River is rapidly increased and deposited silt on its beds in the plains where velocity is reduced. The maximum silt load of Brahmaputra is 700 million tons/day during peak discharge. Thus, the river underwent geomorphological changes since 1950's great earthquake and gradually developed braiding nature dividing into many small channels on deposition of huge sediment on its bed in the plain region. Thus, creating bank erosion on one side and formation of chars become a continuous phenomenon. Due to braided nature, oblique channel gets developed between the sand chars which changes their magnitude and orientation after each flood. These oblique channels are found to be primarily responsible for bank erosion.
- 24. Due to abrupt change of river configuration, the flow of Brahmaputra River loses its dynamic equilibrium and ultimately unloads its slit and sediment forming numerous sand chars. Due to formation of these sand chars, the flow pattern of the river becomes oblique specially during draw down stage of river and attach to its bank causing erosion. The Brahmaputra River has shifted over time towards the south bank, in the past decade it had formed a more established channel. Most part of the banks here are clayey with slow erosion rates, however, in places the existing embankment has been repeatedly undercut, resulting in a long history of embankment failure and consequent retirement.
- 25. The Mikirgaon and its adjoining reach upto Garubandha on southern bank of Brahmaputra River under Laharighat and Bhuragaon & Mayong Revenue Circle in the Morigaon District of Assam is situated on the highly braided reach of the Brahmaputra River and has been experiencing continuous bank migration process and is a chronic problem since the great earthquake of 1950. In these reaches, the river bank erosion has been a serious problem since last 20 years. From 2002 to 2022 total land area eroded in this reach is about 60.27 sqkm which is about 4.1% of the area of Morigaon District. Due to reorientation of sand chars, change of morphology of the river at upstream of the area, the southernmost channel has become the mainstream of the Brahmaputra River and has been flowing in a transverse gradient exerting heavy pressure on south bank in this reach. The bank material being sandy in nature, and due to non-existence of any natural barrier or any protective measures in this reach, and with the migration of thalweg very close to the river bank, the bank erosion continued unabated and several villages have been eroded away along with huge area of homestead and cultivable land. The situation in the area has been further aggravated with the

extension of sand char on the opposite bank towards the bank line channel. The continuous bank migration in this reach has brought the eroded bank very close to the existing B/dyke. The continued erosion in these areas has rendered hundreds of families homeless and at present they have been taking shelter on B/dyke. The severe erosion has been posing great threat to the existence of the B/dyke system from Dhing to Hilloikhunda in the above reaches. If the erosion in these reaches is allowed to continue at the present rate, there is very likelihood of breach of the newly constructed embankment and in that event large scale devastation will occur. The breach in this reach will lead to avulsion of the Brahmaputra with the dead channel and low-lying areas of Gerua parallel to the Brahmaputra and will cause isolation of Bhuragaon township from the mainland of Morigaon district. Therefore, to save the Mikirgaon - Kathani to Garubandha area from the eminent devastation due to erosion and breach, it is utmost necessity to arrest the riverbank erosion in these reaches.

- 26. In between 2002 2016, historical data has shown that the Brahmaputra River has eroded about two km width of land towards the country side rendering hundreds of families landless and homeless till 2016. The embankment at the Mikirgaon area near the upstream reach of the project site had been breached due to erosion during the flood period of 2016. Similarly, during the period from 2002 to 2016, in the Bhuragaon Baralimari area, the river has eroded about 2 km width of land towards country side in the middle reach of the proposed project and also eroded the embankment in the area during the flood of 2016. In the Gagalmari area, the river has eroded about 4 km width of land towards country side. Huge erosion has occurred at the Mikirgaon area and the embankment in this reach has completely eroded away. The erosion has also continued in the Bhuragaon Baralimari area and in the Gagalmari Burgaon area. The satellite images of November 2018 and October 2019 reports that erosion has been continued unabated at Mikiragaon area.
- 27. To save the Mikirgaon and its adjoining areas from flood inundation, retirement embankment from Kathani to Tengaguri area was constructed in the year 2020. As there are no permanent antierosion measures are taken up in the area, erosion continued unabated as observed from the changes of bank line in satellite image of November 2020 and satellite images of October 2021. Due to breach of the embankment in 2016 at downstream of Bhuragaon, the area from Bhuragaon to Khatobori in the downstream reach was always inundated during the flood period from 2016 to 2021. To save the area from flood inundation, new retirement embankment has been constructed in 2022.

### C. Proposed Project and its Rational

- 28. At present, measures for sediment management in the entire river have not yet been viable. Except some reaches of the river where both banks are of hard soil mass, most reaches have been widened by erosion to 10-15 km wide in place of its original width of 3 to 4 km. Such rapid changes in configuration are multiplying the problem year after year. The DPR prepared by WRD states that approx. 60.27 km² (roughly 4.1% of the area of Morigaon District) of valuable land has been eroded in the project reach since 2002 to 2022.
- 29. From the satellite image of September 2022, it has been observed that erosion has been continuing in Mikirgaon area and has been extended towards downstream. In the Bhuragaon Baralimari area as well as in Gagalmari Garubandha area also the erosion has been continued unabated. From the satellite image of 2016 through 2022, it has been observed that huge loss of land has been occurred and without taking up any anti-erosion measures, Mikirgaon and its adjoining areas will continue to loose huge valuable land and erosion will cause breach of the newly constructed and old embankment at Mikirgaon and its downstream area. The erosion and breach of the embankment will adversely affect the Mikirgaon to Garubandha area and Morigaon district as a whole.
- 30. Though many reaches in the project district are exposed to flood pressure and damages, only the most vulnerable reaches, where raising and strengthening works are required have been

considered under the project. With the implementation of the project, several govt. infrastructures including school buildings, hospitals and public utility buildings, road communications, etc. which are now in the vulnerable and threatened areas will be protected from erosion. A large land area including homestead and agricultural lands belonging to private ownership, presently in the vulnerable section too shall be protected and shall thus benefit the socio-economic development of the people living nearby the Brahmaputra River in the subproject area. It is estimated by WRD that approximately 40,178 ha and 2,00,000 people will be benefited due to the project. The project is thus essential for a permanent solution to combat against erosion of Brahmaputra River.

- 31. As per recommendations of the Master Plan prepared by the Brahmaputra Board, this project is prepared for the benefit of nearby habitants incorporating AE works, strengthening of spur, and launching of PSC porcupines at Morigaon District.
- 32. Further, the projections of a climate change impacted future are not inevitable. Climate change has emerged as the most pressing challenge of the 21st century. Assam is extremely vulnerable to climate change due to both, its geographic proximity to the delta region and poor socioeconomic conditions. The state is characterized by high rainfall and a subtropical climate. It gets annual floods and frequent droughts, both of whose severity has risen due to adverse climatic conditions. There is a high degree of certainty that average air temperature will increase global temperatures impact specific features of the environment also is uncertain. Furthermore, how increased global temperatures impact specific features of the environment also is in certain. However, anthropogenic warming of the earth is expected to have significant impacts on the riverine processes of the Brahmaputra. The changes are expected to increase the risk of flooding and riverbank erosion. Looking forward, heavy precipitation events are projected to increase (along with temperatures) through the 21st century, to a level from 50 percent to as much as three times the historical average. During 2022 June, Assam has recorded an excess rainfall of 109 percent. As per the meteorological department, the state has witnessed 528.5 millimeters of actual rainfall against the normal 252.8 millimeters.
- 33. The projected increased duration and/or intensity of monsoon rainfall will result in increased internal drainage requirements and higher peak flows of the Brahmaputra (Department of Environment and Forest, Government of Assam, 2015. Assam State Action Plan on Climate Change 2015-2020). Higher peak flows will result in higher water levels, deeper scour and higher flow velocities. Flood and erosion risk mitigation structure designs must account for these potential changes to provide security to the people of Assam. The spots where the works are proposed to be carried out under this project are indicated in the Figure 2-1.



Figure 2-1: Proposed Works

Source: FREEMA & WRD

#### D. Proposed Subproject Components

#### a. Structural Measures and Civil works

34. To protect the community from land erosion of Brahmaputra River bank revetment is necessary. Erosion protection by construction of bank revetment and apron are proposed. For aprons 29.00m x 0.90 m A type sand filled geo-bags in 6 layers are proposed. The type A geo-bag size shall be 1.03m x 0.70m. Toe keys of size 3.00m x 0.90m each (using 2 layers of polyvinyl chloride (PVC) coated wire netting box with size 1.50 m x 1.50 m and thickness of 0.45 m for a total thickness of 0.90 m in 2 layers of cage) with sand filled geo-bags are proposed after the apron works. The toe keys shall be laid over 300 gram per square meter (gsm) geo-textile filter media. Post the toe keys, a in bank pitching of 3-layer silt filled type A geo-bags shall be laid over 300 gsm geo-textile filter sheets on trimmed bank slope of 1:2. Erosion protection work with sand filled geotextile bags are proposed near Mikirgaon - Kathani - Tengaguri area (7.5 km), Kupatimari -Balidunga area (1.9 km), upstream of Panchali Spur (0.25 km), downstream of Panchali Spur to Baralimari (2 km) and Gagolmari – Garubandha (4 km). The total stretch in of river bank revetment is 15.650 km. Also 7 numbers of screen over 3 layers of PSC porcupine are proposed for 1 km. upgrading the embankment is proposed for 1.15 km. Table 2-1 shows the details and locations of various components of the proposed work.

Table 2-1: Details and locations of various components for Morigaon Subproject

SI. No.	Infrastructure component	Component details and location
1	New Embankment (km)	None
2	Upgrading Embankment (km)	1.15 km
3	Sluice gate (no.)	None
4	Riverbank Revetment (km)	<ul> <li>Mikirgaon - Kathani - Tengaguri area: 7.500 km</li> <li>Kupatimari - Balidunga area: 1.9 km</li> <li>Upstream of Panchali Spur: 0.25 km</li> <li>Down stream of Panchali Spur to Baralimari: 2 km</li> <li>Gagolmari - Garubandha: 4 km</li> <li>Total: 15.650 km</li> </ul>
5	Adaption works/Emergency contingency (km)	0.25 km
6	Porcupine (no./km)	7 screens covering 1 km
7	Other works	None

Source: FREMAA and WRD

### 35. The protection works include:

- (i) 6 layers of sand filled geo-bags, within an apron for a width of 30 m apron of size 30.00m width x 0.90m thickness (type-A geo-bags)
- (ii) 3 m wide and 0.9 m thick toe key in PVC coated wire netting cages of size 1.50m x 1.50m x 0.45m in two layers filled with sand filled geo-bags over 300gsm geo-textile filter sheet
- (iii) Slope pitching with Type-A geo -bag of 45cm thickness over 300 gsm geo-textile filter sheets on trimmed bank slope of 1:2
- (iv) 7 Porcupine screens in 3 layers at upstream of proposed AE reaches

PITCHING = 0.45 M THICK (3LAYER) WITH TYPE A GEO BAGS E/W IN BANK TRIMMING , AREA =43.12 SQM TOE KEY =0.9M THICK X3.0M WIDE(TYPE A GEO BAG IN CAGE) L.W.L = 51.37 M APRON 0.9 M THICK(6LAYER) x29M WIDTH(TYPE A GEO-BAG) 300 GSM GEO SHEET FILTER OVER 2H:1V SLOPE Datum = 41.00 H.F.L 58.53 51.37 L.W.L 92.99 56.59 51.30 47.71 44.17 Existing RL 2.00 0.00 1.00 4.00 Distance in M

Figure 2-2: Representative TCS of AE works

Scale 1:300. Chainage 81000 m

Source: WRD

Figure 2-3: Photographs of Project Area



Start of subproject interventions stretch n Laharighat area (Mikirgaon - Kathani - Tengaguri area)





Exisitng Embankments in Mikirgaon - Kathani - Tengaguri area





Sandbar in Kupatimari - Balidunga – Baralimari area





Erosion of exisiting AE works in Balidunga – Baralimari area





Erosion of bank line in Balidunga - Baralimari area



Ongoing AE works by WRD at the end section of Gagolmari – Garubandha area



End point section of Gagolmari - Garubandha area

Source: ADB TA Consultant

#### b. Non-Structural Measures

36. Nature-based solutions: Nature-based solutions (NbS) e.g., bioengineering techniques such as the planting of reeds will be pilot tested to be applied to embankment slopes to reduce maintenance requirements from the risk of rain cuts and to provide local stakeholders with income generating activities opportunities. Assam Agroforestry Development Board or AADB, has been created in June 2022 by the government of Assam as an unlisted public company classified as state government company under the Forest Department. It is mandated to increase the people's livelihood options through various agroforestry models and to support nature conservation. AADB will establish a PIU which will be responsible for implementing the nature-based solutions. AADB will develop, implement, improve, guide, and supervise pilot nature-based solutions including relevant research and dissemination of research results. The pilots will provide employment opportunities for riverine rural poor and as the pilots can be upscaled to broader implementation, more employment opportunities will be created in the next phases. The purposes of the AADB pilots are to prevent erosion of the slopes of embankments, to plan and promote wetland revival and biodiversity, and to promote siltation on possibly reclaimed land. Presently for the pilot project, AADB shall focus on providing NbS for embankments and riverbanks and wetland conservation. The exact locations of these pilot areas shall be identified based on surveys and studies, later on. FREMAA shall assist AADB for procurement of all goods and services.

- 37. For the NbS for embankments and riverbanks, the slopes shall be stabilized by using vetiver, khas and other deep-rooted grasses in different type of embankments. For this particular aspect AADB has tied up with Indian Institute of Technology (IIT) Indian School of Mines (ISM), Dhanbad (nominated Centre of Excellence by Govt. of India) shall provide the technical knowledge. AADB shall also plan and execute business models for sustainable harvesting of these grasses through local communities as part of livelihood improvements for people vulnerable to flooding & riverbank erosion. The grass species shall be supplied by 5 existing/rehabilitated forest nurseries (1 in each of the 5 districts covering the 4 subprojects) and managed by AADB. Locals (to be selected by AADB with criteria including such as DAGs, women, most severely affected by erosion and flooding, etc.) shall be employed through existing Forest Committees (legal entities) at local level) following the Joint Forest Management model for planting and maintaining the grasses.
- 38. AADB also plans to undertake wetland conservation (for watershed conservation and livelihood support). Identification of suitable vegetation for selected wetland conservation shall be done by AADB wherein multiple-use of wetlands shall be promoted, invasive species like water hyacinth (*Pontederia crassipes*) etc. shall be removed and the dried-up water hyacinth plant be used for preparation of papers etc. AADB shall provide the technological support including trainings to the local communities for preparation of paper besides help in planning and execute business models for the same. These rejuvenated wetlands shall be helpful in for flood water storage within dedicated land-use zones.

Vetiver Hedges

U/S HFL

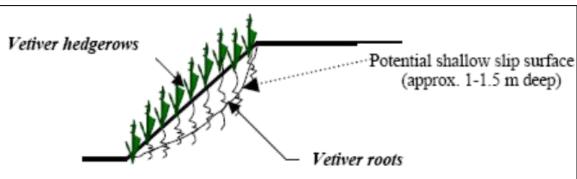
Slope 1:2

Slope 1:2

Launcing agran (created)

Typical cross section of the approach with Vetiver plantation work for slope protection with wire created boulder for appron

Figure 2-4: TCS of with Vetiver plantation for protection slope



Source: AADB

39. **Strengthening of Knowledge-based FRERM:** The project will strengthen the state's institutional capacity to deliver Flood and Riverbank Erosion Risk Management or FRERM, thereby promoting disaster resilience of the state and affected communities. This will: (i) strengthen flood forecasting and early warning systems in close collaboration with others; (ii) undertake flood mapping to identify people and infrastructure at risk of flooding and facilitate better land use planning and management on risk-sensitive land; (iii) improve erosion prediction and embankment breach

models to prioritize maintenance; (iv) enhance asset management systems and conduct life-cycle reliability analyses to improve budget and maintenance decisions; (v) gather data through topographic and bathymetric surveys, flow and sediment measurements, and asset condition surveys; and (vii) strengthen existing guidelines for flood and riverbank protection design to address climate impacts and resilience, update river stabilization principles, and document the effectiveness of nature-based solutions.

40. Improving vulnerable people's livelihoods and resilience: The project will improve the livelihoods and disaster resilience of poor and destitute people living on the flood embankments and charlands within the project areas and who are vulnerable and affected by floods and riverbank erosion. The intervention will specifically target women. Interventions will: (i) establish modern weaving centers, provide sewing machines, and train female headed households and female selfhelp groups to spin, weave, and market silk; (ii) increase vegetable production by providing climate resilient seeds, promoting improved agricultural practices, and extending marketing support; (iii) provide vocational training for unemployed youth; (iv) raise awareness on flood and riverbank erosion; and (v) strengthen disaster preparedness and emergency response (through provision of equipment at district/regional level). Support for subsistence and small farmers will include: (i) assistance creating agriculture and fisheries businesses; (ii) identifying alternative income opportunities associated with the nature-based solutions and (iii) improving roadside markets. Further, the graduation approach will be piloted to complement the various state-led initiatives that strengthen beneficiaries' wellbeing by providing livelihood assistance through agriculture, livestock. fisheries, industries, and vocational training activities. 10 Beneficiaries will be producer collectives registered as Farmer Producer Companies (FPC) in the vicinity of the Brahmaputra River.

### E. Construction Material for Bank Protection

- 41. Flood management and river training works in form of embankment, bank revetment, spurs, reinforced cement concrete (RCC) porcupines, sluices etc. are provided to manage/control the floods, improve drainage system and to check the bank erosion. Construction of these works makes use of different kind of materials depending on the nature of problem and the structure provided. Different construction materials have their own uniqueness and are used according to the site conditions, availability, transportability, cost effectiveness, low maintenance cost etc.
- 42. Materials like boulders, timber are in use since ages, but due to their increased usage in other sectors leading to reduced supply and environment un- friendliness, their use now-a-days is decreasing. High wear and tear of timber structures in underwater and near water situation make it less suitable for its use in AE measures.
- 43. Now–a-day's use of new innovative materials like geo- textile in the form of geo-textile bags, Geo-textile tubes, sand filled geo-mattress, Neo-web, submerged wanes, RCC porcupines is being increased in construction of revetments, spurs, groynes, embankments etc. These materials are used due to their unique characteristics like durability, resistance to chemical waste, environment friendly nature, easiness in installation etc. Different construction materials being used for structural measures of flood management under this project are described below:
- 44. **Geo-bags:** Use of inert or natural material is proposed. Geo-textile bags filled with sand shall be the preferred option. The sand should be coarse sand and free from organic material. Loamy and clayey type soil should be avoided. It is very stable material and used worldwide. The engineered bags life is much beyond 30 years, the economic life of the Project. Use of geotextile is considered beneficial even from aquatic fauna aspect.

The graduation approach combines cash transfers with an asset transfer, financial inclusion, tailored skills training, livelihood development, social inclusion, and life-skills coaching and psychosocial support. Cash transfers will be made to FPCs, not individuals.

45. Geo-textile bags are made of woven or nonwoven geo- textile fabrics which are specially designed for good soil tightness and high seam efficiency. Geo-textile bags range in volume from  $0.05~\text{m}^3$  to around  $5~\text{m}^3$ , and are pillow shaped, box shaped or mattress shaped depending on the required application. Geo-textile bags have also been used as revetment, breakwaters, etc. to build structural erosion protection measures. It is proposed to use the Geo-bag size  $1.03\text{m} \times 0.70\text{m}$  (Geo-bag type A) with toe key size  $3.00\text{m} \times 0.90\text{m}$ . Sample photographs of a geo-textile bag used for AE works are shown in the Figure 2-5.

Figure 2-5: Use of Geo textile bags for Existing AE works<sup>11</sup>



Source: ADB TA Consultant

<sup>&</sup>lt;sup>11</sup> Existing works by WRD in Dibrugarh, Goalpara subproject areas and in Gagolmari – Garubandha area of Morigaon Subproject area.

- 46. **Reinforced cement concrete porcupine:** RCC is mainly used for construction of the PSC porcupine screens due to ease of construction, cast in-situ nature, longer durability and low cost. The use of RCC is replacing the timber in construction of porcupine screens.
- 47. River training is an art to protect the bank from erosion, changing the course, flood, and sediment control and navigation etc. Protection to the river banks is normally achieved by construction of stone revetments, impermeable spurs etc. The cost of these traditional methods is very high, due to which the bank protection is generally restricted to the important areas such as urban areas, important roads, railway lines, agricultural lands, etc. Construction of permeable structure is cheap and simple alternative method which can help not only to protect the bank, but also to induce siltation along the bank and help to divert the river channel away.
- 48. Only a dampening action on the velocity of flow is achieved by a permeable structure, distinguished from the deflecting or repelling action of an impermeable structure. It is a well-known fact that the sediment transport capacity of a flow is highly sensitive to the flow velocity. Therefore, the dampening of velocity could result in deposition of courser particles in the downstream of the structure. So, the permeable structures can be called as sedimenting structure.
- 49. It is a structure made up of small units placed in suitable arrangements. These units are called as elements. Permeable structures are usually cheaper than the impermeable ones. The basic principle behind the permeable structure is to reduce the velocity by providing partial obstruction to the flow and thereby induce deposition of the sediment. The elements used in the PSC porcupine screens/spurs are as under:
  - a. **Members:** The porcupines are made of RCC members/elements. These members are casted in-situ at the site or location near the site. Generally, six members are used to construct one porcupine. The size of one member is kept as 3mx0.1mx0.1m or 2mx0.1mx0.1m. These members are joined with the help of Nails.
  - b. **Nails:** Standard commercially available nails of length 100 mm to 150 mm are used to join the porcupine members. Double nailing at critical joints may be provided.
  - c. **Galvanized iron (GI) Wire**: 4 to 5 strands of 4 mm GI wire should be used for interconnecting the porcupines and may be anchored with the ground. Alternatively, 12 mm 3-4 strands wire ropes should be used for the interconnecting the porcupines.
- 50. It is proposed that 7 screens of PSC porcupines in 3 layers covering 1.000 km will be launched for providing the riverbank protection. Sample photographs of Porcupine screens used in the project area is shown in the Figure 2-6.

26.04.2023 14.45

Figure 2-6: Presence of old Porcupine screens in Project Area<sup>12</sup>

**Source:** ADB TA Consultant

Figure 2-7: Typical Cross section & Plan of Porcupine Screens

Source: WRD

Plan of Porcupine Works

 $<sup>^{12}\,\</sup>text{Existing works by WRD in Mikirgaon - Kathani - Tengaguri\,area, Down \,strean of \,Panchali\,Spur\,to\,Baralimari\,\&\,GagoImari\,Anderson \,GagoImari\,Anderson \,GagoIm$ 

<sup>-</sup> Garubandha areas in Morigaon Subproject area.

- 51. Adaptation and Emergency works: Flood adaptation includes a set of actions to strengthen existing ecological or socioeconomic systems against the likely adverse effects. In order to ensure sustainability, revetments constructed under AIFRERMIP will be strengthened through adaptation works that include placement of additional geo-bags on the lowest slopes of the riverbank where the riverbed is substantially lower than anticipated in the original design.
- 52. The purpose is to increase the technical sustainability of riverbank protection works through the provision of adaptation works which will support riverbank protection to accommodate deeper scour depths following riverbed erosion, and emergency works (i.e., stockpiling of geo-bags and small contracts to fill and place these geo-bags during emergency events). Under this subproject adaptation/emergency contingency works for 0.25 km are proposed.
- 53. Other construction requirements: The proposed project work aims at protecting the community from land erosion of Brahmaputra River by way of executing anti-erosion and flood protection works. The sites for bank revetment work align along with the river bank and the selected reaches are actively erosion prone. It is necessarily to execute the apron work in the dry season. As such, a period of 6 years including the O&M period has been considered for the implementation which includes 2 years for construction & six months for pre-construction period.
- 54. The proposed construction activity under this project is simple involving anti-erosion works and flood protection works by way of construction of bank revetment and apron using geo-bags of different sizes. The geo-bags are required to be filled by sand which will be quarried by the contractor. Quarrying permits must be acquired by the contractors prior to start mining sands to fill the geo-bags. For both anti-erosion works and flood protection works soil compaction and slope stabilization will involve earth work. Substantial quantity of the earth will be required for construction of 1:2 to 1:3 which is designed for 100-year flood return period. It is proposed that the demand for earth will be fulfilled by excavating borrow pits in the vicinity of the river embankment.
- 55. Since all the work sites are located along the Brahmaputra River the construction material and equipment will be transported both through the road and river. The Contractor will employ barges for placing geo-bags under the water. The contractor is expected to transport the material by road up to a certain point from where the material will be transported by river.

### F. Project Benefits

- 56. After implementation of the project, large area will be protected and will give benefit to the people for cultivation etc. Many school buildings, Government institutions, rural hospitals, public utility buildings, industrial setups will be safe from the grip of erosion of Brahmaputra River. Hence, it will be great help for maintaining socio-economic development of the people for a vast area. Furthermore, the most important communication to the local people will also be in future after implementation of the project.
- 57. The proposed project will protect a vast area comprising of thickly populated settlements of Pambori, Kathani, Bagalipara, Mohmari Pathar, Tengaguri Kachari Gaon, Borhollow kanda, 2 No Borkur, Balidunga, Kupatimari, Bhuragaon Rev.Town, Dighaliati, Baramari Pam, Baramari Gaon, Pabakhati, Garubandha etc. Approximately 40,178 Ha of valuable land as well as 2,00,000 numbers of population will be benefited from the project, as per estimates of WRD. Besides, a number of government and private buildings, educational institutions, public utilities, vast agricultural land etc. in the vulnerable section are also to be benefited from the implementation of this project.

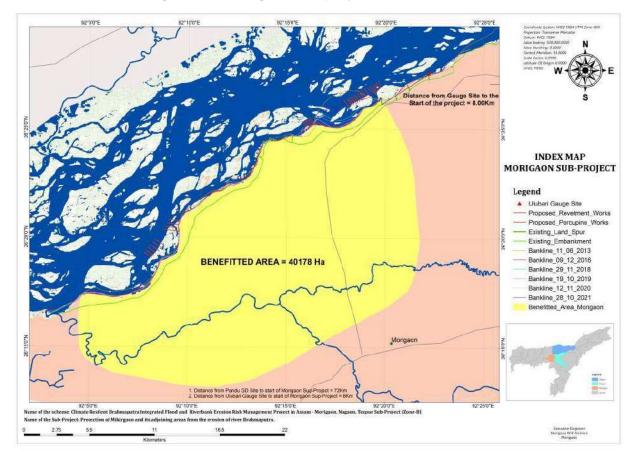


Figure 2-8: Morigaon Subproject - Benefited area

Source: WRD

# G. Implementation Schedule and Project Cost

58. The project is planned to be implemented over a period of six years (up to March 2030) including operation and maintance (O&M). This implementation period includes 2 years as construction period & six months of pre-construction period. The total estimated cost of the subproject for structural works is estimated as INR 2,500.81 million (USD 30.28 million).

#### III. ANALYSIS OF ALTERNATIVES

#### A. Introduction

59. The analysis of alternative is an effective tool to examine the number of options (locational & technological) and establishing most environmentally favorable alternative which cause minimum environmental loss to the natural and social environment. However, since the subproject is site specific, i.e., aims to sustain the functions of the existing flood embankment systems protecting a large number of people and landmass from frequent devastating flooding and riverbank erosion of the Brahmaputra River, the scope for assessing alternatives to the project is limited. Under Morigaon Subproject there are four project components: (i) construction of riverbank revetment works and apron works with geo-bags at 5 locations for a total of 15.65 km, (ii) upgrading embankment works for 1.15 km (iii) adaption works/emergency contingency for 0.25 km and (iv) 7 porcupine screens over 3 layers of pre-stressed concrete covering 1 km.

### B. Without Project Option

- 60. **Physical Environment**. In the 'without project' scenario, loss of precious land will continue due to river bank erosion. Average erosion 17 m/year. Siltation of land due to flood will result to reduced productivity or loss of single crop. No effect on ambient air and noise quality is anticipated. The sedimentation level in wetlands and river bank may continue to increase due to erosion or flood.
- 61. **Biological Environment.** In the 'without project' scenario, the present species composition of the vegetation, fisheries and wildlife is expected to remain unchanged. In normal conditions (no flood scenario), no change is anticipated in fish productivity of wetlands, pond fisheries, or productivity of agricultural land. However, loss of vegetation or loss of agricultural productivity, loss of pond fisheries productivity would be high during floods.
- 62. **Socio-economic Environment.** Without the project, large number of populations will remain vulnerable to flood effect. Even the current rate of erosion to the tune of about 90.1 ha every year is a big loss of agricultural land and settlement areas. Flood also causes many linked socio-economic and health problems.

### C. With Project Option

- 63. **Physical Environment.** In the 'with project' scenario, no change is expected in air, soil and water conditions. The air pollution and noise levels are likely to increase during construction phase, but will be confined within the close vicinity of construction sites and will be temporary in nature. The bank protection measures will prevent erosion loss of the productive land and prevent increase of sedimentation load to river.
- 64. **Biological Environment.** In the 'with project' scenario, there is likelihood of improved fish productivity from wetland and pond fisheries. No significant impact is expected in terms of increase in sedimentation level or fish productivity during construction stage. With the implementation of mitigation measures the overall impact of the project is likely to be nil or positive on the biological environment except in terms of loss of trees which will be minimized and regenerate over a period of time due to proposed tree plantation program as compensatory plantation. The project entails cutting of trees in in the subproject area due to anti-erosion works & other project activities. The number of trees to be felled is yet to be determined as of the time of preparation of the IEE. The number will be finalized at the pre-construction stage and disclose the actual number of trees in monitoring report.

- 65. Needless to say, trees play an important role in the environment as oxygen purification, checking soil erosion, habitat of numerous different faunas etc. The bamboo and Simul trees are found in maximum quantity in all the subproject areas. The maturity period of bamboo is about 3 years and Simul is about 10 years, which means most of the trees are fast growing. The economic benefit has been worked out based on direct sale value of a matured tree. The average value of a Simul tree is INR 2,500/tree and that of bamboo is INR 4,000/bunch.
- 66. **Mitigation Cost:** With regards to mitigation measures, it is planned to plant ten times the tree cut. Since the number of trees to be impacted is yet to be finalized, the total trees to be planted shall be updated at the preconstruction period and the IEE shall be subsequently updated. Trees shall be maintained for 5 years and the cost of maintenance shall be part of the mitigation cost.
- 67. **Socio-economic Environment.** The 'with project' scenario is also likely to bring stability to the economy of the area. About 75% of Assam's farm families live in the Brahmaputra valley, where 90% of the net cropped area is at risk of flooding. Flooding causes agriculture losses and deposits sand on fertile fields. Reduced productivity disproportionately affects small farmers, especially female headed farms. Outmigration of men causes women additional burdens in household responsibilities, farm production, and financial obligations. Women have limited access to flood warnings, and little representation on decision-making bodies that would better help with flood response. With the implementation of the project, conservation of large area from erosion shall be done, which means increased agricultural produce. AADB shall also be running pilot nature-based solutions to prevent erosion of the slopes of embankments, to plan and promote wetland revival and biodiversity, and to promote siltation on possibly reclaimed land. It is expected that these pilots will provide employment opportunities for riverine rural poor and as the pilots can be upscaled to broader implementation, more employment opportunities will be created in the next phases.
- 68. Farmers thus will be able to plant three crops, instead of two crops in a year. Wetlands and pond fisheries productivity will improve due to reduce siltation load and improved fishery practices. The project will also provide better commuting opportunities to fishermen and people of the area through the paved road on the embankment, which means reduced commuting time to reach the markets. The flood protected environment may also promote agro-based industries in the area. The post-project scenario will enhance overall economy of the area. A major output of the project is to improve the livelihood of the vulnerable people and resilience. Various interventions including training and supports are proposed which shall improve the socio-economic environment of the project area. The major crops grown are rice, maize, vegetables, mustard, tea and other Rabi & Kharif crops, with rice crop accounting for 66%. The crop farmers will considerably benefit post project implementation and these benefits can further improve with improved cropping pattern and use of climate resilient and high yielding variety (HYV) seeds. With availability of land, even non-polluting industries as agro-based and cottage industries by female self-help groups shall also be promoted in the area.

### D. 'Repeated Embankment Retirement' Option

- 69. **Physical Environment.** This option involves the retirement of flood embankments in response to the riverbank erosion process, with the acquisition of land and compensation to the affected people. In this scenario, loss of land will continue due to riverbank erosion. There is also a possibility of frequent flood inundation in the subproject area, unless the retired embankment can be constructed before the existing embankment is breached due to the river bank erosion.
- 70. **Biological Environment.** In this option, the eroded land will turn into a river channel turning into an aquatic environment. The environment of floodplain and wetlands during the monsoon season will depend on the timing of constructing the retired embankment against the breach of existing embankment due to erosion. For other seasons, no change is anticipated in fish productivity of wetlands, or productivity of agricultural land in the flood plain.

- 71. **Socio-economic Environment.** Since this option involves continuous river erosion, there will also be displacement of people associated with eroded land lost due to river erosion, of which agriculture productivity will be lost. The similar economic benefits may be delivered in case of timely construction of retired embankment prior to the breach of existing embankment due to river erosion. However, there is a risk of failure given the lengthy procedures for land acquisition and opposition from the concerned population in the subproject areas (when compared with the 'with-project' option), in which case there will be repeated flood damages, affecting the confidence of local population on the reliability and effectiveness of FRERM systems leading to much less positive socio-economic impacts as compared with the 'with-project' option.
- 72. **Conclusion.** "Without" subprojects would yield the project area to be continuously underthe threat of floods and affects of soil erosion that puts the socio-economic conditions and life of the general public at an increasing risk and could potentially worsen the living environment. This 'no project' scenario would impede further social and economic development of the project area and the defer commitments to improve the proportion of the population with better life.
- 73. The Repeated Embankment Retirement option involves loss of land due to erosion and needs substantial provisions for land acquistion. In this scenario, the threat of floods also continues to remains there. As such this "Repeated Embankment Retirement option" is also not feasible.
- 74. Given the large-scale benefits to the population and environment, 'With Project' alternative is thus considered appropriate.

## IV. POLICY, LEGAL, AND ADMINISTRATIVE FRAMEWORK

## A. ADB's Environmental Safeguard Policy and Requirement

- 75. ADB SPS requires that during the design, construction and operation of the project necessary compliance to all applicable laws and international conventions/treaties along with pollution prevention and control technologies and practices consistent with international good practice, are ensured.
- 76. Screening and Categorization with that of ADB SPS 2009. ADB uses a classification system to reflect the significance of a project's potential environmental impacts. A project's category is determined by the category of its most environmentally sensitive component, including direct, indirect, cumulative, and induced impacts in the project's area of influence. Each proposed project is scrutinized as to its type, location, scale, and sensitivity and the magnitude of its potential environmental impacts. Projects are assigned to one of the following four categories:
  - (i) **Category A.** A proposed project is classified as category A if it is likely to have significant adverse environmental impacts that are irreversible, diverse, or unprecedented. These impacts may affect an area larger than the sites or facilities subject to physical works. An environmental impact assessment (EIA) is required.
  - (ii) **Category B.** A proposed project is classified as category B if its potential adverse environmental impacts are less adverse than those of category A projects. These impacts are site-specific, few if any of them are irreversible, and in most cases mitigation measures can be designed more readily than for Category A projects. An initial environmental examination (IEE) is required.
  - (iii) **Category C.** A proposed project is classified as category C if it is likely to have minimal or no adverse environmental impacts. No environmental assessment is required although environmental implications need to be reviewed.
  - (iv) **Category FI**. A proposed project is classified as category FI if it involves investment of ADB funds to or through a FI.
- 77. The environmental impacts of Morigaon Subproject have been identified and assessed as part of the planning and design process. An environmental assessment using ADB's Rapid Environmental Assessment Checklists (Appendix 3) were conducted, and results of the assessments shows that the subproject is unlikely to cause significant adverse impacts. Thus, this IEE has been prepared in accordance with ADB SPS's requirements for environment Category B projects.
- 78. **Environmental Management Plan.** An EMP which addresses the potential impacts and risks identified by the environmental assessment shall be prepared. The level of detail and complexity of the EMP and the priority of the identified measures and actions will be commensurate with the Project's impact and risks. The EMP shall include the proposed mitigation measures, environmental monitoring and reporting requirements, emergency response procedures, related institutional or organizational arrangements, capacity development and training measures, implementation schedule, cost estimates, and performance indicators.
- 79. **Public Disclosure**. The IEE will be put in an accessible place (e.g., local government offices, libraries, community centers, etc.), and a summary translated into local language for the project affected people and other stakeholders. The following safeguard documents will be put up in ADB's website so that the affected people, other stakeholders, and the public can provide meaningful inputs into the project design and implementation:

- (i) Final or updated IEE upon receipt; and
- (ii) Environmental monitoring reports submitted by the Project Management Unit (PMU) during project implementation upon receipt
- (i) **Consultation and Participation**. ADB SPS requires FREMAA, WRDA and AADB to conduct meaningful consultation<sup>13</sup> with affected people and other concerned stakeholders, including civil society, and facilitate their informed participation. The consultation process and its results are to be documented and reflected in the environmental assessment report.
- 80. **Grievance Redress Mechanism**. ADB SPS requires FREMAA to establish a mechanism to receive and facilitate resolution of affected people's concerns, complaints, and grievances about the subproject's performance. The grievance mechanism shall be scaled to the risks and adverse impacts of the subproject.
- 81. **Monitoring and Reporting**. FREMAA shall monitor measure and document the implementation progress of the EMP. If necessary, the borrower shall identify the necessary corrective actions, and reflect them in a corrective action plan. Borrower shall prepare and submit to ADB annual environmental monitoring reports that describe progress with implementation of the EMP and compliance issues and corrective actions, if any. For subprojects likely to have significant adverse environmental impacts during operation, reporting will continue at the minimum on an annual basis until ADB issues a project completion report.
- 82. **Unanticipated Environmental Impacts**. Where unanticipated environmental impacts become apparent during subproject implementation, ADB SPS requires the FREMAA to update the environmental assessment and EMP or prepare a new environmental assessment and EMP to assess the potential impacts, evaluate the alternatives, and outline mitigation measures and resources to address those impacts.
- 83. **Occupational Health and Safety.** ADB SPS requires the FREMAA, WRD and AADB to ensure that workers<sup>14</sup> are provided with a safe and healthy working environment, taking into account risks inherent to the sector and specific classes of hazards in the subproject work areas, including physical, chemical, biological, and radiological hazards. All constructions shall take steps to prevent accidents, injury, and disease arising from, associated with, or occurring during the course of work, including: (i) identifying and minimizing, so far as reasonably practicable, the causes of potential hazards to workers; (ii) providing preventive and protective measures, including modification, substitution, or elimination of hazardous conditions or substances; (iii) providing appropriate equipment to minimize risks and requiring and enforcing its use; (iv) training workers and providing them with appropriate incentives to use and comply with health and safety procedures and protective equipment; (v) documenting and reporting occupational accidents, diseases, and incidents; and (vi) having emergency prevention, preparedness, and response arrangements in place.
- 84. **Community Health and Safety**. ADB SPS requires identification and assessment of risks to, and potential impacts on, the safety of affected communities during the design, construction, operation, and decommissioning of the subproject, and shall establish preventive measures and plans to address them in a manner commensurate with the identified risks and impacts. The project

\_

<sup>&</sup>lt;sup>13</sup> Per ADB SPS, 2009, meaningful consultation means a process that (i) begins early in the project preparation stage and is carried out on an ongoing basis throughout the project cycle; (ii) provides timely disclosure of relevant and adequate information that is understandable and readily accessible to affected people; (iii) is undertaken in an atmosphere free of intimidation or coercion; (iv) is gender inclusive and responsive, and tailored to the needs of disadvantaged and vulnerable groups; and (v) enables the incorporation of all relevant views of affected people and other stakeholders into decision making, such as project design, mitigation measures, the sharing of development benefits and opportunities, and implementation issues.

<sup>&</sup>lt;sup>14</sup> Including non-employee workers engaged by the borrower/client through contractors or other intermediaries to work on project sites or perform work directly related to the project's core functions.

management unit (PMU) and project implementation units (PIUs) shall ensure to apply preventive and protective measures for both occupational and community health and safety consistent with international good practice, as reflected in internationally recognized standards such as the World Bank Group's Environmental, Health and Safety Guidelines. PMU shall also adhere to necessary protocols in response to infectious diseases such as the corona virus disease (COVID-19) consistent with the guidelines of relevant government healthcare agencies and the World Health Organization.

- 85. PMU shall ensure to apply preventive and protective measures consistent with international good practice, as reflected in internationally recognized standards such as the World Bank Group's Environmental, Health and Safety Guidelines.
- 86. **Physical Cultural Resources**. PMU and PIUs are responsible for siting and designing the subproject to avoid significant damage to physical cultural resources. ADB SPS requires that such resources likely to be affected by the subproject are identified, and qualified and experienced experts assess the subproject's potential impacts on these resources using field- based surveys as an integral part of the environmental assessment process. When the proposed location of a subproject component is in areas where physical cultural resources are expected to be found as determined during the environmental assessment process, chance finds procedures shall be included in the EMP.
- 87. **Pollution Prevention and Control Technologies**. During the design, construction, and operation of the project, PMU, shall apply pollution prevention and control technologies and practices consistent with international good practice, as reflected in internationally recognized standards such as the World Bank Group's Environmental, Health and Safety Guidelines<sup>15</sup>. These standards contain performance levels and measures that are normally acceptable and applicable to the project infrastructures. When the government's regulations differ from these levels and measures, the project shall achieve whichever is more stringent. If less stringent levels or measures are appropriate in view of specific project circumstances, PMU, will provide full and detailed justification for any proposed alternatives that are consistent with the requirements presented in ADB SPS.
- 88. **Bidding and Contract Documents**. This IEE report, which contains the EMP, shall be included in bidding and contract documents and verified by PMU. The PMU shall also ensure that bidding and contract documents include specific provisions requiring contractors to (i) comply with all other conditions required by ADB, and including (i) proposed sites/locations for construction work camps, storage areas, hauling roads, lay down areas, disposal areas for solid and hazardous wastes; (ii) specific mitigation measures following the approved EMP; (iii) monitoring program as per EMP; and (iv) budget for EMP implementation, among others as may be required. A copy of the EMP will be kept on site during the construction period at all times. Non-compliance with, or any deviation from, the conditions set out in the EMP constitutes a failure in compliance and shall require corrective actions.
- 89. Conditions for Award of Contract and Commencement of Work. PMU shall not award any works contract under the subproject until (i) relevant provisions from the EMP are incorporated into the works contract; (ii) PMU has obtained ADB's clearance of final IEE report; and (iii) other necessary permits from relevant government agencies have been obtained.

<sup>&</sup>lt;sup>15</sup> World Bank Group. 2007. Environmental, Health, and Safety General Guidelines. Washington, D.C.; <a href="https://www.ifc.org-ehs-guidelines">https://www.ifc.org-ehs-guidelines</a>

## B. Regulatory Requirements of the Government of India and Assam State

- 90. The implementation of the subprojects will be governed by Government of India and State Government of Assam and other applicable environmental acts, rules, regulations, and standards. These regulations impose restrictions on the activities to minimize or mitigate likely impacts on the environment. It is the responsibility of the project executing and implementing agencies to ensure subprojects are consistent with the legal framework, whether applicable international, national, state or municipal or local. Key standards include those related to drinking water quality, air quality, effluent discharge, and protected areas. Compliance is required in all stages of the subprojects including design, construction, and operation and maintenance.
- 91. **Environmental assessment**. The Government of India EIA Notification of 2006 (replacing the EIA Notification of 1994) sets out the requirement for Environmental Assessment in India. This states that environmental clearance (EC) is required for specified activities/projects, and this must be obtained before any construction work or land preparation (except land acquisition) may commence. Projects are categorized as A or B depending on the scale of the project and the nature of its impacts.
- 92. None of the components of this subproject falls under the ambit of the EIA Notification 2006, and therefore EIA Study or EC is not required for the subproject. However, mining of sand/river silt for use in filling geo-bags and aggregates for use in cement concrete structures are under the ambit of EIA notification and shall require prior EC from State Environmental Impact Assessment Authorities (SEIAA)
- 93. The Government of India has framed various laws and regulation for protection and conservation of natural environment. These legislations with applicability to this project are summarized below in Table 4-1.
- 94. The national and international environmental standards and guidelines for all relevant parameters are provided in Appendix 4.
- 95. The project does not require forest land diversion and the project is not falling within any protected areas (National Parks, Tiger Reserve and Wildlife Sanctuaries). Pobitora Wildlife Sanctuary (WLS) is around 3.22 km from the subproject and within 5-10 km of Orang NP as per IBAT. The Ecological Sensitive Zone (ESZ) of Pobitora WLS & Orang National Park (NP) are yet to be notified and thus a 10km radius from the boundary of the PAs shall be taken as ESZ. On 14<sup>th</sup> July 2023, FREEMA obtained no objection letter from the Office of the Principal Chief Conservator of Forest (Wildlife) and Chief Wildlife Warden, Assam for construction activities within the ESZ of Pobitora WLS and Orang NP. As part of condition, the project will ensure that (i) no porcupines will be installed and no adverse impact shall be caused to Ganges River Dolphin (*Platanista gangetica*) and other riparian wildlife including their habitat during project implementation (see Appendix 17).

**Table 4-1: Key National Environmental Legislations** 

Name	Key Requirement	Applicability	Type of permit and stage of applicability	Administrative Authority	Responsibility
<b>Environmental Protection</b>	Legislations				
National Environment Policy (NEP), 2006	NEP is a comprehensive guiding document in India for all environmental conservation programs and legislations by Central, State and Local Government. The dominant theme of this policy is to promote betterment of livelihoods without compromising or degrading the environmental resources. The policy also advocates collaboration method of different stakeholders to harness potential resources and strengthen environmental management.	Applicable for all the projects which have environmental impacts associated with its development and operation	No permit required. Permits are required as per various laws and rules framed under the act.	MoEF&CC	-
The Environmental (Protection) Act, 1986 and The Environmental (Protection) Rules, 1987 & its amendments	All construction activities must comply with the legislation issued under this act and rules, the EIA process and implementation of the EMP will enable this. Construction activities must also comply with the environmental quality standards	<ul> <li>Umbrella act under which environmental rules, notifications, schedules and standards applicable to the proposed project are issued</li> <li>Ecological Sensitive Zones are notified under the act</li> </ul>	No specific permits but all environmental clearances, NOCs and permits are referred to the act.	MoEF&CC, Assam Forest Dept, CPCB and Pollution control Board, Assam (PCBA)	-

Name	Key Requirement	Applicability	Type of permit and stage of applicability	Administrative Authority	Responsibility
EIA Notification 14 <sup>th</sup> September 2006 and amendment till date	Requires prior environmental clearance (EC) for new, modernization and expansion projects listed in schedule 1 of EIA Notification, 2006	Considered Not Applicable (EIA Notification 2006 does not classify for embankment construction & anti- erosion activities) Applicable for mining of sand/river silt for use in filling geo-bags and aggregates for use in cement concrete structures	No prior EC required for embankment construction & anti-erosion activities     Prior EC required for mining of sand/river silt for use in filling geobags and aggregates for use in cement concrete structures	MoEF&CC/SEIAA	Contractor (obtaining for mining of sand/river silt) and FREMAA (monitoring)
Air (Prevention and Control of Pollution) Act, 1981, 1987 The Air (Prevention and Control of Pollution) Rules, 1982	Act to prevent and control Air pollution  Act to prevent and control Air pollution  Applicable.  The applicability is due to emission from operation of construction equipment like batching plants, diesel generator (DG) sets.		Consent to Establish (CTE) and Consent to Operate (CTO) to be obtained and maintained for setting up each facility, batching plant, DG set as prior to its establishment and operation from PCBA. Conditions to be complied	PCBA	Contractor (obtaining CTE and CTO) and FREMAA (monitoring)
Water Prevention and Control of Pollution) Act, 1974,1988 The Water (Prevention and Control of Pollution) Rules, 1975 The Water (Prevention and Control of Pollution) Cess Act, 1977 & amendment in 2003	Acts to prevent and control water pollution.	Applicable.  It is applicable for the project's having potential to generate of the project during any stage of the project du		PCBA	Contractor (obtaining CTE and CTO) and FREMAA (monitoring)

Name	Key Requirement	Applicability	Type of permit and stage of applicability	Administrative Authority	Responsibility
Noise Pollution (Regulation and Control Act) 2000 and 2010 as amended	Ambient Noise standards for different areas and zones	Applicable due to generation of noise during construction	No separate permits issued under this act. Permissions are covered for DG sets under CTE/CTO	PCBA	Contractor (obtaining CTE and CTO) and FREMAA (monitoring)
Hazardous & Other Wastes (Management and Transboundary Movement) Rules, 2016	Protection to public against improper handling storage and disposal of hazardous waste. The rules prescribe the management requirement of hazardous wastes from its generation to final disposal.	improper storage and of hazardous e rules the ent of s wastes eneration to Applicable. Project may generate hazardous wastes (like waste oil) during construction  Applicable. Project may generate hazardous wastes (like waste oil) during of hazardous waste		PCBA	Contractor (obtaining permits from PCBA) and FREMAA (monitoring)
Manufacture, Storage, and Import of Hazardous Chemicals (MSIHC) Rules, 1989	Usage and storage of hazardous material	Applicable only for storage of highly inflammable liquids and gases like high-speed diesel (HSD) or liquified petroleum gas (LPG). Compliance to the rules should be ensured	No specific permit is required, however Precautions defined under the material safety datasheets should be followed for use of hazardous substances listed under the schedules attached to this notification if any proposed to be used. Safety requirements should have to be complied if storage quantity exceeds the regulated threshold limit	Chief Controller of Explosives	Contractor (compling with precautions and safety requirements) and FREMAA (monitoring)
Construction and Demolition Waste Management Rules,	To manage the construction and demolition waste	Applicable. Applies to all those wastes resulting from construction repair and	Approval required from local authorities, if waste generation	Local Authorities	Contractor (obtaining approvals) and

Name	Key Requirement	Applicability	Type of permit and stage of applicability	Administrative Authority	Responsibility
2016		demolition of any civil structure of individual or organization who generates construction and demolition waste such as building material, rubble, debris.  Segregation, management and disposal of wastes to be as per rules.	is >20 tons in a day or 300 tons per project in month		FREMAA (monitoring)
Plastic waste Management Rules, 2016	To manage the plastic waste generated	Applicable. Plastic waste is unlikely to be generated in small quantities. Wastes will be generated from packaging materials during construction. Wastes to be segregated and disposed as per Solid Waste Management Rules, 2016.	No authorization to be obtained. Waste management and minimization to be done. Fee to be paid to local bodies, if applicable	Local bodies	Contractor (obtaining) and FREMAA (monitoring)
The Batteries (Management and Handling) Rules, 2001	To regulate the disposal and recycling of lead acid batteries	Applicable Applicable for disposal of used lead acid battery if likely to be used in any equipment during construction stage.	No specific registration required. Compulsion to buy and sale through registered vendor only.	РСВА	Contractor (obtaining) and FREMAA (monitoring)
Forest Conservation and V	Vildlife Protection Legisla	tion			
Indian Forest Act, 1927 The Forest (Conservation) Act, 1980 and amendments The Forest (conservation) Rules, 1981 and amendments	Forest To protect forest by restricting conversion of forested areas into nonforested areas and deforestation To protect forest by restricting conversion of forested areas and deforestation To protect forest by restricting conversion of forested areas and deforestation To protect forest by restricting conversion of forested areas and deforestation		Forest Clearance/Permission for tree cutting	Assam Forest Department and MoEF&CC	Contractor (obtaining) and FREMAA (monitoring)

Name	Key Requirement	Applicability	Type of permit and stage of applicability	Administrative Authority	Responsibility
Wildlife Protection Act, 1972, 1993 Biological Diversity Act, 2002	To protect wildlife through notifying NP and WLS and notified ESZ or in its absence 10 km buffer areas around the Protected Areas (PAs)	<ul> <li>No diversion of NP and WLS area. Wildlife clearance is thus not applicable</li> <li>Presence of Pobitora WLS (3.22 km distance) &amp; Orang NP (within 5-10 km distance). ESZ of Pobitora WLS &amp; Orang NP are yet to be notified and thus a 10km radius from the boundary of the PAs shall be applicable as ESZ. NOC shall be required</li> </ul>	NOC for construction within notified ESZ/10 km in absence of notified ESZ	Chief Wildlife Warden, State Board of Wildlife and National Board of Wildlife	FREMAA
Safety and Other Related I	_egislations			T	
Chemical Accidents (Emergency Planning, Preparedness and Response) Rules, 1996	Requirement of preparation of on-site and off-site Disaster Management Plans for accident-prone areas.	Not Applicable. The project does not involve handling of any hazardous chemical during both construction and operation, phase which may lead to continuous, intermittent or repeated exposure to death, or injury.	No permits issued under this act	Central, State & District Crisis Group (headed by the Deputy Commissioner)	Not Applicable
Public Liability and Insurance Act 1991	Protection from liability arising due to accidents from handling of hazardous chemicals.	Not Applicable. The project does not involve storage of any chemicals (i.e. HSD) beyond the threshold limit during construction and	No permits issued under this act. Owner of project should take out insurance policies providing for contracts of insurance so as he is insured against liability to give relief, before handling any such hazardous material	Labor Commissioner and Deputy Commissioner (DC)	Not applicable

Name	Key Requirement	Applicability	Type of permit and stage of applicability	Administrative Authority	Responsibility
Explosive Act 1884 & Explosive Rules, 2008	Safe transportation, storage and use of explosive material	Not Applicable. No explosive (as described in act & rules) are proposed to be used in the construction and operation stage of the project.	Permission for storage and usage of explosive	Chief Controller of Explosives	Not applicable
The Petroleum Act, 1934 The Petroleum Rules 2002	Use and storage of Petroleum products	Applicable as storage of HSD/LPG or any other petroleum product may be required for the project purpose	License to store petroleum beyond prescribed quantity.	Chief Controller of Explosives/DC	Contractor (obtaining license) and FREMAA (monitoring)
Central Motor Vehicle Act 1988 and amendments Central Motor Vehicle Rules, 1989 and amendments	To minimize the road accidents, penalizing the guilty, provision of compensation to victim and family and check vehicular air and noise pollution.	Applicable, for all the contractor's vehicles at site during construction & operation phase	Driving licenses and pollution under control certificates are issued under this Act	Motor Vehicle Department (Licensing authority, registration authority & State Transport Authorities)	Contractor (obtaining licenses and certificates) and FREMAA (monitoring)
The Gas Cylinder Rules 2004	To regulate the storage of gas/possession of gas cylinder more than theexempted quantity	Applicable if contractor store more than the exempted quantity of gas cylinder.	License to store gas cylinder more than the regulated quantity	Chief Controller of explosives	Contractor (obtaining license) and FREMAA (monitoring)
Ancient Monuments Preservation Act 1904 Ancient Monuments and Archaeological Sites and Remains Act, 1958 and Ancient Monuments and Archaeological Sites and Remains (Amendment and Validation) Act, 2010. Heritage Conservation and Preservation Act, 2010	Areas within 100 meters (m) of the "protected monument/area" are designated as "prohibited area" and beyond that up to 200 m as "regulated area",, respectively.  No "construction" is permitted in the "prohibited area" and any construction activity in the "regulated area"	Applicable only if any intervention is planned within 100 m of archaeological protected sites falling along the ROW. No archaeological sites are within the 100m of the project components	No objection certificate	Archaeological Survey of India, Indian Heritage Society and Indian National Trust for Art and Culture Heritage (INTACH), Directorate of Archaeology, Assam	Not applicable

Name	Key Requirement	Key Requirement Applicability		Administrative Authority	Responsibility
Ancient Monuments and Archaeological Sites and Remains (Framing of Heritage Bye laws and Other Functions of Competent Authority) Rules, 2011 National Monument Authority Rules, 2011	requires prior permission of the Archaeological Survey of India (ASI).				
Guidelines for evaluation of proposals/requests for ground water abstraction for drinking and domestic purposes in Notified areas and Industry/Infrastructure project proposals in nonnotified areas, 2012	To regulate extraction of ground water for drinking and domestic purpose	Applicable if ground water is extracted for meeting drinking/ domestic water needs of contractor workers	No objection certificate	Central ground Water Authority/Board	Contractor (obtaining no objection certificate) and FREMAA (monitoring)

#### **Other Regulations**

- Workmen's Compensation Act 1923
- Contract Labour (Regulation and Abolition) Act, 1970
- Minimum Wages Act, 1948
- Payment of Wages Act, 1936
- Equal Remuneration Act, 1979
- Child Labour (Prohibition and Regulation) Act, 1986
- Inter-State Migrant Workmen's (regulation of Employment and Conditions of Services) Act, 1979
- The Building and Other Construction Workers (Regulation of Employment and Conditions of Service) Act, 1996 and the Cess Act of 1996
- The Factories Act, 1948
- Hazardous Wastes (Management and Handling) Rules, 1989 Chemical Accidents (Emergency Planning, Preparedness and Response) Rules, 1996

**Source:** ADB TA Consultant

**Table 4-2: International Conventions and Treaties** 

Law	Description	Requirement	Relevance to the project
Ramsar Convention, 1971	The Ramsar Convention is an intergovernmental treaty that provides the framework for national action and international cooperation for the conservation and wise use of wetlands and their resources. India is one of the signatories to the treaty. The Ramsar convention made it mandatory for the signatory countries to include wetland conservation in their national land use plans.	No Ramsar sites in project district. There is one Ramsar site (Deepor Beel) in Assam which is approx. 100 km from the project district. Not applicable.	No
Convention on International Trade in Endangered Species of Wild Fauna and Flora (CITES), 1973	India is a signatory of this convention which aims to control international commercial trade in endangered species	Reported presence of International Union for Conservation of Nature (IUCN) Red listed species like River Dolphins and other species in the subproject area.  Contractor to create awareness amongst workers to desist from illegal wildlife activities including poaching, hunting & fishing by workers	Yes
Montreal Protocol 1992	India is a signatory of this convention which aims to reduction in the consumption and production of ozone-depleting substances (ODS), while recognizing differences in a nation's responsibilities. Ozone depleting substances are divided in two groups Chlorofluorocarbons (CFCs) and Hydro chlorofluorocarbon carbons (HCFCs)	Not applicable in this project as no ODS are involved in construction works.	No
Basel Convention on Trans- boundary Movement of Hazardous Wastes, 1989	India is a signatory of this convention which aims to reduce trans- boundary movement and creation of hazardous wastes	Contractor to follow the provisions of Hazardous Waste Rules 2016 for storage, handling, transport and disposal of any hazardous waste emerged during construction works	Yes
Convention on Migratory Species of Wild Animals (CMS), 1979 (Bonn convention)	CMS, also known as Bonn convention, was adopted in 1979 and entered into force on 1 November 1983, which recognizes that states must be the protectors of migratory species that live within or pass through their national jurisdictions, and aims to conserve terrestrial, marine and avian migratory species throughout their ranges. Migratory species threatened with extinction are listed on Annexure 8 of the Convention. CMS Parties strive towards strictly protecting these species, conserving or restoring the places where	Reported presence of IUCN Red listed species like River Dolphins that migrate all along the Brahmaputra River and migratory avian species in the Central Asian Flyway in the subproject area.  Contractor to create awareness amongst workers to desist from illegal	Yes

Law	Description	Requirement	Relevance to the project
	they live, mitigating obstacles to migration and controlling other factors that might endanger them.	wildlife activities including poaching, hunting & fishing by workers	
Convention on Biological Diversity (Rio De Janeiro, 1992)	The UN Convention on Biological Diversity which India ratified in 2019 deals with biodiversity conservation and sustainable usage, habitat preservation, and protection of indigenous people's rights, and intellectual property.	No direct relevance to the project though seeks to avoid or minimize the loss of any flora and fauna.	Yes

Source: ADB TA Consultant

#### V. DESCRIPTION OF THE ENVIRONMENT

#### A. Introduction

96. This section presents a brief description of the existing environment around the subproject area, including its physical resources, ecological resources, socioeconomic development and social and cultural resources. Broad aspects of various environmental parameters such as physical, biological, and socio-cultural and economic development parameters that are likely to be affected by the proposed subproject have also been discussed. For completing the baseline description, emphasis was given to data collection on the physical environment, biological environment, and socio-economic environment of the study area. These data are considered to be of prime importance considering the nature and location of the proposed subproject focused in Morigaon District of Assam.

### B. Geographical location

97. Morigaon District lies between 26°313 and 26°53 north latitudes and 91°593 and 92°353 longitudes and is situated entirely on the south bank of the Brahmaputra River. The district covers an area of 1,551 sq. km comprising of 1525.5 sq.km rural and 25.5 sq.km urban areas. In terms of area, the district occupies the 23<sup>rd</sup> rank among the district of the state and is bounded by the mighty Brahmaputra on the North, Karbi Anglong district, Meghalaya state on the South, Nagaon District on the East and Kamrup (M) District on the West. <sup>16</sup>

## C. Project Area of Influence

98. For baseline establishment a project influence area (PAI, or study area) has been determined for the site; the subsequent sections provide an understanding of the PAI in relation to each environmental parameter and reasons for its selection.

- **Project Footprint/Direct Impact Area**: The project footprint is the area that may reasonably expected to be directly physically disturbed by activities or infrastructure during construction. This includes areas where project interventions are proposed.
- Project Area of Influence or PAI: The effects of physical activities or infrastructure during
  different phases on a particular environmental resource or sensitive receptor will have spatial
  and temporal dimensions. Some activities will impact resources or receptors in a larger radius
  than others, whilst some resources or receptors will be more sensitive to impacts. This has
  been considered in defining the PAI in relation to each environmental parameter. The PAI has
  been divided into core and buffer zones:
  - Core Zone: the core zone is defined as the radius extending from the project footprint area (direct impact area), which will be subject to the most impacts or the greatest magnitude of change during construction and operation period; and
  - Buffer Zone: the buffer zone is the remaining part of the PAI which may be subject to impacts but fewer in number or of lesser magnitude than the core zone.

<sup>&</sup>lt;sup>16</sup> District Census Handbook, Marigaon. Census of India 2011. Directorate Of Census Operations. Govt. of India. https://censusindia.gov.in/nada/index.php/catalog/234/download/586/DH 2011 1805 PART A DCHB MORIGAON.pdf

**Table 5-1: Project Area of Influence** 

Environment Parameter	Core	Buffer	Remarks
Biological	1 km	5 km (50km)	PAI of 5 km radius was considered for undertaking the biological data collection. Surveys provide an understanding of the project site, its immediate surroundings (core zone) and wider setting (buffer zone). For primary biological survey, both floral and faunal surveys were conducted through transects in the project footprint and within 1 km radius. For running an Integrated Biodiversity Tool (IBAT) report a 50km buffer was used to pick up on any wide-ranging species and nearest protected/key biodiversity areas. The IBAT report is appended in Appendix 6.
Physical	500m	5 km	PAI of 5 km radius was considered for undertaking physical environment data collection. For most parameters, 500m radius was considered as core zone for mapping of sensitive receptors during the field surveys and for undertaking baseline monitoring.  The spatial extents are representative of the extents of likely adverse impacts associated with the noise assessment, as dictated by initial model runs.
Socio- economic	500m	5 km	PAI of 5 km radius is considered for socio-economic context, with a core zone of 500m radius for mapping of individual sensitive receptors and consultations during field surveys.

IBAT = Integrated Biodiversity Assessment Tool, PAI = project area of influence

**Source**: ADB TA Consultant

# D. Physical Environmental Setting

# 1. Land Use & Agricultural Practices

99. The land characteristic of the district is mostly flat plain except a few forested hills with elevation between 100 to 610 meters. The district also includes a large number of riverine tracts and sandy river island in the Brahmaputra River. Agriculture is the main occupation of the people of the district. The area of the govt. waste land is very large but with the inflow of Immigrants a large area of the virgin soil has been upturned. A large area of waste land such as char area has been taken up for habitation and also for agriculture. As per Statistical Handbook, Assam, total cropped area in Morigaon District is 1,24,697 Ha.

100. The following table 5-2 indicates the pattern of land use under various classification of land in Morigaon District:

**Table 5-2: Land use Pattern in Morigaon District** 

Land Put to Different Uses	Area in Hectares
Total Geographical Area	155,100
Forest area	8,561
Land not available for cultivation	39,866
Land put to non-agriculture uses	36,732
Barren and un-cultural land	3,134
Other uncultivated land excluding fallow land	19,690
Permanent pastures and other grazing land	8,049
Land under misc., trees, groves etc. not included in net area	9,413

Land Put to Different Uses	Area in Hectares
Cultivable waste land	2,228
Fallow other than current fallow	684
Current fallow	1,826
Net area sown	75,428
Area sown more than once	49,269

Source: Statistical Handbook 2022. Directorate of Economics and Statistics, Government of Assam

101. Lea Associates South Asia Pvt. Ltd. (LASA) has been appointed by FREEMA for data collection for environmental assessment and their scope included (a) environmental quality monitoring for air, water, noise, soil, (b) wildlife and habitat survey, (c) physical and socio-economic data including GIS mapping for land use, (d) environmental risks identification and analysis & (e) public consultations. They have done the LULC study in April 2023 by utilizing recent (January, February, April 2023) satellite images, the project area's present land use pattern is examined at two different scales while taking the nature and potential impact of the project aspects into consideration. On a larger scale, a 5 km buffer was selected surrounding the project locations, and the land use pattern within the zone is identified using GIS and satellite images. Land use pattern within 1 km buffer from the project locations also studied. The land use pattern of the project locations of Morigaon District within the 5km & 1km buffer from the project location are presented in Figure 5-1 & 5-2 and the area covered by different land use within 5 km & 1 km buffer from project locations is presented in Tables 5-3 & 5-4.

Table 5-3: Land use Within 5 Km Buffer Zone on Either Side of the Project locations

Land Use	Area in Hectare	Percentage
Water body	9507.77	23.49
River sand	7057.85	17.44
Agriculture land	21233.81	52.46
Buildup area	2675.24	6.61
Total	40474.66	100

Source: LASA, April 2023

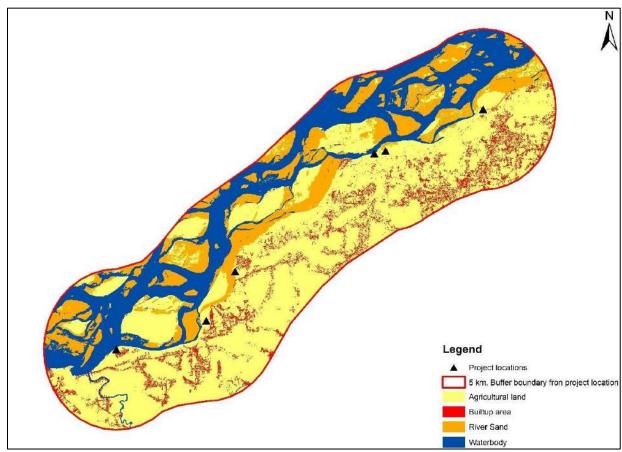


Figure 5-1: Land use Within 5 Km Buffer Zone on Either Side of the Project Locations

Source: LASA, April 2023

Table 5-4: Land use within 1 Km Buffer Zone on either side of the Project locations

Land use	Area in Hectare	Percentage
Water body	951.53	13.59
River sand	1791.86	25.60
Agriculture land	3871.11	55.30
Buildup area	385.56	5.51
Total	7000.06	100

Source: LASA, April 2023

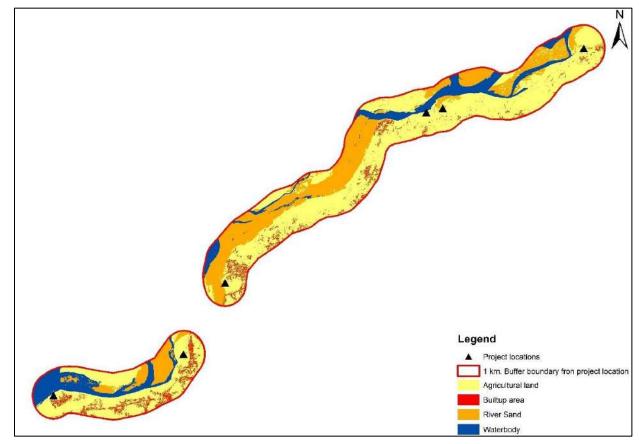


Figure 5-2: Land use Within 1 Km Buffer Zone on Either Side of the Project Locations

Source: LASA, April 2023

102. Agricultural land-use is dominant within 1 km of the study area. From edge of river towards land side, agriculture is main income of the locals. During primary survey growth of paddy, chillis, mustards, maize, brinjal, cabbage, capsicum, gourd, bitter gourd, sweet potato, tomato, potatoes etc. are reported. These vegetables are sold to local vendors, which are later source to main nearby town.

103. Based on land-use distribution, the project sites falling within agriculture land-use followed by river sand bars/char lands. The project sites harbor human induced agrarian habitat. During survey it was found that the direct impact zone harbors vegetable farming mainly maize cultivations. On the bunds of farm and in small patched plantation and growth of Banana, Mango, beetle nut, coconut, drum stick trees, etc. were noted. The ground cover mostly comprises of grasses which grows post harvesting in agriculture field.

### 2. Physiography, Topography, Drainage, and Soils

104. Geomorphologically the district can be differentiated into three geomorphic units. First, isolated hillocks/Inselbergs of various shapes and sizes, consisting of granite, gneiss and quartzite. These are found jutting out from the alluvial plains at Hatimara Parbat, Teliasur, Baha, Bara, Mayang and Mayang Parbat from south central to western part of the district. These inselbergs rise to heights of 180 to 435 meters above the plains and are highly fractured and jointed. Second, a belt of shallow weathered piedmonds in the foothill zones of Inselbergs at Sonaikuchi and Khellhat covered by reserved forests in the southern part of the district. Third, alluvial plains north of the piedmont zone extend upto Brahmaputra River. It is a thick pile of sediments which form the flood plains of the Brahmaputra river system. Within the flood plains, the older alluvial plains are found around Kapili

River. The alluvial sediments rest on tectonically disturbed and fractured basement. The rejuvenated rivers exhibit features like levees, oxbow lake, abandoned channels, cut-off meanders and backswamps at Udar Chilathal – Khanagharia - Grajan Bil, Bhelapura, Makhanada, Saran and Maralalang Bil. The younger flood plains are formed in the area lying north of Sonai River upto Brahmaputra River. The master slope of the area is from south towards north. The highest peak is 644.36 (triangular point) in Khola Parbat in the southern part and the lowest point is 52.50 m amsl north of Berhampur, in the northwestern portion of the district.

- 105. **Drainage:** The valley as a whole slope gently from the northeast at an average gradient of 13 cm/km. The gradient is about 17cm/km in its upper reach near Dibrugarh, which reduces to 10 cm/km near Guwahati. The monotony of the floodplain lying at an average elevation ranging from 50 m to 120 m above mean sea level (AMSL) is broken at places by protruding arms of isolated hillocks of Archaean origin. The topography of the project area is characterized by flat tract that forms a part of the active floodplain including the chars (sandbars) within the bank lines of the Brahmaputra River.
- 106. The mighty Brahmaputra flows along with the northern boundary of the district. The district is drained by Kapili, Kalang, Kiling and Sonai rivers. The Kapili and Sonai rivers are tributaries to Brahmaputra River. There are a number of Beels which are remnants of old channels of these rivers. They are Arum, Kiling, Sikhora and Bar Jalah beels in the vicinity of Kiling River; Sholmari, Dandua, Marakalang, Sara, Sarumanaha, Dekhal, Baral, Habari, Nakara Maudubi, Goranga, Taranga, Donga, Jan, Khar, Udmari Bils along the Kapili River and Garajan Khanagharia- Srikanda, Chilpi-Bhangamur- Goroimari Goranga Bils adjacent to Sonai River. These are the indications of tectonic disturbances the area has undergone. The Kiling River joins Kapili, west of Dharamtul and which in turn joins Kalang NNE of Jagiroad. The Kapili drains the southern part of the district and the Kiling, Mikir Hills. The northern part of the district is drained by Sonai river.
- 107. **Hydrogeology:** The distinct hydrogeological set-ups prevail in the Morigaon District the older alluvium and younger alluvium. The first set up is older alluvium surrounding inselbergs and along the foot hill part on south. It comprises clay, silt and various grades of sand. The second set up is younger alluvium with freshness in color and grain size covers major part of the district on north. It consists of sand, fine to coarse grained in texture with intermixed gravels and pebbles along with clay and silt. The depth to ground water level is less than 1 m in the valley portion of Gerua, Lalijan, Pakariya/Pokoriya and Sonai River in the north-eastern part of the district. This area is chronically water logged. In 53 per cent valley side area, the depth to ground water level is 1-2 meters. In and around the inselbergs and the upland areas comprising 26 per cent of the district area, the water level is around 2 meters and more.
- 108. Geologically, the district comprises two distinct Geological formations. The oldest Archaean rocks comprising Biotile-Hornblende gneisses and schist are intruded by granite with pegmatite veins. The rocks mass forms remnant hills highly weathered and isolated hills among the alluvial sediments as inselbergs. The unconsolidated alluvial sediments occupy the major part of the district. On northern part along the Brahmaputra River, the sediments comprise fine grained nature with occasional gravel beds with pebbles and represent its silty nature. It represents younger alluvial sediments. They comprise sands of various grades with bands of silt and clay along the river Kalong and Kopili representing older alluvial sediments.
- 109. More or less, the sub-surface strata represent mono-aquifer system at Bhuragaon area on north and the intercalation of clay beds are observed towards south on the older alluvial.

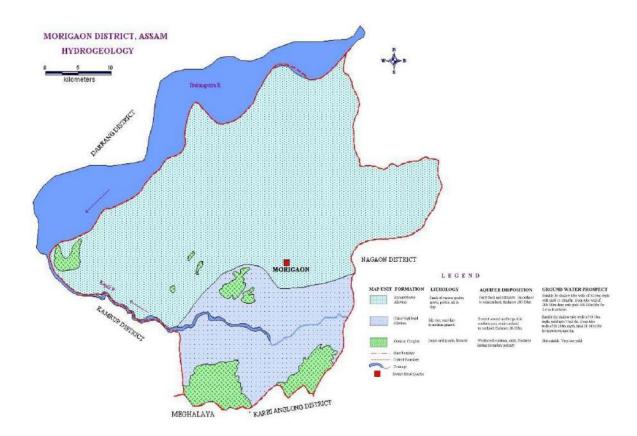


Figure 5-3: Hydrogeological setup of Morigaon District

**Source:** Ground Water Information Booklet Morigaon District, Assam Central Ground Water Board, Ministry of Water Resources. 2013. <a href="http://cgwb.gov.in/District\_Profile/Assam/Morigaon.pdf">http://cgwb.gov.in/District\_Profile/Assam/Morigaon.pdf</a>

- 110. **Soil Type:** Different types of soil have formed in the state as a result of the state's diverse geological conditions, topographical features, climatic conditions, and vegetation types. The four major groups of soils in Assam are alluvial soils, piedmont soils, hill soils, and lateritic soils.
- 111. The fertile alluvial soils have a wide distribution across the Brahmaputra plain. The alluvial soils can further be divided into two main sub types-young alluvial and old alluvial soils. Modern alluvium deposits define the young alluvial soil. These soils are typically grey to molted grey in color. On the other hand, some areas of the districts of Kokrajhar, Barpeta, Nalbari, Kamrup, Darrang, Sonitpur, Lakhimpuir, and Dhemaji have historic alluvial soils. The old alluvial soils often have very deep, fine- to coarse-textured loams.
- 112. The northern, constrained region along the piedmont zone of the Himalayan foothills is where the piedmont soils are found. The soils are very deep and fine to coarse loamy in texture. The southern hill portions of the state are often where generally the hill soils are found. These soils have a fine to coarse loamy texture and a deep, dark greyish-brown color. In the NC Hills (Dima Hasao) district and in some areas of the southern Karbi Plateau, lateritic soils are widely distributed. These soils have heavy loams and a fine, dark texture.

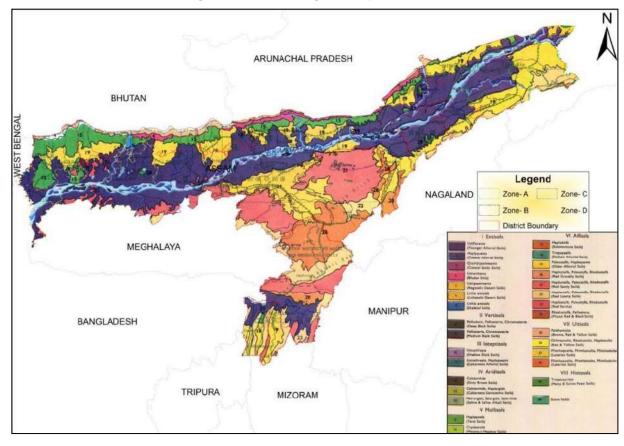


Figure 5-4: Soil Region Map of Assam

Source: National Atlas of India

- 113. A study of the lithological of the quaternary sediments of the Brahmaputra valley extending down to more than 100 m reveals repeated sequence of clay, pebbles, and boulders.<sup>17</sup> In the hill areas, especially to the south of the Brahmaputra River, laterites and red loams are found. The soil of the district is very suitable for production of all seasonal paddy and other Rabi and Horticultural crops. The soil of the district has been classified on the basis of chemical composition as follows: a) Strongly acidic to alkaline b) Low to medium content of total soluble salts c) Medium to high phosphate d) Low to medium inorganic carbon percentage and e) Medium to high in Potash content.
- 114. The soil of Morigaon District is mainly clay, clay-loam, sandy-loam and sandy types. The majority of the soil in the char region is sandy to sandy-loam. The district's soil is acidic, abundant in iron (Fe), and lacking in micronutrients including Mo, Bo, Mn, Zn, Cu, and Mg. The main issue with the soil in the Morigaon District is soil acidity and iron toxicity.
- 115. The soil quality of the project area was sampled and analyzed at village Kasarigaon in Morigaon District. The sampling location is shown in Figure 5-5 and the soil quality results at selected location is given in Table 5-5.

Table 5-5: Soil Sampling Location within Subproject

Date of Sampling	Village Name	Geographical Coordinate	Sensitive Receptors
30 <sup>th</sup> March 2023	Kasarigaon	26°18'42.26"N, 92° 8'31.54"E	Settlement Area

<sup>&</sup>lt;sup>17</sup> GSI. 1977. Contributions of geomorphology and geohydrology of the Brahmaputra Valley. Miscellaneous Pub. 32.

BISWANATH SONITPUR UDALGURI GOLAGHAT MARIGAON KARBI ANGLONG Legend Soil sample collection locations Project locations Morigaon District HOJAI Nagaon District WEST KARBI ANGLONG Sonitpur District Assam Districts Boundary Thesil Boundary

Figure 5-5: Soil Sampling Locations within Subproject

Table 5-6: Soil Test Report within Subproject

SI. No.	Parameters	Units	Indian Standard	Monitoring Results				
Α	Physical Characteristics							
1.	Color			Brownish Grey				
2.	Textural class			Sandy Clay				
3.	Bulk Density	gm/cm <sup>3</sup>		1.24				
4.	Water Holding Capacity	%		29.2				
	Particle Size Distribution							
7.	Sand	%		46.3				
8.	Silt	%		19.2				
9.	Clay	%		34.5				
В	Chemical Characteristics							
10.	pH (1:2 Suspension)	-		6.20				
11.	Electrical Conductivity (1:2)	µmhos/cm		438.1				
12.	Organic Matter	%W/W		3.62				
13.	Exchangeable Calcium	mg/kg		2168.4				
14.	Exchangeable Magnesium	mg/kg		764.2				
15	Copper	mg/kg	135-270	12.1				
16	Nickel	mg/kg	75- 150	9.3				
17	Chromium	mg/kg		18.3				
18	Iron	mg/kg		162.6				
19	Lead	mg/kg		1.6				
20.	Sulphate	mg/kg		12.7				
С		Available	Nutrients					
21	Nitrogen (N)	Kg/Ha		316.6				

SI. No.	Parameters	Units	Indian Standard	Monitoring Results
22	Phosphorous	Kg/Ha		128.3
23	Exchangeable Potassium	Kg/Ha		88.2

Source: LASA Primary Survey Report, 2023

- 116. The sample have been collected from the agricultural field adjacent to the riverbank. Based on result and comparison with Indian Standards, it can be concluded that soil is deficient in micronutrient (heavy metals) and can be concluded that the soil test reports shall not have any implications on the project components. The monitoring reports and the sampling pictures are placed at Appendix 8.
- 117. **Soil Erosion:** Riverbank erosion in the valley during times of major flooding is a regular annual feature. Due to the variable depth of coarse sand that has been deposited on the surface as a result of over bank flooding caused by embankment breaches, the fertile cultivable land is no longer suitable for crop production. Records from the Assam Government Revenue Dept. show that in 1994, soil erosion in the Upper Brahmaputra Valley and North Bank Plain zone affected 6116 hectares of land.
- 118. Assam's highly productive and fertile soils are currently facing with the major issue of soil erosion. The most frequent sort of soil erosion in the entire state occurs when there is heavy precipitation and a humid climate. During the flood season, topsoil erosion is a serious issue in the plain. Nearly 3.2 million hectares of land in the state's plain districts are thought to be susceptible to topsoil erosion of varying intensity. Another form of soil degradation, known as terrain deformation by mass movement, is mostly confined to the Karbi Anglong and N.C. hill areas.
- 119. A total of around 1.53 million hectares are covered with hills. The state's rivers' bank erosion is a significant sort of soil erosion that has recently taken on alarming proportions. It has been observed that in some locations, rivers are eroding a few km of bank alongside villages, productive agricultural regions, and roadways. The world's largest river island, Majuli, is presently severely eroding and practically in danger of being lost. Depending on how severe the state's floods are, the amount of damage caused by bank erosion fluctuates from year to year.
- 120. **Hazard Profile:** As per data generated from Think hazard <sup>18</sup> the likelihood of different natural hazards in the state of Assam is depicted in the igure 5-6. The likelihood of natural hazards in the state of Assam is high for floods, cyclones, extreme heat and landslides.

River flood

Urban flood

High
Landslide
Cyclone
Extreme heat

Wildfire

Earthquake

Water scarcity

Assam

Assam

All Mah

All M

Figure 5-6: Likelihood of Different Natural Hazards in Assam

Source: ThinkHazard!

\_

<sup>&</sup>lt;sup>18</sup> Think Hazard. 2020. https://thinkhazard.org/en/report/1487-india-assam/EQ

- 121. In recent past there has been an increase in the number of natural disasters. The growing incidents of natural disasters are highly correlated to the increasing vulnerability of households and communities in developing countries. Floods and Earthquakes are the two major hazards which pose a serious threat to the state of Assam and subproject district of Morigaon.
- 122. **Floods and Flooding Behavior:** Assam possesses a high risk of flooding due to a number of factors, including its location in an area with heavy rainfall and its proximity to the Himalayas, which makes it vulnerable to flash floods, landslides, and other floods in addition to river overflows. Deforestation in river catchments and subsequent soil erosion may also cause sedimentation in rivers, reducing the ability of the land to absorb rainwater and causing additional runoff and flooding. The risk of flooding in Assam is increasing due to climate change, which is one of the factors causing more extreme weather events, including as flooding and periods of excessive rainfall.
- 123. Assam is prone to floods due to rise in river water levels in Brahmaputra River and its tributaries. It appears that, the Assam state is vulnerable to flood during the monsoon season more than twice every year. The monsoon season, which normally lasts from June to September, is when rain falls most frequently. During this time, the state frequently experiences floods. The list of recent flood events from 1998 and the duration of floods which were mapped by National Remote Sensing Centre (NRSC), Indian Space Research Organization (ISRO), Department of Space, and Government of India using satellite data is listed in Table 5-7.

Table 5-7: Major flood events in Assam state

SI. No	Year	Description of the flood event	Districts Affected
1	1998	Floods occurred in Assam during June	6
2	2003	Floods have affected in two spells during 16th & 23rd June	21
3	2004	Floods occurred in 4 spells during 20-21 <sup>st</sup> April, 28 <sup>th</sup> Jun- 6 <sup>th</sup> Jul, 10 <sup>th</sup> Jul-5 <sup>th</sup> Aug, 10-13 <sup>th</sup> Oct	9
4	2005	Floods occurred in during 20-21st April, 28th Jun- 6th Jul, 10th Jul-5th August, 10-13th Oct	20
5	2006	Floods occurred in 3 spells during 2 <sup>nd</sup> -16 <sup>th</sup> Jun, 26 <sup>th</sup> June, 26 <sup>th</sup> - 28 <sup>th</sup> July	24
6	2007	Floods occurred in 2 spells during 21-26th Jun, 14th Jul- 4th Oct	21
7	2008	Floods occurred in 2 spells during 9-23 <sup>rd</sup> Jul, 2 <sup>nd</sup> Aug -14 <sup>th</sup> Sep	21
8	2009	Floods occurred during 1st Jul - 28th Aug. In addition, Matmora embankment breach in Lakhimpur district	21
9	2010	Floods occurred during in 19th Jun - 31st Jul, 17th Aug - 23rd Sep	24
10	2011	Floods occurred during in 29th Jun - 18th August	16
11	2012	Floods occurred during in 6 <sup>th</sup> Jun - 7 <sup>th</sup> Oct	28
12	2013	Floods occurred during 1-10 <sup>th</sup> Jul, 9-14 <sup>th</sup> Aug, 9-12 <sup>th</sup> Sep	27
13	2014	Floods occurred during 16 <sup>th</sup> - 29 <sup>th</sup> Aug, 22 <sup>nd</sup> - 29 <sup>th</sup> Sep	27
14	2016	Floods occurred during 24-26 <sup>th</sup> April, 5-29 <sup>th</sup> July	20
15	2017	Floods occurred during 3 <sup>rd</sup> Jun - 22 <sup>nd</sup> Jul	36
16	2018	Floods occurred during 8th Jun - 13th Sep	37
17	2019	Floods occurred during 10 <sup>th</sup> Jul - 2 <sup>nd</sup> Aug	34
18	2021	Floods occurred during 7 <sup>th</sup> Jun - 6 <sup>th</sup> Sep 2021	33
19	2022	Floods occurred during 18th May - 26th May and 16th June - 17th July 2022	35

**Source:** Flood Affected Area Atlas of India (1998-2022) - Satellite based Study, NRSC & ISRO in association with NDMA, GoI, March 2023 <sup>19</sup>

https://ndem.nrsc.gov.in/documents/downloads/Flood%20Affected%20Area%20%20Atlas%20of%20India%20-Satellite%20based%20study.pdf

124. The cumulative flood impacted region map of Assam State has been generated using multidate satellite derived spatial flood inundation maps between 1998 and 2002 by National Remote Sensing Centre (NRSC), Indian Space Research Organization (ISRO), Department of Space, Government of India, in Association with National Disaster Management Authority Ministry of Home Affairs, Government of India. Cumulative flood affected area is estimated as 24.64 lakh ha affecting 35 districts of the State. Figure 5-7 depict a map of the flood hazard and the table 5-8 provides the details of the flood affected areas in the 5 subproject districts.

Table 5-8: Flood Affected Areas in the Subproject Districts

SI. No.	District	Flood Affected Area (Ha)
1	Kamrup Rural	1,32,885
2	Dibrugarh	1,32,438
3	Morigaon	1,04,622
4	Goalpara	76,700
5	Tinsukia	74,530
Total in Subproject Districts		221,178
	Total in Assam	2,464,958

**Source**: Flood Hazard Zonation Atlas for Assam State (1998-2015) – A Geospatial Approach, September 2016.

CONSEQUENCE OF THE PROPERTY OF

Figure 5-7: Flood Affected Area in Assam State

**Source**: Flood Hazard Zonation Atlas for Assam State (1998-2015) – A Geospatial Approach, September 2016.

125. **Flood hazards zones during 1998-2015:** A geospatial approach to study the Flood hazard of the state of Assam was conducted by National Remote Sensing Centre, Indian Space Research Organization and Dept of Space, Govt. of India in association with Assam State Disaster Management Authority of Assam to categories the frequently flood affected areas in the state. In

this approach, 18 years (1998-2015) of satellite data from Indian and foreign satellites was used in identifying the flood hazard zones and the flood hazard is categorized into 5 classes, i.e., very high, high, moderate, low and very low based on the frequency of inundation. Further, a flood hazard ranking index, which represents the worst flood affected districts in Assam, is calculated based on the hazard severity, percentage of flood inundation area and intra-annual flood wave index. The atlas is ground verified by the Government of Assam. It is observed that out of 34 districts in Assam, 17 districts are worst flood affected and about 2.2 million hectares in Assam is affected by floods at least once during last 18 years. The flood hazard statistics of Morigaon the subproject area is presented in the Table 5-9.

**Table 5-9: Flood Hazards Statistics – Morigaon District** 

Hazard Code Severity	Flood Hazard	Area (Hectares)
1	Very Low	34726
2	Low	28468
3	Moderate	20521
4	High	9563
5	Very High	11882

**Source**: Flood Hazard Zonation Atlas for Assam State (1998-2015) – A Geospatial Approach, September 2016.

FLOOD HAZARD MAP
(1998-2007)
MARIGACIN DISTRICT, ASSAM

DARRANG

DARRANG

DARRANG

DARRANG

NOWGONG

Kamrup (M)

Legend
Setiements
Chinicit bour wary
Mayor roads
Relivery
Moderate
Mayor roads
Relivery

Normal river/water societe

Scale

O 5 10 15 20 25 Nichesten

Figure 5-8: Flood Hazard Map (1998-2007) in Morigaon District

**Source**: Flood Hazard Zonation Atlas for Assam State (1998-2015) – A Geospatial Approach, September 2016

126. **Flood inundation areas of Assam 2022:** Satellite based analysis has been carried out continuously by NRSC during May-June 2022 and flood inundation occurring in larger areas were mapped and monitored across Assam state. It is observed that the total area under flood inundation is observed to be ~ 10.37 Lakh Ha. District wise area Inundated area during first wave of floods premonsoon in 3<sup>rd</sup> week of May 2022 and the second wave of floods started during 16-28th June, 2022 which has affected 34 districts in Assam state presented in below in Table 5-10, spread over 35 districts as shown Figure 5-9.

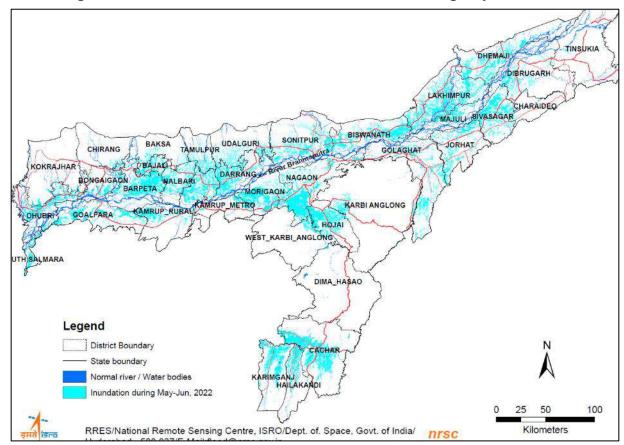


Figure 5-9: Flood Inundated areas in Assam State during May-June 2022

**Source:** Satellite based Analysis - Flood Mapping & Monitoring in Assam State, Disaster Management Support Group, National remote Sensing Centre (NRSC), Indian Space Research Organization (ISRO), Dept. of Space, Govt. of India Balanagar, Hyderabad-37 Telangana State, India, August 2022

Table 5-10: Area of Project Districts Affected During the Flood Inundation in May-June 2022

SI. No.	District	Area Inundated (ha)
1	Kamrup rural	61074
2	Morigaon	48224
3	Goalpara	35742
4	Dibrugarh	17866
5	Tinsukia	1218
Total in Assam		10,37,985

**Source:** Satellite based Analysis - Flood Mapping & Monitoring in Assam State, Disaster Management Support Group, National remote Sensing Centre (NRSC), Indian Space Research Organization (ISRO), Dept. of Space, Govt. of India Balanagar, Hyderabad-37 Telangana State, India, August 2022

- 127. **Seismic Hazard:** High seismic activity is a feature of northeast India and the areas surrounding it. The eastern Himalayas, the Indo-Myanmar arc, the Mishmi Massif, the Shillong Plateau and surrounding areas, the Tripura folded belt, the Assam intermountain depression, and the northern part of the Bengal basin are all included in this region, which spans the northern portion of the Assam-Arakan geological province.
- 128. According to Figure 5-10 seismic hazard zonation map of India, the entire northeast of the country is located in zone V, the most vulnerable area in the nation. Recent research has shown that adjacent locations are affected differently by earthquake shaking. The conditions at the site are closely related to the shaking's intensity.

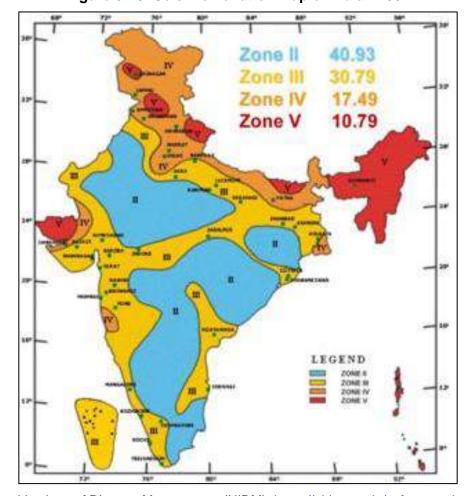


Figure 5-10: Seismic Zonation Map of India - 2002

Source: National Institute of Disaster Management (NIDM). <a href="https://nidm.gov.in/safety\_earthquake.asp">https://nidm.gov.in/safety\_earthquake.asp</a>

129. According to Global Seismic Hazard Assessment Program (GSHAP) data, the state of Assam falls in a region of moderate to high seismic hazard. As per the 2002 Bureau of Indian Standards (BIS) map, Assam also falls in Zones II, III and 5 (Zone I is low Risk and Zone V is high Risk). Historically, parts of this state have experienced seismic activity in the M6, which means strong as per US Geological Survey.

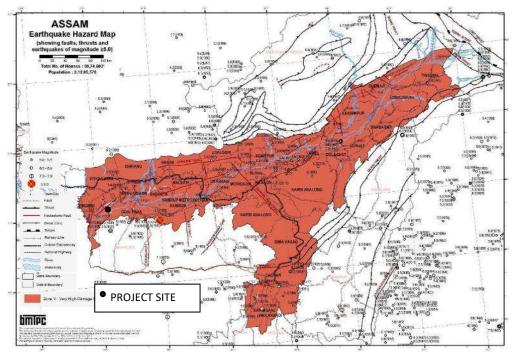


Figure 5-11: Earthquake Hazard Map of Assam

Source: https://www.bmtpc.org/DataFiles/CMS/file/VAI2019/eq-assam.html

- 130. As per the data from Think hazard, the earthquake hazard in Assam and Morigaon District is classified as medium according to the information that is currently available. This means that there is a 10% chance of potentially-damaging earthquake in Assam in the next 50 years.
- 131. Even though the majority of northeast India is susceptible to earthquakes, their magnitudes typically range from 5 to 8 or higher. Low-magnitude earthquakes with a Richter scale value of less than 5 are widely distributed in the area. However, the majority of earthquakes with a magnitude of greater than 5 have been recorded in the lower Brahmaputra Valley. Earthquakes measuring between 5 and 6 on the Richter scale have primarily been felt in Assam's northern, western, southern, and eastern rims. The Brahmaputra Valley saw the majority of the earthquakes, which typically had Richter scale magnitudes between 6 and 7, on a regular basis. The areas with the highest densities of powerful earthquakes, with magnitudes ranging from 7 to 8, have been found to be central and lower Brahmaputra Valley.

to be central and lower Brahmaputra Valley. **Table 5-11: Major Earthquakes in Assam** Place Year Magnitude Mw > 7.0Cachar, Assam January 10, 1869 Shillong plateau Mw 8.1 - 8.7 June 12, 1897 Sibsagar August 31, 1906 Ms 7.0 SW Assam September 9, 1923 Ms 7.1

July 2, 1930

January 27, 1931

October 23, 1943

August 15, 1950

July 29, 1949

**Source:** Seismic Microzonation Atlas of Guwahati Region, Department of Science & Technology Government of India, 2007. <a href="https://asdma.assam.gov.in/sites/default/files/Seismic\_Microzonation.pdf">https://asdma.assam.gov.in/sites/default/files/Seismic\_Microzonation.pdf</a>

Ms 7.1

Ms 7.6

Ms 7.2

Ms 7.6

Mw 8.6-8.7

Dhubri

Assam

N-E Assam

Upper Assam

Upper Assam



Figure 5-12: Seismic Hazard in Morigaon

Source: ThinkHazard! https://thinkhazard.org/en/

#### 3. Climate

- 132. The climate of Morigaon District is characterized by a highly humid atmosphere with abundant rains and general coolness. The cold season is from December to February of each year. In this period both day and night temperature begin to fall rapidly. In the period of February to April relative humidity is comparatively low especially in the afternoon. Skies remain cloudy and overcast during monsoon season with the withdrawal of the southwest monsoon, however the cloudiness decreases. Thunderstorms occurs during April to June. The southwest monsoon season begins from the month of October, when until November comprise the post monsoon season. The atmosphere over the district is highly humid throughout the year. Winds are generally light throughout the year. Cyclonic storm and depression move into Assam and the district during May and June from bay of Bengal.
- 133. **Temperature:** January is the coldest month of the year with the mean daily maximum temperature at about 24°C and the mean daily minimum temperature at about 10°C. Temperature begins to rise from about the beginning of March.
- 134. **Rainfall:** The district receives rainfall mainly from the southwest monsoon which commences in the month of June and lasts till October, while the maximum rainfall occurs during the month of July while October and November forms the hot monsoon period. The average annual rainfall is 1770 mm. More than 93 % of annual rainfall occurs between April to September. The winter rains account only 7% of annual precipitation. The rainfall in general decreases from south to north. The district has sub-tropical and humid type of climate. The humidity data reveal that the air is humid throughout the year. It has the value of 67 to 79 % during dry period.

#### 4. Water Environment

135. **Surface Water.** The State of Assam in general and the Brahmaputra Valley in particular, is endowed with vast water resources potential. The Brahmaputra River and the 33 major tributaries joining it in Assam including the main trans-Himalayan tributaries of Subansiri, Jia Bharali, and

Manas carry about 30% of the country's total water resources potential. Surface water bodies covering about 8,251 km2 account for 10.5% of the total geographical area of the State. Of these, the river systems including waterlogged areas occupy 6,503 km². The annual surface water availability is over 53 million ha m. Besides, there are 3,513 wetlands in the Brahmaputra valley covering 1012.3 km areas in Assam. Groundwater is also plentifully available at shallow depth in the valley and the utilizable ground water resources estimated at over 2 million ha m.

136. Water quality monitoring and analysis in regard to physico-chemical as well as biological parameters was carried out on samples collected from 2 locations in the project area as per Table 5-12. The locations of the sampling points are shown in Figure 5-13. The results of the analysis are presented in Table 5-12, and these are compared with the water quality criteria of designated best use given by Central Pollution Control Board (CPCB).

**Table 5-12: Surface Water Sampling Locations** 

Village Name	ame Date of Monitoring Geographical Coordinate		Subproject Activities
Pavkati Mayong	30 <sup>th</sup> March 2023	26°17'23.81"N; 92°5'24.13"E	River Bank Protection
Kasarigaon	30 <sup>th</sup> March 2023	26°18'42.26"N; 92°8'31.54"E	River Bank Protection

Source: LASA Primary Survey Report, 2023

Figure 5-13: Surface Water Quality Monitoring Location within Subproject area

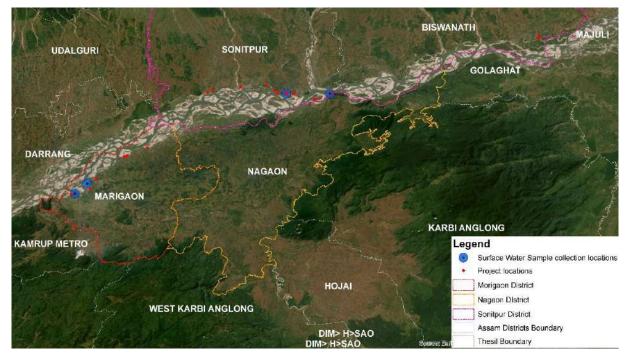


Table 5-13: Surface Water Quality Result – Morigaon Subproject

SI. No.	Parameters	Unit	IS: 2296 - 1992 (Class C) – CPCB	WHO Standard	Test Results	
NO.			Tolerance Limit	Standard	Pavkati Mayon	Kasarigaon
1	рН	-	6.5 -8.5	6-9	7.35	7.20
2	Temperature	°C	-		27.5	27.6
3	D.O	mg/l	Minimum -4		8.00	8.20

SI.	Parameters	Unit	IS: 2296 - 1992 (Class C) – CPCB	WHO Standard	Test Results	
NO.			Tolerance Limit	Standard	Pavkati Mayon	Kasarigaon
4	BOD	mg/l	30	30	2.70	2.70
5	Color	Hazen	300		5	5
6	Odor	-	-		Agreeable	Agreeable
7	TDS	mg/l	1500		326.2	294.6
8	TSS	mg/l	-	50	24.0	18.0
9	TKN	mg/l			3.2	2.8
10	Ammonical Nitrogen	mg/l			0.48	0.41
11	Nitrate (NO3)	mg/l	50		2.3	2.1
12	Free Ammonia	mg/l			<0.1	<0.1
13	Chlorides (CI)	mg/l	600		18.2	15.7
14	Sulphates (SO4)	mg/l	400		12.6	10.2
15	Fluoride (F)	mg/l	1.5		0.54	0.38
16	Oil & Grease	mg/l	0.1		<0.1	<0.1
17	Phenolic Compound (C6H5OH)	mg/l	0.005		<0.001	<0.001
18	Arsenic	mg/l	0.2		<0.1	<0.1
19	Mercury ( as Hg)	mg/l	-		<0.001	<0.001
20	Lead ( as Pb)	mg/l	0.1		0.05	0.04
21	Cadmium ( as Cd)	mg/l	0.01		0.004	0.003
22	Chromium (Cr+6)	mg/l	0.05		0.03	0.01
23	Copper ( as Cu)	mg/l	1.5		0.43	0.31
24	Zinc ( as Zn)	mg/l	15		0.31	0.25
25	Selenium (Se)	mg/l	-		<0.1	<0.1
26	Anionic detergents (MBAS)	mg/l	1.0		<0.1	<0.1
27	Iron (Fe)	mg/l	50		0.65	0.45
28	Sulphide( H <sub>2</sub> S)	mg/l	-		0.41	0.28
29	Phosphate (PO4)	mg/l	-		8.10	7.20
30	Cyanide (CN)	mg/l	0.05		<0.1	<0.1
31	Manganese (Mn)	mg/l			0.04	0.05
32	COD	mg/l	-	125	16.3	17.1
33	Total Coliform	MPN/100ml	500		740	830

- 137. Based on the test report it can be concluded that all the 33 parameters against which surface water is analyzed, only one parameter exceed the CPCB limits i.e., total Coliform. This increase in total Coliform number in Brahmaputra River is mainly due to discharge of untreated sewerage water through network of drains, streams, nala, etc. from towns and cities. The monitoring reports and the sampling pictures are placed at Appendix 8.
- 138. **Ground Water.** The entire Brahmaputra Valley especially its floodplain zone underlain by unconsolidated alluvial materials is a vast reservoir of groundwater. The dynamic resource of groundwater in the Brahmaputra valley is estimated to be of the order of 2.79 million ha m. In the floodplain zone the depth of water is shallow, normally within 5 m below ground level. During the

post monsoon period, in almost the entire flood plain area of the Brahmaputra Valley, the water table lies within 2 m below the ground surface, caused mainly by the impact of monsoon rains and recharge to the groundwater aquifers. This situation leads to water logging in large areas of the floodplain.

- 139. Study by Central Ground Water Board shows that the annual dynamic ground water resources as on 2013, is 767.85 MCM and the net annual ground water draft from all sources is 281.89 mcm. The stage of ground water development is 41%. The projected demand for domestic and industrial uses up to 2025 is estimated to be about 29.75 MCM. The district has 1 critical block and sufficient resources are still available for future development.
- 140. Groundwater quality of sample was taken from 2 locations as per Table 5-14. The sample location is indicated in the Figure 5-14. Based on the ground water test report and its comparison with the WHO and IS:10500(2012) standards, it can be concluded all monitored parameters are within the permissible limits. The ground water is fit of drinking. The results of the groundwater quality are represented in Table 5-15.

**Table 5-14: Ground Water Sampling Location** 

Village Name	Date of Monitoring	Geographical Coordinate	Source of Water
Pavkati Mayong	29th March 2023	26°17'23.81"N, 92°5'24.13"E	Hand pump
Kasarigaon	30 <sup>th</sup> March 2023	26°18'42.26"N, 92° 8'31.54"E	Hand pump

Source: LASA Primary Survey Report, 2023

Figure 5-14: Ground Water Quality Monitoring Location within Subproject Area

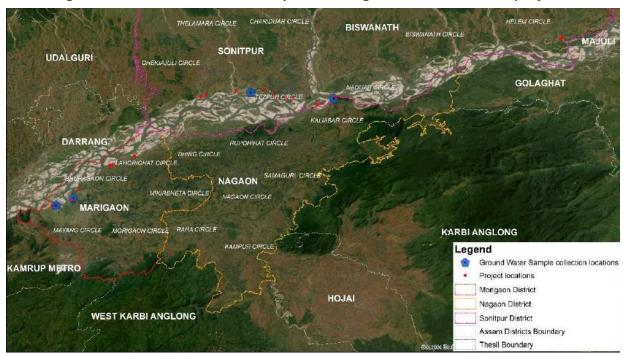


Table 5-15: Ground Water Quality Result – Morigaon Subproject

SI. No.	Parameters	Unit	Limit (IS-10500:2012)		WHO	Test Result	
			Desirable Limit	Permissible Limit	Drinking Water Standard	Pavkati Mayong Morigaon	Kasarigaon Morigaon
1	Color	Hazen	5	15	5	<5	<5
2	Odour	-	Agreeable	Agreeable	Un Objectionable	Agreeable	Agreeable
3	Taste	-	Agreeable	Agreeable		Agreeable	Agreeable
4	Turbidity	NTU	1	5	1.5	<1	<1
5	рН	-	6.5-8.5	No Relaxation	8.2-8.8	7.30	7.20
6	Total Hardness (CaCO3)	mg/l	200	600		125.2	134.6
7	Iron (Fe)	mg/l	1.0	No Relaxation		0.41	0.51
8	Chlorides (CI)	mg/l	250	1000		26.3	31.2
9	Fluoride (F)	mg/l	1	1.5	0.5	0.41	0.39
10	TDS	mg/l	500	2000		312.4	298.2
11	Calcium(Ca2+)	mg/l	75	200		41.3	31.4
12	Magnesium (Mg2+)	mg/l	30	100		17.8	14.2
13	Sulphate (SO4)	mg/l	200	400	400 Max	22.6	18.3
14	Nitrate(NO3)	mg/l	45	No Relaxation	3	11.8	10.4
15	Total Chromium (Cr)	mg/l	0.05	No Relaxation	0.05	<0.01	<0.01
16	Alkalinity as CaCO3	mg/l	200	600		134.2	127.4
17	Aluminum (Al)	mg/l	0.03	0.2		<0.01	<0.01
18	Total Arsenic(As)	mg/l	0.01	No Relaxation	0.01	<0.01	<0.01
19	Copper ( as Cu)	mg/l	0.05	1.5	2	< 0.05	<0.05
20	Manganese ( as Mn)	mg/l	0.1	0.3	0.4	<0.01	<0.01
21	Zinc ( as Zn)	mg/l	5	15		0.14	0.16
22	Ammonia (NH3-N)	mg/l	0.5	No Relaxation		<0.1	<0.1
23	Anionic Detergents(MBAS)	mg/l	0.2	1		<0.1	<0.1
24	Boron(B)	mg/l	0.5	1	0.5	<0.5(BDL)	<0.5(BDL)
25	Mineral Oil	mg/l	0.5	No Relaxation		<0.1	<0.1
26	Phenolic Compound ( as C6H5OH)	mg/l	0.001	0.002		<0.001	<0.001
27	Cadmium ( as Cd)	mg/l	0.003	No Relaxation	0.003	<0.002	<0.002
28	Cyanide( as CN)	mg/l	0.05	No Relaxation		<0.1	<0.1

SI. No.	Parameters	Unit	Limit (IS-10500:2012)		WHO	Test Result	
			Desirable Limit	Permissible Limit	Drinking Water Standard	Pavkati Mayong Morigaon	Kasarigaon Morigaon
29	Lead	mg/l	0.01	No Relaxation	0.01	<0.01	<0.01
30	Mercury ( as Hg)	mg/l	0.001	No Relaxation	0.006	<0.001	<0.001
31	Nickel (Ni)	mg/l	0.02	No Relaxation	0.07	<0.02	<0.02
32	Residual Free Chlorine	mg/l	0.2	1.0	0.5-1.5	<0.2	<0.2
33	Molybdenum (Mo)	mg/l	<0.05	0.07		No Relaxation	No Relaxation
34	Polynuclear Aromatic Hydro Carbons	mg/l	<0.0001	0.0001		No Relaxation	No Relaxation
35	Poly chlorinated biphenyl	mg/l	<0.0001	0.0005		No Relaxation	No Relaxation
36	Total Coliform	MPN/ 100ml	Shall not be detectable in any 100 ml of sample		Absent	<1	<1
37	E.Coli	<i>E.coli/</i> 100ml		e detectable in many of sample	Absent	Absent	Absent

Source: LASA Primary Survey Report, 2023

141. Based on the ground water test report and its comparison with the WHO and IS:10500(2012) standards, it can be concluded all monitored parameters are within the permissible limits. The ground water is fit for drinking.

### 5. Air Quality

- 142. The Morigaon reach is a primarily rural in character & thus due to limited economic development and infrastructure, the ambient air environment is relatively undisturbed. However, in order to scientifically establish the baseline air quality status as required in this assessment and in view of its future relevance, ambient air quality was monitored at 1 location in the field as indicated in Figure 5-15. The results of ambient air quality monitoring in the reach are presented in Table 5-16.
- 143. The ambient air quality results have also been compared with the National Ambient Air Quality Standards (NAAQS) for industrial, residential, rural and other areas and WHO Ambient Air Guidelines. The average time for monitoring for PM<sub>10</sub>, PM<sub>2.5</sub>, NO<sub>2</sub>, SO<sub>2</sub> is 24 hours and for CO is 1 hour.

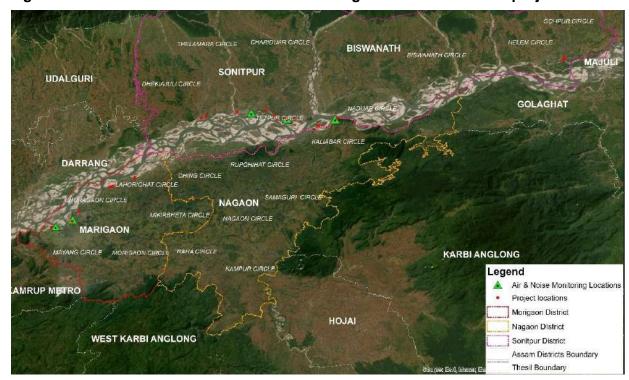


Figure 5-15: Ambient Air & Noise Level Monitoring Locations within Subproject Location

Source: LASA Primary Survey Report, 2023

**Table 5-16: Ambient Air Quality Monitoring Locations and Result** 

Date of	Village	Geographical	Sensitive	Ambient Air Quality Monitoring Parameters					
Monitoring	Name	Coordinate	Receptors	PM <sub>10</sub>	PM <sub>2.5</sub>	SO <sub>2</sub>	CO	NO <sub>2</sub>	
29 <sup>th</sup> Mar 23	Pavkati Mayong	26°17'23.81"N 92° 5'24.13"E	Phaliamari Ami Madarsa	61.8	40.6	10.2	1.17	9.1	
30 <sup>th</sup> Mar 23	Kasarigaon	26°18'42.26"N 92° 8'31.54"E	Settlement Area	62.2	41.6	10.4	1.12	8.4	
	National Ambient Air Quality Standard for Industrial, Residential, Rural & other Areas				60	80	4 (1 hourly)	80	
WHO Ambient Air Quality Guidelines (Interim Target 1)				150	75	125	-	200 (guideline)	

Source: LASA Primary Survey Report, 2023

144. Based on monitored data reflected in the table above the monitoring result for all the parameters are within the National Ambient Air Quality Standard. The monitoring reports and the sampling pictures are placed at Appendix 8.

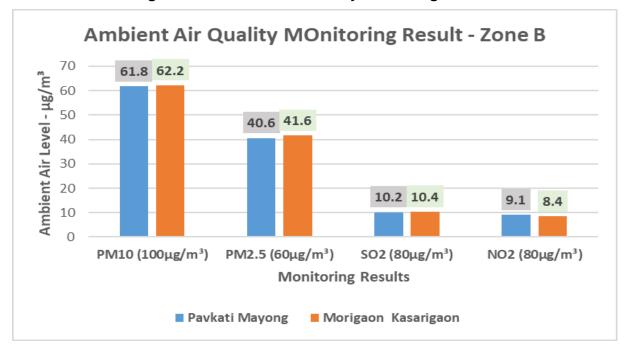


Figure 5-16: Ambient Air Quality Monitoring Results

Source: LASA Primary Survey Report, 2023

### 6. Noise Environment

145. Ambient noise levels in Morigaon Subproject areas have been monitored in 2 locations at Kasarigaon and near the vicinity of Phaliamari Ami Madarsa at Pavkati Mayong village during day and nighttime as per the directives issued by CPCB - Protocol for Ambient Level Noise Monitoring. In the absence of any major source of noise pollution in the immediate vicinity of the impact corridor, the noise levels observed were well within the standards for silent and residential areas. The sampling location for noise level monitoring is indicated in the Figure 5-15. The ambient noise levels during day and nighttime are presented in Table 5-17.

**Table 5-17: Ambient Noise Monitoring Location & Result** 

Date of	Leastion (Village	Coographical	Sensitive	Noise Monitoring Result		
Monitoring	Location/Village Name	lage Geographical Sensitive Coordinate Receptors		Leq (Day), dB(A)	Leq. (night), dB(A)	
29 <sup>th</sup> Mar 23	Pavkati Mayong	26°17'23.81"N 92° 5'24.13"E	Phaliamari Ami Madarsa	46.3	40.4	
30 <sup>th</sup> Mar 23	Kasarigaon	26°18'42.26"N 92° 8'31.54"E	Settlement Area	45.9	41.3	
			Silent Area	50	40	
No	tional Standards (Cl	DCD\ 20	Residential Area	55	45	
INA	tional Standards (Cl	PCB) <sup>20</sup>	Commercial area	65	55	
				75	70	
			Residential, Institutional and	55	45	

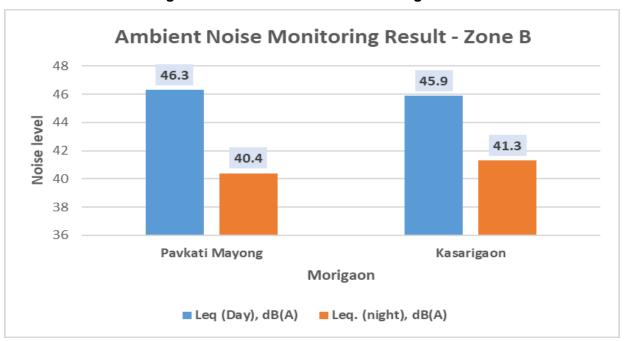
\_

<sup>&</sup>lt;sup>20</sup> Gazette of India, vide S.O. 123(E), dated 14.2.2000 and subsequently amended by the Noise Pollution (Regulation and Control) (Amendment) Rules, 2000 vide S.O. 1046(E), dated 22.11.2000 and by the Noise Pollution (Regulation and Control) (Amendment) Rules, 2002 vide S.O. 1088(E), dated 11.10.2002, under the Environment (Protection) Act, 1986.

Date of	Location/Village	Geographical	Sensitive	Noise Monitoring Result		
Monitoring		Coordinate	Receptors	Leq (Day), dB(A)	Leq. (night), dB(A)	
Worl	Ponk Noigo Lovel (	Cuidolinos 21	Educational			
World Bank - Noise Level Guidelines <sup>21</sup> (Day time (07:00 – 22:00); Night Time (22:00 – 07:00))			Industrial and Commercial	70	70	

Source: LASA Primary Survey Report, 2023

Figure 5-17: Ambient Noise Monitoring Result



Max Leq dB (A) - 46.3; Min Leq. dB(A) - 41.3

Source: LASA Primary Survey Report, 2023

146. Based on the above table and figure, it is clear that the back ground ambient noise level falls within the permissible limit for day and night Time of residential area Category of CPCB. The noise level for the day in both the locations are within the permissible limit for sensitive area zone and the levels for night is slightly above by 1.3 dB(A) in Kasarigaon from the permissible limits of sensitive zone. The monitoring reports and the sampling pictures are placed at Appendix 8.

## 7. Key Physical Aspects

147. Summary of the key physical aspects in the PAI are given in Table 5-18.

Table 5-18: Summary of Key Physical Environmental setting in PAI

Particulars	Key Features in PAI
Elevation and Topography	<ul> <li>The general elevation of the project site varies between 54m - 64m above mean sea level (AMSL). The site is characterized by undulating plain.</li> </ul>
Land Use and Land Cover –	Physiography is characterized primarily by plains

\_

Environmental, Health, and Safety General EHS Guidelines. World Bank Group. 2007. <a href="https://www.ifc.org/wps/wcm/connect/29f5137d-6e17-4660-b1f9-02bf561935e5/Final%2B-%2BGeneral%2BEHS%2BGuidelines.pdf?MOD=AJPERES&CVID=nPtguVM">https://www.ifc.org/wps/wcm/connect/29f5137d-6e17-4660-b1f9-02bf561935e5/Final%2B-%2BGeneral%2BEHS%2BGuidelines.pdf?MOD=AJPERES&CVID=nPtguVM</a>

Particulars	Key Features in PAI
Study Area	LU is predominantly agrarian
	<ul> <li>The climate in the district is moderate during the winter and in summer, it is hot.</li> </ul>
Microclimatic condition	<ul> <li>The maximum temperature is 33 degree Celsius during July and August, a minimum temperature falls up to 10 degrees Celsius in the month of January</li> </ul>
	<ul> <li>Monsoon rain normally begins from the early part of the month of June and heavy rain occurs in the district till the month of October</li> </ul>
	Seismic hazards: Zone-V. Medium Damage Risk Zone in PAI
Geological and Climatic	Surface Water Flooding – High Medium Risk
Risks	Landslides – Low Risk area
	<ul> <li>Storms and cyclones – very low risk area</li> </ul>
General environmental conditions – soils, air quality, noise, water	Parameters are within CPCB standards in general

**Source:** ADB TA Consultant

## E. Biological Setting

# 1. Protected Areas (PA)

148. The State of Assam is a constituent unit of the Eastern Himalayan Biodiversity Region; one of the two biodiversity "Hot Spots" in the country. The climatic condition and wide variety in physical features witnessed in Assam have resulted in a diversity of ecological habitats such as forests, grasslands, wetlands, which harbor and sustain wide ranging floral and faunal species placing.

149. The State of Assam has 5 National Parks (NP), 17 Wildlife Sanctuaries (WLS) and 1 Ramsar wetland site which is also a WLS. There is 21 Key Biodiversity Areas (KBA) and Important Bird Areas (IBA) in the state<sup>22 23</sup>. The details are as follows:

.

<sup>&</sup>lt;sup>22</sup> Key Biodiversity Areas (KBA) are sites contributing significantly to the global persistence of biodiversity in terrestrial, freshwater and marine ecosystems. Sites qualify as global KBAs if they meet one or more of 11 criteria, clustered into five categories: threatened biodiversity; geographically restricted biodiversity; ecological integrity; biological processes; and, irreplaceability. KBAs comprise an "umbrella" set of internationally recognized priority sites for biodiversity that includes Important Bird Areas (IBAs) and Alliance for Zero Extinction (AZE) sites. IBAs are priority sites for bird conservation because they regularly hold significant populations of one or more globally or regionally threatened, endemic or congregatory bird species, or highly representative bird assemblages.

<sup>&</sup>lt;sup>23</sup> WII ENVIS, Govt. of India. 2017. http://wiienvis.nic.in/Database/Key\_Biodiversity\_Areas\_8647.aspx

Table 5-19: Summary of Protected Areas in Assam

SI. No.	Name	National Status <sup>24, 25</sup>	IUCN Protected Area Level/Ramsar Criteria	IBA Criteria 26, 27	КВА	Critical Habitat as a PA
1	Dibru- Saikhowa NP	NP	Not categorized yet but considered as Category II as per IUCN criteria	A1, A2	Yes	Supports CR/EN species
2	Kaziranga NP	NP	Category II (NP) & X (World Heritage Site) as per IUCN criteria <sup>28</sup>	A1, A2, A4i, A4iii	Yes	Fulfils IUCN category II PA criterion
3	Manas NP	NP	Category IV (habitat or species management area) as per IUCN	A1, A2	Yes	Supports CR/EN species
4	Nameri NP	NP	Category IV as per IUCN	A1, A2	Yes	Supports CR/EN & endemic species
5	Orang NP	NP	Category IV as per IUCN	A1, A4ii	Yes	Supports CR/EN and migratory species
6	Amchang WLS	WLS	Not categorized yet but considered as Category IV as per IUCN	A1	Yes	Supports CR/EN species
7	Barail WLS	WLS	Not categorized yet but considered as Category IV as per IUCN	A1, A2, A3	Yes, as part of Barail Range	Supports CR/EN & endemic species
8	Barnadi WLS	WLS	Category IV as per IUCN	A1	Yes	-
9	Bherjan- Borajan- Podumoni WLS	WLS	Not categorized yet but considered as Category IV as per IUCN	A1	Yes	-
10	Burachapori WLS	WLS	Not categorized yet but considered as Category IV as per IUCN	A1, A2	Yes	-
11	Chakrashila WLS	WLS	Not categorized yet but considered as	A1, A4i, A4iii	Yes	-

<sup>&</sup>lt;sup>24</sup> WII ENVIS, Govt. of India. 2023. http://wiienvis.nic.in/Database/wls\_8230.aspx

https://wedocs.unep.org/bitstream/handle/20.500.11822/8084/IUCN\_directory\_South\_Asian\_Protected\_Areas.pdf?sequence=3&isAllowed=y

<sup>&</sup>lt;sup>25</sup> Assam State Biodiversity Board, Govt. of Assam. <a href="https://asbb.assam.gov.in/information-services/protected-area-network">https://asbb.assam.gov.in/information-services/protected-area-network</a>

<sup>&</sup>lt;sup>26</sup> BirdLife International (2022) Country profile: India (<a href="http://datazone.birdlife.org/country/india">http://datazone.birdlife.org/country/india</a>)

<sup>&</sup>lt;sup>27</sup> Rahmani, A.R., Islam, M.Z. and Kasambe, R.M. (2016) Important Bird and Biodiversity Areas in India: Priority Sites for Conservation (Revised and updated). Bombay Natural History Society, Indian Bird Conservation Network, Royal Society for the Protection of Birds and BirdLife International (U.K.). Pp. 1992 + xii

<sup>&</sup>lt;sup>28</sup> IUCN. 1990. IUCN Directory of South Asian Protected Areas. IUCN, Gland, Switzerland and Cambridge, U.K. xxiv + 294 pp.

SI. No.	Name	National Status <sup>24, 25</sup>	IUCN Protected Area Level/Ramsar Criteria	IBA Criteria 26, 27	КВА	Critical Habitat as a PA
			Category IV as per IUCN			
12	Deepor Beel	Ramsar Site	Ramsar Site per criterion 1, 2, 4, 7 & 8. Category IV as per IUCN	A1, A4iii	Yes	Ramsar site. it is a wetland that provides key ecosystem Services/fish breeding ground
13	East Karbi Anglong WLS	WLS	Not categorized yet but considered as Category IV as per IUCN	A1	Yes	-
14	Garampani WLS	WLS	Category IV as per IUCN	A1	Yes	-
15	Hollongapar- Gibbon WLS	WLS	Not categorized yet but considered as Category IV as per IUCN	A1	Yes	Supports CR/EN & endemic species
16	Laokhowa WLS	WLS	Category IV as per IUCN	A1, A2	Yes	Supports CR/EN & endemic species
17	Marat Longri WLS	WLS	Not categorized yet but considered as Category IV as per IUCN	A1	Yes	-
18	Nambor Doigrung WLS	WLS	Not categorized yet but considered as Category IV as per IUCN	A1	Yes	-
19	Nambor WLS	WLS	Not categorized yet but considered as Category IV as per IUCN	A1	Yes	-
20	Pobitora WLS	WLS	Category IV as per IUCN	A1, A2, A4iii	Yes	Supports CR/EN & migratory species
21	Pani-Dihing WLS	WLS	Not categorized yet but considered as Category IV as per IUCN	A1, A4iii	Yes	-
22	Sonai-Rupai WLS	WLS	Category IV as per IUCN	A1	Yes	Supports CR/EN species

CR = Critically Endangered, EN = Endangered, IBA = important bird area, KBA = Key Biodiversity Areas, IUCN = International Union for Conservation of Nature

Source: ADB TA Consultant

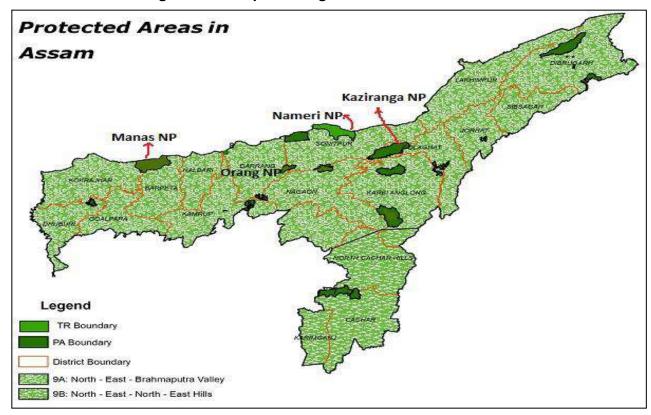


Figure 5-18: Map Showing Protected Areas in Assam

Source: Wildlife Institute of India.

http://wiienvis.nic.in/WriteReadData/UserFiles/image/PAs Map Database/images/assam envis1.jpg

## 2. Areas of Eco-sensitivity / Protected Area / Restricted Area

150. There are 2 notified protected areas (Orang NP and Pobitora WLS) within 10 km of the project intervention areas as provided in table 5-20. The ESZ of Pobitora WLS and Orang NP are yet to be notified and thus a 10km radius from the boundary of the PAs shall be taken as ESZ. Thus, No Objections Certificates/permissions from CWLW/SBWL/NBWL required (see Appendix 17). The Assam Plains is reported to be an Endemic Bird Area (EBA) <sup>29</sup> as per Birdlife International. The subproject area falls under the EBA.

Table 5-20: Protected Areas and KBAs within 10km of the Project Area<sup>30</sup>

Name	PA (Name & Distance - within)			KBA (Name & Distance - within)			
	1-5 km	5-10 km	>10 km	1-5 km	5-10 km	>10 km	
Morigaon	Pobitora WLS (3.22 km as per kml of WLS, shared by CWLW's office)	Orang National Park	Amchang WLS (Actual ESZ is 12.830 km away, as per kml shared by CWLW's office but mentioned within 5-10km as per IBAT)	Pobitora WLS (3.22 km as per kml of WLS, shared by CWLW's office)	Orang National Park	Amchang WLS (Actual ESZ is 12.830 km away, as per kml shared by CWLW's office but mentioned within 5-10km as per IBAT)	

<sup>29</sup> BirdLife International (2023) Endemic Bird Areas factsheet: Assam plains. Downloaded from <a href="http://datazone.birdlife.org/eba/search on 24/05/2023">http://datazone.birdlife.org/eba/search on 24/05/2023</a>. BirdLife Data Zone

<sup>&</sup>lt;sup>30</sup> Generated under licence 5840-42046 from the IBAT on 14 April 2023 (GMT). <u>www.ibat-alliance.org</u> & Assam WL department.

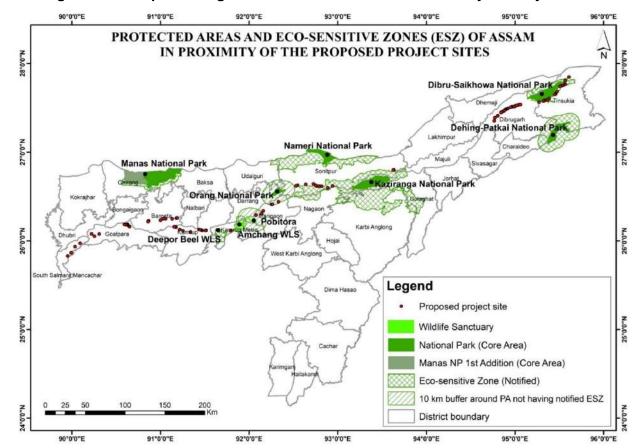


Figure 5-19: Map Showing Protected Areas & ESZs in Proximity To Project Sites

Source: Chief Wildlife Warden Assam through WRD

### 3. Forests

151. The total recorded forest area (RFA) in the State is 26,836 sq km., which is 34.21 % of the total geographical area of Assam. Out of the total RFA, 17,864 sq. km is reserve forest and 8,972 sq. km is unclassed forests. The forest cover of the State is 28,311.51 sq. km., which is 36.09 % of total geographical area excluding the 227.94 sq. km. of scrub forest area. The very dense forest area is 3016.67 sq. km., moderate dense forest is 9991.02 sq. km. and open forest is 15,303.82 sq. km.

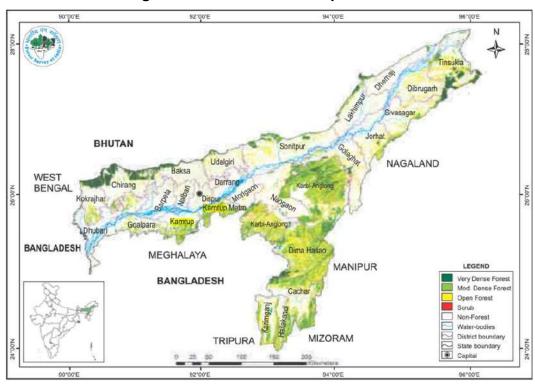


Figure 5-20: Forest Cover Map of Assam

Source: India State of Forest Report, 2021, Forest Survey of India

- 152. The forest in Assam can be described into following types/sub-types<sup>31</sup>:
  - Tropical Wet Evergreen Forests
  - Tropical Semi Evergreen Forests
  - Tropical Moist Deciduous Forests
  - Sub-tropical Broadleaf Hill Forests
  - Sub-tropical Pine Forests
  - Littoral and Swamp Forests
  - Grassland and Savannahs

Table 5-21: Statement of Forest Land in Project Districts

	Coographical Area	Forest Area			
District/State	Geographical Area km²	Total km²	% Total Forest Area in State		
Dibrugarh	3381	758.52	22.43		
Goalpara	1824	404.61	22.18		
Kamrup	3105	966.70	31.13		
Morigaon	1551	176.41	11.37		
Tinsukia	3790	1583.38	41.78		
Assam	78,438	38,311.51	36.09		

Source: India State of Forest Report, 2021, Forest Survey of India

PUBLIC. This information is being disclosed to the public in accordance with ADB's Access to Information Policy.

\_

<sup>&</sup>lt;sup>31</sup> https://environmentandforest.assam.gov.in/information-services/biodiversity-of-assam-0

153. The forest type in Morigaon District primarily comprises of Moist Deciduous Forests which can further be described as sal forests and mixed deciduous forests. Sal forests occupy considerable forest area in the Central and Lower parts of the State. Evergreen and semi evergreen forests are found in the district which consists of several types of trees. These are mainly Sal, Kydia, Udal, Sioa, Bombax, Bahera. The common herbs and shrubs are *Ageratun conyzoides*. Species of circuma, *Cardx beacrispa* etc. are found here.

### 4. Wetlands

154. In Assam, approximately 7% of total land surface is covered by wetlands, but in Morigaon District the percentage is lower. In Morigaon District 3.76% of land surface is covered by Wetlands. Therefore, wetland plays a pivotal role in the land use planning and economy of the district. Total wetland area in the district is 28737 ha that includes 158 small wetlands (<2.25 ha). River / stream occupies 57.65% of wetlands. The other major wetland types are lake/pond (21.3%) and waterlogged (17.08%). There are 96 lake/large ponds/tanks (locally called as Beels ) with 6121 ha area. Important wetlands/beels in the district is Sonai beel which is a cluster of natural lakes namely Nandini, Mer, Sonai, Raumari, Dobarani, and Patiabandha beel. Charan beel & MoriKalong beel are also important wetlands in the district.

**Table 5-22: Area Estimates of Wetlands in Morigaon** 

				Open Wa	ater (Ha.)
Wetland Category	No. of Wetlands	Total Wetland Area (Ha.)	Percentage of wetland area	Post- monsoon Area	Pre- monsoon Area
Inland Wetlands - Na	tural				
Lakes / Ponds	96	6,121	21.30	4,494	879
Ox-bow lakes/Cut-off meanders	16	613	2.13	375	271
High altitude wetlands	-	-	-	-	-
Riverine wetlands	12	357	1.24	305	10
Waterlogged	159	4,907	17.08	4,292	693
River / Stream	21	16,567	57.65	7822	8013
Inland Wetlands - Ma	n-made				
Reservoirs/ Barrages	-	-	-	-	-
Tanks / Ponds	3	14	0.05	14	9
Waterlogged	-	-	-	-	-
Total - Inland	307	28,579	99.45	17,302	9,875
Wetlands (<2.25 ha), mainly Tanks	158	158	0.55	-	-
Total	465	28,737	100.00	17,302	9,875

**Source**: National Wetland Atlas: Assam, SAC/RESA/AFEG/NWIA/ATLAS/18/2010, Space Applications Centre (ISRO), Ahmedabad, India, 174p.

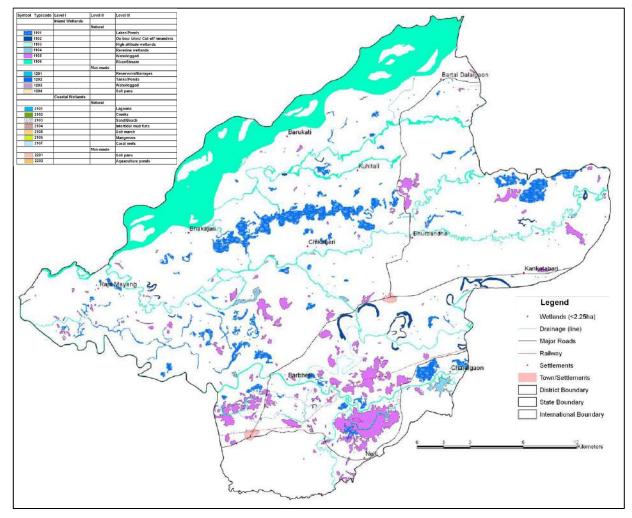


Figure 5-21: Wetland Map of Morigaon

**Source**: National Wetland Atlas: Assam, SAC/RESA/AFEG/NWIA/ATLAS/18/2010, Space Applications Centre (ISRO), Ahmedabad, India, 174p.

### 5. Wetlands around Project Sites

155. There are very few perennial wetlands available near the project area. Sonai beel, which is a cluster of natural lakes namely Nandini, Mer, Sonai, Raumari, Dobarani, and Patiabandha beel and is within approx. 2.780 km - 5.500 km from the subproject interventions. There are also a number of oxbow lakes that are formed due to meandering of the Kalong and Pakariya/Pokoriya and Kalong rivers like Charan beel, MoriKalong etc. These two wetlands/beels are in the outskirts of Morigaon town and approx. 18-20 km away from the subproject's interventions.

### 6. Ecology in Project Area

- 156. The Brahmaputra River has structured the terrestrial and aquatic ecosystem of the floodplain zones. People living in the floodplain of the river depend on the ecological supports of the Brahmaputra River and its monsoon flood. Almost every year, river water inundates the entire low-lying areas of the floodplains and thus rejuvenates the land with natural fertilizer and biodiversity components.
- 157. Favourable geographical location, diversified topography and ideal climatic conditions have made Assam very rich in biodiversity. The vegetation of Assam is primarily of tropical type covering areas of evergreen, semi-evergreen, grasslands, deciduous forests, grasslands and riverside

forests. Some important tree species found in Assam are Hoooong (*Dipterocarpus macrocarpus*), Gurjan (*Dipterocarpus tubinatus*), Mekai (*Shorea assamica*), Kurta (*Palaquium polyanthum*), Nahar (*Mesua ferrea*), Sia-nahar (*Keyea assamica*), Sissoo (*Dalbergia sissoo*), Khair (*Acacia catechu*) etc.

158. The river has created large numbers of wetlands in the floodplain within a range of 10 km distance from the major river system. These wetlands have supported numerous aquatic biodiversity resources including ecologically and commercially important butterflies, moths, fishes, amphibian, reptiles, mammals, birds and economically important aquatic plants, ornamental plants, medicinal plants etc.<sup>32</sup> and created life support systems of the traditional peoples living in the floodplains. The major human dependable biodiversity resources, which have regularly been supported the human livelihood management of the rural folks are supported by the river created wetland ecosystems. These wetlands were formed due to continuous interaction of land and water, so without water sources, no wetland ecosystem would exist in the floodplain zones.

## 7. Methodology of Baseline Data Collection

159. LASA was appointed by FREEMA to conduct biodiversity assessment and collect primary ecology data. LASA carried out the surveys between 18<sup>th</sup> February 2023 to 19<sup>th</sup> February 2023 for Morigaon subproject. The biodiversity assessment report and the primary ecological data collected by LASA is appended in Appendix 7. The study area was 1 km from the project interventions, dividing the study into three zone; Core (project interventions works), Inner Buffer Zone (500 meters from the core) & Outer Buffer Zone (500 meters to 1 km area). Methods adopted for Survey and data collection included:

- 1. Walk Through methods for both floral and faunal surveys
- 2. Transect line methods for both floral and faunal surveys
- 3. Spot methods for avifauna
- 4. Call detection methods for avifauna
- 5. Pug mark of animals on sandy river beds for fauna
- 6. Quadrant analysis for floral species reporting and identification, trees quadrant size (10m X 10m); shrubs and herbs (1m x 1m) were selected
- 7. Fishing point Bamboo Net Traditional Fishing Net (Veshal) Point. Daily fishing point in project villages

To record the species distribution a total of 10 transect lines were laid. The walk-through locations were same, it is recording species sighted beyond transect lines. The location of Spot methods was same as proposed for 15 Quadrants, out of these 15 selected locations species of avifauna are reported in 9 locations (spots).

160. Secondary data like forest working plans for respective forest divisions, publications, similar reports etc. were also used to compile and conform the data.

### 8. Terrestrial & Aquatic Flora

161. Based on the biogeographic classification Zoning Map, the project site falls in Zone 9 – North East and on the biases of Biogeographic province map of India, the project sites fall in 9A- North - East (Brahmaputra Valley). Based on the Division Map of Assam, the project sites fall in central assam division which is characterized by moist deciduous forests. These forests are further described as Sal forests and mixed deciduous forests. In Sal forest, Sal trees grows in association

<sup>&</sup>lt;sup>32</sup> Saikia, P. K. and P. C. Bhattacharjee 1995. Status, and decline of water birds in Brahmaputra Valley, Assam, India. Pp. 20-27, in Verghese, A. S., Sridharand, A. Chakravarty, K. [ED.]. Proceedings: Published by Zafar Futhehaly, Bird Conservation Strategies for the Nineties & Beyond. OSI, OSI Liaison Officer, No. 10. Vishnuchittam, Sirur Park Road, Seshadripuram, Banglore-560020, India., Mani, M. S. 1986. Butterflies of the Himalaya. Oxford & IBH Publishing Co., New Delhi. & Mani, M. S. 1974. Ecology and Biogeography in India. Dr. W. Junk B.V. Publishers, The Hague

- with Lagerstroemia spp. (Jarul, Ajar), Schima Wallichii (Ghugra), Stereospermum personatum (Paruli), Adina cordifolia (Haldu), Artocarpus chama (Sam), Ficus spp. (Bor, Dimoru, Dhupbor, Bot, Athabor, tengabor, Lotadioru, Khongaldimoru), Bischofia javanica (Uriam), Gmelina arborea (Gomari), Michelia champaca (Teeta champa), Terminalia spp. (Hilikha, Bhomora, Bohera). Toona ciliate (Poma) etc.
- 162. Other trees reported in the area are *Adina cordifolia* (Haldu), *Albizia* spp. (Siris, Kolasiris, Koroi, Sau) *Alstonia scholaris* (Satiana), *Artocarpus chama* (Sam), *Careya arborea* (Kumbhi), *Dalbergia* spp. (Sissoo, Medelua), *Ficus* spp. (Bot, Bor, Dimoru), *Lagerstroemia* spp. (Jarul, Ajar), Mallotu species (Senduri), Joral, Dudhlot, etc.
- 163. 49 species of trees are reported within 1 km radius, none of the tree species are endemic to the region, they are common type reported all over the state. The species of trees reported within 1 km study area during floristic survey adopting transect line and walk through methods are Banyan trees (*Ficus benghalensis*), siris (*Albizia lebbeck*), Semal (*Bombax ceiba*), Teak (*Tectona grandis*), Bhamora (*Terminalia belerica*), Sal (*Shorea robusta*), Jack fruit (*Artocarpus heterophyllus*), Gomari (*Gmelina arborea*), Sissu (*Dalbergia sissoo*), Betel nut (*Areca catechu*), Date (Phonix sylvestris), Banana (*Musa* sp.), Mango (*Mangifera indica*), Coconut (*Cocos nucifera*), Peepal (*Ficus religiosa*), Cluster Fig (*Ficus glomerata*), Kadamb (*Anthocephalus cadamba*), Arjun (*terminalia arjuna*), Guava (*Psidium guajava*), Gulmohar (*Delonix regia*), drum stick (*Moringa oleifera*), *Cassia fistula, Erythrina variegate*, Haldu (*Adina cordifolia*), *Alstonia scholaris*, Jamun (*Syzygium cumini*), *Cassia sophera*, *Emblica officinalis*, *Dillenia pentagyna, Lannea grandis*, *Alstonia scholaris*, *Aegle marmelos*, *Albizia stipulate*, *Lannea grandis*, *Albizia stipulate*, *Bambusa balcooa*, *Bambusa tulda*, *Malocanna hamiltonii*, *Dendrocalamus giganteus* etc. Except Teak (*Tectona Grandis*) which is categorized as Endangered (EN) under IUCN Red Data Book, other are common type.
- 164. The species of shrubs and grasses reported Castor (*Ricinus communis*), Lantana (Lantana camara), Datura stramonium, Datura innoxia, Datura metel, Apple of sodem (*Calotropis procera*), bair (*Ziziphus nummularia*), Ficus heterophylla, Aphania rubra, Sida carpinifolia, Abroma augusta, Solanum indicum. Maesa indica. Urena lobata. etc.
- 165. The climber's species reported long the trench and buffer zone are *Stephania harnondifolia* (Tubuki lata), *Zanthoxylum hamiltonianum* (Tej-muri), *Cuscuta reflexa* (Akashi Lata), *Illegeria khasiana* (Kerkeri lata), *Dioscorea hamilttoni* (Bonoria alu), *Smilax macrophylla* (Tikoni boral), *Calamus erectus* (Jati bet), *C. gracilis* (Wahing bet), *C. latifolius* (Motha bet), *Embelia nutans, Bauhinia anguinea*, etc.
- 166. The herbs and grasses reported along the trenches are *Ipomoea carnea* (Behaya), *Parthenium hysterophorus* (Congress grass), *Cynodon dactylon, Eriachne aristidea, Aristida purpurea, Saccharum spontaneum, Tripidium bengalense, Bambusa balcooa, Bambusa cacharensis, Bambusa polymorpha, Arundinella bengalensis* (Spreng.), *Bambusa cacharensis*, *Cyrtococcum patens* var. *latifolium Isachne, Melocalamus indicus, Panicum khasianum* etc.
- 167. The habitat within 25 to 30m of bank protection, embankment work, etc. is a degraded habitat. This was due to annual flooding of the area, bank cutting, loss of young sampling, agricultural practices etc. The core area is dominated by agricultural setup which is human induced. This is followed by scrub land and orchids along the settlements. Due to riverine erosion, the well-established riparian habitat was not noticed in the subproject area.

### Canopy Cover (Core Zone)

168. After flooding as primary succession growth for ferns and grasses are noticed. Quadrant analysis was adopted to record the species and their distribution in impact zone. The dominant Trees reported within the protection work (25 to 30 meters) and within embankment zone are Semal (*Bombax ceiba*), Teak (*Tectona grandis*), Jack fruit (*Artocarpus heterophyllus*), Betel nut (*Areca catechu*), Date (*Phonix sylvestris*), Banana (*Musa sp.*), Coconut (*Cocos nucifera*), Peepal

(Ficus religiosa), Cluster Fig (Ficus glomerata), Kadamb (Anthocephalus cadamba), Arjun (terminalia arjuna), ziziphus mauritiana, Mangifera indica, Moringa oleifera, Gulmohar (Delonix regia), Papaya (Carica papaya), Tad (Borassus flabellifer), Haldu (Adina cordifolia), Ficus glomarata, Zizipus jujube, Cassia tora, Ficus rumphii, Alphania rubrs, Bambusa balcooa, Bambusa tulda, Malocanna hamiltonii, Dendrocalamus giganteus, Cassia sophera, Guava (Psidium guajava) etc. Teak (Tectona grandis) which are not naturally, but planted by the locals as timber trees is an Endangered (EN) species as per IUCN Red Data Book.

#### **Ground Cover**

- 169. The ground cover flora within the core area are shrubs, herbs and grasses. The dominant species of shrubs reported are lantana (*Lantana camara*), Jhar Bair (*Ziziphus nummularis*), caster (*Ricinus communis*), *Calotropis procera, Calotropis gigantea, Pennisetum purpuream, Datura metel, Datura innoxia, Solanum torvum, Solanum indicum, Colocasia esculenta, Rumex dentatus, Clerodendrum infortunatum, Sesbania bispinosa etc.*
- 170. The species of herbs reported within the core zone are *Dentella repens, Eclipta prostat, Mimosa pudica, Bar manmuni, Sida cordiflora, Solanum torvum, Xanthium indicum, Ranunculus cantoniensis, Beria ammanniodes, Hypericum japonicum, hydrocera trifloral, Aeschynomere aspera, Aeschynomere indica, Ludwigia prostrata, Dichrocephala integrifolia, Enhydra fluctuans, Ageratum conyzoides, Alpinia purpurata, Amaranthus viridis, Xanthium strumarium, Corchorus sp., Helotropium indicum, Grangea maderaspatana, Lucas aspera, Sida sp., Tamarix dioeca, Rumex dentatus, Nicotiana plumbeginifolia, Phyla nodiflora etc.*
- 171. The species of grasses reported covering the ground are mainly weeds, they are Parthenium hysterophorus, Cyperus cephalotes, Cyprus difformis, Cyprus diffuses, Cyprus haspana, Brachiaria mutica, Echinochloa stagnina, Eragrostia atrovirens, Paspalum scropiclatum, Phragmites karkar, Saeciolepis interrupta, Saccharum sponteneum etc.
- 172. The tall grasses reported within the core zone in fragmented cluster form, covering the ground were *Phragmites* sp., *Bambusa balcooa*, Bambusa *tulda*, *Malocanna bacciferra*, *Dendrocalamus hamiltonii*, *Dendrocalamus giganteus*, *Plectomia assamica and Plectomia bractealis etc.*

## Invasive Floral Species

173. The non-native species (Invasive species) reported form the study area is *Parthenium hysterophorus*, *Mikania*, *Lantana camara*, *Mimosa invisa*, *Mikania micrantha*, *Chromolaena odorata*, *Ipomoea carnea*, *Calotropis gigantea*, *Datura metel*, *Dysophylla auricularia etc*. The dominant species reported is Lantana and congress grass. They are cosmopolitan in distribution. These species are reported in core zone in scrub land, orchids in the study area. In the marshy area and water ponds dominant invasive hydrophytes reported are *Eichhornia crassipes*, *Echinochloa colona*, *Eichhornea crassipes*, *Echinochloa cruspavonis*, *Ipomoea carnea*, *Pistia stratiotes*, *Salvinia molesta*, *Lemna minor* etc. which are infesting all the water bodies. These are dominant species reported in all water bodies in project area.

Figure 5-22: Photographs of Some Floral Species in the Subproject Area









Sida sp.

Tamarix dioeca

Source: ADB TA Consultant

## Aquatic Flora

174. Brahmaputra river is famous for its riparian habitat, which keeps on changing due to high current in water and annual flooding during monsoon. There exists no well-established riparian habitat in the subproject area primarily due to erosion of a large portion of the bank, annually. Walk through and transect methods were adopted to record the hydrophytes reported within the core zone. The riverine sandbars formed in the Brahmaputra bank were also surveyed to study the establishment of grass land and for herbaceous habitats. Most of the Sandbars are clearly visible from the river bank which is 4 to 6 meters below bank line. The hydrophytes species reported during survey were elephant grass (Pennisetum purpureum), Phragmites karkar, Ipometa aquatica, Ipomea carnea, Eichhornia crassipes, Sagittaria sagittifolia, Colocasia alocasia, etc.

### Sandbars & Sandy River beds vegetative Cover

175. The floristic survey on the sandbars within Brahmaputra River Bank has been carried out. This was done to establish of growth of grasses, which can be habitat for migratory water fowls during winter seasons. These sandbars are mostly under cultivation of vegetables like gourd, brinjal, Miaze, mustards and fruits like water melons and musk melons are noted. Grasses like *Ipomoea carnea* (Behaya), *Parthenium hysterophorus* (Congress grass), *Cynodon dactylon, Eriachne aristidea, Aristida purpurea, Indicus panicum, khasianum Munro, Aristida fusca, Isachne albeus, Panicum brevifolium*, etc. are noticed. No tall grasses which can be habitats for aquatic avifauna are reported.

### 9. Terrestrial & Aquatic Fauna

#### **Butterflies**

176. Assam has rich floral diversity. This result in large varieties of butterflies. Large number of butterflies were reported during primary survey within the core zone and from buffer zone. Spot methods, walk through and transect methods were adopted to record the butterflies in study. 13 species off butterflies were reported. 3 species of butterflies are reported from core zone and 10 species are reported in buffer zone. The most commonly reported butterflies are Indian Cabbage White, Lemon Pansy and Small Grass Yellow. Table below gives the list of butterflies reported in study area.

Table 5-23: List of Butterflies Reported During Primary Survey in Morigaon Subproject

SI. No.	Common Name	Scientific Name	IUCN Red Data Book	IWPA -1972
1	Angled Castor	Ariadne ariadne	DD	-
2	Common Castor	Ariadne merione	DD	-
3	Common emigrant	Catopsilia Pomona	NE	-
4	Common grass yellow	Eurema hecabe	LC	-
5	Common sergeant	Athyma perius	LC	-
6	Common tiger	Danaus genutia	LC	Schedule I
7	Indian cabbage white	Pieris canidia	DD	Schedule I
8	Grey pansy	Junonia atlites	LC	-
9	Lemon pansy	Junonia lemonias	LC	-
10	Lime butterfly	Papilio demoleus	DD	-
11	Lesser gull	Cepora nadina	DD	-
12	Plain tiger	Danaus chrysippus	LC	Schedule I
13	Small grass yellow	Eurema brigitta	LC	-

Source: LASA Biodiversity Assessment & Ecology Survey Report, 2023

# **Amphibians**

177. The species of amphibian reported form the study area are *Duttaphrynus melanostictus*, *Polypedates teraiensis*, *Philautu ssp.*, *Hoplobatrachus tigerinus*, *Euphlyctis cyanophlyctis*, *Hylarana nigrovittata* etc. None of the Amphibian species reported falls under IUCN Red List.

# Reptiles

178. No reptilian species were noticed during primary survey. Based on interaction with locals 8 reptilian species were reported from during survey. The species reported from the area are Rat snake, Cobra, Common Green whip snake, Monitor Lizard, Gecko Oriented, Garden Lizard and Buff striped Keelback. They are mostly reported from the field and densely grown shrubs. All the reptiles reported in the study area are rated Least Concern by IUCN Red Data Book.

#### **Fishes**

179. 15 species reported from the study area in Brahmaputra River and from marshy area are Cirrhinus mrigala, Cirrhinus reba, Labeo bata, Labeo calbasu, Labeo rohita, L. gonius, Mystus bleeker, Mystus. tengra, Wallago attu, Channa bleeheri, Channa marulius, Channa. punctata etc. These are sold in local markets. Barilius barila & Puntius sp. were noted in the project area. Fishes like Wallago attu, Schistura reticulofasciata, Devario assamensis and Bagarius bagarius (VU) has been listed under vulnerable Category of IUCN Red Data Book. however, no presence of the these species were reported during the study conducted by LASA.

### Avifauna

- 180. Assam is one of the "endemic bird areas" in the world. With 950 bird species the State is home to 53.5% of the bird species found in the Indian Sub-Continent, 17 species of birds are endemic to Assam. 45 species of birds from Assam are listed in the Indian Red Data Book. To establish the presence of birds in study area. Various survey methods like spot count, walk through, transect, call detection methods were adopted.
- 181. Based on primary survey and secondary source in the project area about 27 bird species are reported from the study area. The total population avifauna reported are 282 in number within 1 km radius buffer. Based on the log book, it has been reported that 96 numbers of birds are recorded in transect methods, 82 number of birds by walk through method, 6 number of birds through secondary source and 95 numbers by spot methods.

182. Out of the 27 species of birds reported, Turtle Dove (Streptopelia turtur) falls under Vulnerable (VU) and Greater adjutant (Leptoptilos dubius) is an Endangered (EN) species. The other species falls under Least Concern (LC) as per IUCN Red Data Book. The Greater adjutant was reported to be an occasional visitor by villagers in the project area. The bird wasn't sighted during the survey. All the species are listed under Schedule -IV as per the schedule to the Wildlife (Protection), Act - 1972. Table 5-24 provides details of avifauna reported from the study area.

Table 5-24: List of Avifauna Reported in Morigaon Subproject

SI. No.	Common Name	Scientific Name	Reported	IUCN Red List	WPA- 72
1	Alexandrine Parakeet	Psittacula eupatria	Sighted	NT	Sch-IV
2	Black Drongo	Dicrurus macrocercus	Sighted	LC	Sch-IV
3	Common Hoopoe	Upupa epops	Sighted	LC	Sch-IV
4	Common Iora	Aegithina tiphia	Sighted	LC	Sch-IV
5	Common Myna	Acridotheres tristis	Sighted	LC	Sch-IV
6	Common Woodshrike	Tephrodornis pondicerianus	Sighted	LC	Sch-IV
7	Greater Adjutant	Leptoptilos dubius	Reported by villagers	EN	-
8	Green Bee Eater	Merops orientalis	Sighted	LC	Sch-IV
9	Green Imperial Pigeon	Ducula aenea	Sighted	LC	Sch-IV
10	Hill Myna	Gracula religiosa	locals	LC	Sch-IV
11	House Crow	Corvus splendens	Sighted	LC	Sch-V
12	House Sparrow	Passer domesticus	Sighted	LC	Sch-IV
13	Indian Black Headed Oriole	Oriolus xanthornus	Spot Methods	LC	-
14	Indian Cuckoo	Cuculus Micropterus	Noise	LC	Sch-IV
15	Jungle Myna	Acridotheres fuscatus	Sighted	LC	Sch-IV
16	Pariah Kite	Milvus migrans	Sighted	LC	Sch-IV
17	Pied Myna	Gracupica contra	Sighted	LC	Sch-IV
18	Pond Heron	Ardeola grayii	Sighted	LC	Sch-IV
19	Red Jungle Flow	Gallus gallus	Sighted	LC	Sch- IV
20	Red Vented Bulbul	Pycnonotus cafer	Sighted	LC	Sch-IV
21	Red Wattled Lapwing	Vanellus indicus	Calls	LC	Sch-IV
22	Red Whiskered Bulbul	Pycnonotus jocosus	Sighted	LC	Sch-IV
23	Rose Ringed Parakeet	Psittacula krameria	Sighted	LC	Sch-IV
24	Spotted Dove	Spilopelia chinensis	Sighted	LC	Sch-IV
25	Turtle Dove	Streptopelia turtur	Sighted	VU	-
26	White Throated Kingfisher	Halcyon smyrnensis	Sighted	LC	Sch-IV
27	Woodpecker	Chrysocolaptes lucidus	Sighted	LC	Sch-IV

LC - Least Concern; VU - vulnerable, NT- Near Threatened; WPA - Wildlife (Protection), Act - 1972

Source: LASA Biodiversity Assessment & Ecology Survey Report, 2023

## Terrestrial Mammals

183. As per the primary surveys conducted by LASA, the project area does not harbor rich mammalian habits. The project site within 1 km study area has agrarian habitats. Pobitora WLS & Orang NP are reported approximately 3.22 km & within 5-10 km respectively from the subproject

intervention areas. Based on interaction with farmers and locals, the species reported in the study area are Jungle cat (*Felis chaus*), Elephant (*Elephus maximus*), Leopard cat (*Felis bengalensis*), Wild pig (*Sus scrofa*), Small Indian civet (*Viverricula Indica*), Indian Fox (*Vulpes bangalensis*), Smooth Indian Otter (*Lutra perspicillata*) -VU, Rhesus macaque (*Macaca mulatta*), Mangoose (*Herpestes javanicus*) and Indian barking deer (*Munitiacus muntjac*). All the species are categorized under Least Concern, except elephant – which is an Endangered species as per IUCN Red Data Book. Elephants are reported occasionally in study area in search of food and no notified corridors are reported. Wild pigs also occasionally raid the crops & no habitats are reported.

## **Aquatic Mammals**

- 184. As per primary survey and secondary information, the aquatic mammalian species reported within 1 km radius are Smooth Indian Otter (*Lutra perspicillata*) which is listed as Vulnerable (VU) and Ganges River Dolphin (*Platanista gangetica*) listed as endangered under IUCN Red Data Book. The Ganges River Dolphin (*Platanista gangetica*) and has been reported within 1 km radius.
- 185. The survey was conducted from morning 7.15 AM to 6.35 PM in the subproject area following a combination of point survey method (standing at one fixed location for an hour) and walk through survey methods along the river course in the subproject locations, to record Dolphins. The survey was conducted during lean period and depth of river water near project sites were less. No Dolphins were sighted during the primary survey. Distributions of Dolphins in project area is highlighted in table 5-25. The finding is mainly based on the interaction with locals and fisherman. In most of the project sites due to shallow depth, dolphins are not reported. During monsoon when Brahmaputra River gets flooded, dolphins are reported in some section of the subproject areas.

Table 5-25: Distribution of Dolphins in Study Area

CI No	Drainat	LAC Dolph Within 100m		olphins Distribution	
SI. No.	Project			Beyond 100m to 1 km	
1	Gagalmari – Garubandha	Jagiroad (Mayong)	-	+	
2	Baralmari	Laharighat	-	-	
3	Mikirgaon	Laharighat	-	©	

Symbol: - Not Reported; + Reported; ©Reported during monsoon

Source: LASA Biodiversity Assessment & Ecology Survey Report, 2023

186. Based on Assam Inland Water Transport Project, Dolphin Study Report (AIWTPDS) 2019. The Dolphins population in the project area based on AIWTPSs report is given in Table 5-26.

Table 5-26: Dolphins Population sighted in the Dry Season near Project Area

SI. No.	Location Name	No. of Dolphins Sighted
1	Neamati to Aphalamukh Ghat (Near Aphalamukh Ghat)	4
2	Lachit Ghat to Umananda (Near Umananda Ghat)	4
	Total Population	8

Source: AIWTPS, 2019 Report

Table 5-27: Abundance of dolphin in Brahmaputra mainstream in Project Area

	SI. No.	Distribution	Length (km)	Best estimate
Ī	1	Tezpur to Guwahati	153	24
	Total		153	24

**Source:** Wakid, A. & Braulik, G. (2009): Protection of endangered Gangetic dolphin in Brahmaputra River, Assam, India. Final report to IUCN-Sir Peter Scott Fund. Pp 44.

## > River Dolphin and its Behavior Patterns

187. Gangetic River Dolphins<sup>33</sup> prefers deep waters, in and around the confluence of two or more rivers.<sup>34</sup> The confluence of Brahmaputra River and Pokori River is at a distance of 3.410 km from the subproject intervention in Gagalmari - Garubandha section. River dolphins are reported within 100m – 1 km in the Gagalmari - Garubandha and Mikirgaon stretches as per the report of LASA. Thus, these species shall not be impacted as there are no confluences of rivers in the subproject area and the works are within 30m from the bank. These works furthermore shall be taken up in the dry season.

Legend

Reported During Monsoon Beyond 100 m

Reported Beyond 100 m

Mikirgaon-Kathani-Tengamari

Balidurga-Kuptimari-Bhuragaon-Baladmari

Gagalmari-Garubandrha

Figure 5-23: Map depicting Dolphins Presence within Project Components Study Area

Source: LASA Biodiversity Assessment & Ecology Survey Report, 2023

# 10. Migratory Route of Fauna

188. There is no mammalian wildlife migratory route in the subproject area. The entire Assam falls under Central Asian Flyway & East Asian – Australian flyways. Thus, there are many migratory bird species that migrates through the project areas.

<sup>&</sup>lt;sup>33</sup> The Gangetic Dolphin (*Platanista gangetica*), an extremely docile and graceful creature is an endemic species of the Ganges, Meghna, and Brahmaputra River systems in India, Nepal, and Bangladesh. Commonly known as 'Shihu' in Assam, the Gangetic Dolphins are among the four freshwater Dolphins found in the world - the others are Irrawaddy dolphin in the Irrawaddy, Mekong & Mahakam Rivers in Myanmar, Cambodia; and Indonesia respectively, the Bhulan of the Indus in India & Pakistan and Boto of the river Amazon (2 genus) in Latin America. The Baiji has been declared as functionally extinct. The presence of river dolphin in a river system signifies a healthy ecosystem. Since the river dolphin is at the apex of the aquatic food chain, its presence in adequate numbers symbolizes greater bio diversity in the river system. IUCN declared river dolphins as endangered in 1996, following which the Ganges River dolphin has been included in the Schedule - I of the Indian Wildlife Protection Act, 1972.

<sup>34</sup> Assam Inland Water Transport Project, Dolphin Study Report 2019

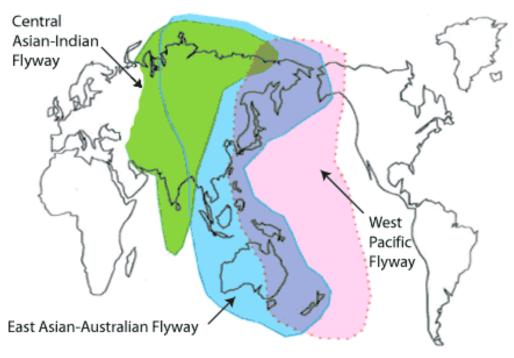


Figure 5-24: Asian Migratory Bird Flyways

**Source:** Wikipedia. <a href="https://en.wikipedia.org/wiki/East\_Asian%E2%80%93Australasian\_Flyway/media/File:Central\_Asian\_Flyway\_Map.png">https://en.wikipedia.org/wiki/East\_Asian%E2%80%93Australasian\_Flyway/media/File:Central\_Asian\_Flyway\_Map.png</a>

189. The migratory fish species like Hilsa and Anguilla, which have been encountered show anadromous and catadromous migratory behavior, respectively, migrating through the main channel of the river to the deeper zones of the river.<sup>35</sup> Therefore, the proposed project interventions will not have adverse effects on the migratory route. Other fish species like *Crossocheilius* sp. and *Tor* sp. show only local migration from upper to lower reaches of the river.

190. However, river Dolphins have developed a unique side swimming behavior which is an adaptation to help them navigate through shallow waters, <sup>36</sup> thus, it may be likely that the Dolphins can occasionally venture within 30m of the riverbanks. No major impacts are envisaged, if the river Dolphins enter the secondary channels close to the riverbanks during construction stage. The impacts that are probable are accidental hitting of the Dolphins by the barges carrying materials for the subproject and the Dolphins being stuck in the shallow waters. However, the Dolphins have capacity of echolocation as validated by Herald, E. S., et al and hence the probability of the Dolphins getting accidentally hit by the barges is unlikely. Similarly, the probability of Dolphins getting stuck in the shallow water near the banks is also less.

#### 11. IBAT Screening Assessment

191. As per information made available from IBAT <sup>37</sup>, there are 110 IUCN red listed species within 50 km radius of the project area. These includes 14 CR (1 floral, 7 avian, 5 reptilian and 1 mammalian species), 35 EN (1 floral, 1 Arthropoda, 9 reptilian, 2 Pisces, 9 avian and 13 mammalian species) and 61 VU species (4 floral, 1 Arthropoda, 9 reptilian, 6 Pisces, 23 avian and 18

<sup>&</sup>lt;sup>35</sup> ADB. India: AIFRERMIP Project 2, IEE Report (Palasbari Subproject— Palasbari and Gumi Reach, Kamrup District). May 2018

<sup>&</sup>lt;sup>36</sup> Herald, E. S., Brownell, J. R. L., Frye, F. L., Morris, E. J., Evans, W., E., & Scott, A. B. (1969). Blind river Dolphin: first side-swimming cetacean. Science, 166, 1408-1410.

<sup>&</sup>lt;sup>37</sup> IBAT Proximity Report. Generated under licence 5840-42046 from the Integrated Biodiversity Assessment Tool on 14 April 2023 (GMT). www.ibat-alliance.org

mammalian species). As per the IBAT screening, 3 KBAs Pobitora WLS, Orang NP and Amchang Hills WLS are within 10 km radius of the subproject area. The Pobitora WLS is within 3.22 km of the subproject area, as per kml file shared by Principal Conservator of Forest (PCCF, Wildlife) and Chief Wildlife Warden (CWLW), Assam, Govt. of Assam (the letter is annexed in Appendix 11). The notified Ecological Sensitive Zone (ESZ) of Amchang WLS's is at a distance of 12.830 km (as per the kml file shared by WL department while Orang NP is within 5-10km radius. The screening map of the PA though doesn't mention any of these 3 PAs.

Table 5-28: Summary of Endangered Species in Study Area from IBAT Report

SI. No	Common Name	Scientific Name	IUCN Status	Reported Area	Habitat
1	Ganges river dolphin	Platanista gangetica	EN	Outer Buffer	Aquatic
2	Devil Catfish	Bagarius bagarius	VU	Outer Buffer	Aquatic
3	Boal	Wallago attu	VU	Outer Buffer	Aquatic
4	Manipur Brush Quail	Perdicula manipurensis	EN	Inner and Outer Buffer	Terrestrial
5	Great Adjutants	Leptoptilos dubius	EN	Outer Buffer	Terrestrial Fresh water
6	Swamp Grass-babbler	Laticilla cinerascens	EN	Outer Buffer	Terrestrial \Aquatic
7	Common Pochard	Aythya farina	VU	Outer Buffer	Fresh Water
8	King Cobra	Ophiophagus hannah	VU	Outer Buffer	Terrestrial
9	Yellow Monitor	Varanus falvescens	EN	Outer Buffer	Terrestrial
10	Samba	Rusa unicolour	VU	Outer Buffer	Terrestrial
11	Hispid Hare	Caprolagus hispidus	EN	Outer Buffer	Terrestrial
12	Chinese Pangolin	Manis pentadactyla	CR	Outer Buffer	Terrestrial
13	Fishing Cat	Prionailurus viverrinus	VU	Outer Buffer	Terrestrial

**Note:** Buffer Zone / Area: Boundary of Right of Way of Project up to 1 km; Inner Buffer Zone / Area: Boundary of Right of Way of Project up to 500m; Outer Buffer Zone / Area: Area between 500m to 1 km

Source: LASA Biodiversity Assessment & Ecology Survey Report, 2023 & IBAT Proximity Report

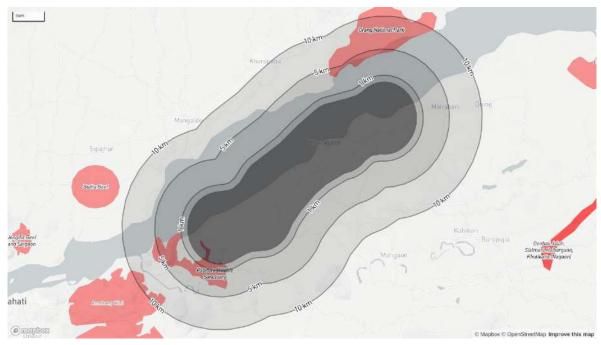


Figure 5-25: IBAT Screening Map of Key Biodiversity Areas in Project Area

**Source**: IBAT Proximity Report. Generated under licence 5840-42046 from the Integrated Biodiversity Assessment Tool on 14 April 2023 (GMT). <a href="https://www.ibat-alliance.org">www.ibat-alliance.org</a>

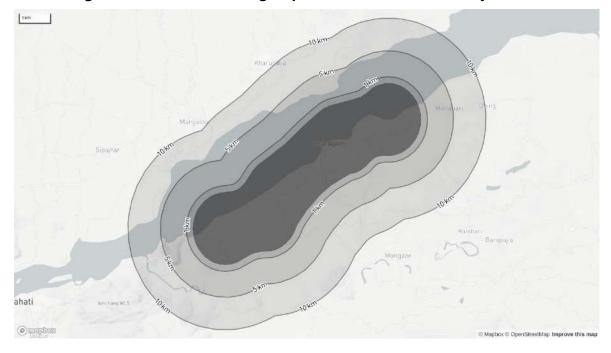


Figure 5-26: IBAT Screening Map of Protected Areas in Project Area

**Source**: IBAT Proximity Report. Generated under licence 5840-42046 from the Integrated Biodiversity Assessment Tool on 14 April 2023 (GMT). <a href="https://www.ibat-alliance.org">www.ibat-alliance.org</a>

## 12. Critical Habitat (CH) Assessment

The area of analysis (i.e., 1 km) for critical habitat assessment has been taken up for all 192. subprojects. In addition to the protected areas and IBA, considering International Finance Corporation (IFC) Performance Standard 6 thresholds, it is determined presence of Ganges River Dolphin (an IUCN endangered species) may trigger critical habitat. The primary surveys were carried out summer period (March - April 2023), and couldn't sight any Ganges River Dolphin in the subproject areas. The presence of this species was noted through secondary data sources (i.e. consultations with locals and fishermen). The secondary data doesn't conclusively establish the presence of ≥ 0.5% of the global population AND ≥ 5 reproductive units of the Dolphins in the subproject areas (Criteria 1a and 1c for critical habitat, IFC). The project is in a highly modified area, where anthropogenic activities are found around the riverbanks such as fishing, agriculture, tea gardens and settlements. There may be potential impact to Ganges River Dolphins due to transport of materials for the works through barges. However, construction works will be done during dry season when dolphins are in the deep channels and not nearby river banks. On the other hand, subproject is critical habitat due to fishing activities of local people - areas having biodiversity of significant social, economic, or cultural importance to local communities. The Dibrugarh subproject also triggers possible critical habitat due to proximity to Dibru-Saikhowa National park. ADB SPS, 2009 requires no net loss of biodiversity for a critical habitat area. The project will demonstrate measures on the lesser impacts to biodiversity through Nature-based solutions (NbS) such as bioengineering techniques of planting reeds along embankment slopes. A Biodiversity Action Plan (BAP) was prepared to provide actions in managing risks against wildlife in the area (see BAP in CH Assessment/Appendix 15). It is also proposed that PISC shall be conducting a detailed biodiversity and ecology survey and assessment for the entire project area (encompassing the four subproject areas) during the project implementation period. The data collected from the surveys will further bolster the population census data of the Ganges River Dolphin. The PISC and PMU shall subsequently include the results and any revisions of the BAP to update IEE and submitted to ADB for necessary actions for disclosure.

Table 5-29: Summary of Species Assessment to trigger Critical Habitat in Subproject Area

SI. No.	Species	Assessment	Reamrks
1	Platanista gangetica (Ganges River Dolphin) - EN	Possible to trigger CH, however no enough data to prove Criterion 1a (Areas that support globally important concentrations of an IUCN Red-listed EN or CR species (≥0.5% of the global population AND ≥ 5 reproductive units GN16 of a CR or EN species) and 1c (areas containing important concentrations of a nationally or regionally listed EN or CR species)	Direct reporting by consultees within 100m - 1km from the project intervention areas and data from Assam Inland Water Transport Development Society

CH = critical habitat, CR = Critically Endangered, EN = Endangered, NE = not evaluated, PAI = project area of influence, VU = vulnerable, WLS = wildlife sanctuary

Source: ADB TA Consultant

**Table 5-30: Summary of Critical Habitat Assessment** 

Critical Habitat Trigger	Thresholds Adopted	Trigger Present	Applicable Subproject
Areas with high biodiversity value, including habitat required for the survival of critically endangered or endangered species	(a) Areas that support globally important concentrations of an IUCN Red-listed EN or CR species (≥ 0.5% of the global	(a) There are presence in the AOA. Possible critical habitat for 1 species	(a) All subprojects

Critical Habitat Trigger	Thresholds Adopted	Trigger Present	Applicable Subproject
	population AND ≥ 5 reproductive units). (b) Areas that support globally important concentrations of an IUCN Red-listed Vulnerable (VU) species, the loss of	(Ganges River Dolphin - EN). (b) No	(b) None
	which would result in the change of the IUCN Red List status to EN or CR and meet the thresholds in (a).  (c) As appropriate, areas containing important concentrations of a nationally or regionally listed EN or CR species	(c) No	(c) None
Areas having special significance for endemic or restricted-range species	Areas that regularly hold ≥10% of the global population size AND ≥10 reproductive units of a species.	No	None
Sites that are critical for the survival of migratory species  Areas supporting globally significant concentrations or numbers of individuals of congregatory species	<ul> <li>(a) Areas known to sustain, on a cyclical or otherwise regular basis, ≥ 1 percent of the global population of a migratory or congregatory species at any point of the species' lifecycle.</li> <li>(b) Areas that predictably support ≥10 percent of the global population of a species during periods of environmental stress.</li> </ul>	<ul><li>(a) No sufficient data hence inconclusive</li><li>(b) No sufficient data hence inconclusive</li></ul>	(a) None (b) None
Areas with unique assemblages of species or that are associated with key evolutionary processes or provide key ecosystem services		No	None

Critical Habitat Trigger	Thresholds Adopted	Trigger Present	Applicable Subproject
Areas having biodiversity of significant social, economic, or cultural importance to local communities		Yes, due to fishing activities for local people	All Subprojects
Areas either legally protected or officially proposed for protection.	Such as areas that meet the criteria of the World Conservation Union classification, the Ramsar List of Wetlands of International Importance, and the United Nations Educational, Scientific, and Cultural Organization's world natural heritage sites.	Possible critical habitat due to proximity to Dibru- Saikhowa National park	Dibrugarh only

CR = Critically Endangered, EN = Endangered, IUCN = International Union for Conservation of Nature, PAI = project area of influence, VU = vulnerable

**Source**: ADB TA Consultant

193. Out of the 7 CR, EN & VU floral species, none was found to trigger CHA at present, based on the report of LASA and other secondary sources. Critical habitat is likely due to Ganges River Dolphin (EN) and possible critical habitats for Black Softshell Turtle (CR), *Bagarius bagarius* (VU), Swamp grass babbler, Marsh Babbler, Greater & Lesser Adjutants (all VU). The presence of Pobitora WLS and Orang NP may possibly trigger CH as these are areas having special significance for endemic or restricted-range species, however distant to the target sites.

# 13. Key Biological Aspects

194. Summary of the key biological aspects in the PAI are given in Table 5-31.

Table 5-31: Summary of Biological Setting of the PAI

Particular	Key Features in PAI
Habitat type	Modified/natural degraded habitat
Protected Areas in 10 km	<ul> <li>Pobitora WLS within 3.22 km of the subproject area</li> <li>Orang NP is 5-10 km radius from the subproject areas, as per IBAT</li> <li>ESZ of Amchang WLS is at a distance of 12.830 km from the</li> </ul>
	subproject area
Key biodiversity area and	<ul> <li>Pobitora WLS which is a category IV PA (IUCN) and an IBA &amp; KBA within 3.22 km from the subproject area</li> <li>Orang NP is 5-10 km radius from the subproject areas, as per IBAT</li> </ul>
IBA in 10km	<ul> <li>ESZ of Amchang WLS is at a distance of 12.830 km from the subproject area</li> </ul>
Forest land	None within project area
Wetlands	None within project area
Surface water bodies	<ul> <li>Other than the Brahmaputra River, there are some ponds within PAI of subproject</li> </ul>
Trees to be lost	<ul> <li>Yet to be finalized, shall be finalized during pre-construction stage and IEE shall be accordingly updated</li> </ul>
Critical habitat	The subproject is critical habitat due to having biodiversity of significant social, economic, or cultural importance to local communities, particularly due to fishing activities in the target sites.

Particular	Key Features in PAI	
	See Appendix 15 for CH Assessment	

AOA = area of analysis, ESZ = ecologically sensitive zone, IBA = important bird area, KBA = Key Biodiversity Areas, NP = National Park, PAI = project area of influence, WLS = wildlife sanctuary

**Source**: ADB TA Consultant

## F. Socio-Economic Settings

195. Morigaon District is an administrative district in the state of Assam in India. In the 17<sup>th</sup> century Morigaon was established as a village (gaon=village) by a prince from Darrang town on the east of the Mori Kolang (a beel/tank). The Mori Kolang beel is an ox bow lake formed due to the meandering of River Kolong (Mori=dead and Kolong=river Kolong). On the 29<sup>th</sup> September 1989, Morigaon District was created from Nagaon.

# 1. Administrative Set Up

196. The population of Assam consist of tribal ethnic groups (Bodo, Karbi, Rabha, Mishing, Dimasa), and linguistic groups such as Assamese, Bengali, Hindi speakers and Nepali. The population of the Brahmaputra Valley is 27,580,977 according to the 2011 census report <sup>38</sup>. Assamese is the official language of the Brahmaputra Valley and is spoken by 15.1 million people comprising 55.65% of the valley population. Bengali is spoken by 6.09 million people representing 22.1% of the valley, Hindi is spoken by 2.1 million comprising 7.61% of the region, Bodo is spoken by 1.41 million comprising 5.13% of the valley's population and 2.88 million people speak various indigenous tribal languages of Assam, such as Santali, Karbi, Lalung, Hmar, Deori, Rabha, Mishing, Koch, Rajbangshi, Sadri, Garo, Dimasa, Gondi, Savara, Gorkha, Halam, Rengma, Ao and Motak.

197. Morigaon is a district in the Assam State of India. Total area of Morigaon is 1,551 km². The Morigaon District has one sub division which the sadar subdivision Morigaon. The subdivision is further divided in to 5 Revenue Circles for administrative purposes viz. Bhuragaon, Laharighat, Marigaon, Mayong, & Mikirbheta. The district has 7 Community Development (CD) Blocks namely Mayang, Laharighat, Mairabari (Part), Bhurbandha, Kapili (Part), Batadraba (Part) & Dulongghat (Part). There are 632 villages in Morigaon District. The district has a population density of 617 inhabitants per square kilometer.

### 2. Demographics

198. According to the 2011 census <sup>39</sup> Morigaon District has a population of 9,57,423 of which 4,86,651 are males and 4,70,772 females. The total children population between 0–6 years of age is 1,63,819. Morigaon has a sex ratio of 968 females for every 1000 males. Scheduled Castes and Scheduled Tribes make up 12.31% and 14.29% of the population,, respectively. Average literacy rate of Morigaon in 2011 were 56.39%, male and female literacy were 59.53% and 53.15%,, respectively. Total literate in Morigaon District were 5,39,902 of which male and female were 2,89,698 and 2,50,204, respectively.

199. Out of the total Morigaon population for 2011 census, 7.66 percent lives in urban regions of district. In total 73,298 people lives in urban areas of which males are 37,528 and females are 35,770. Sex Ratio in urban region of Morigaon District is 953 as per 2011 census data. Similarly, child sex ratio in Morigaon District was 937 in 2011 census. Child population (0-6) in urban region

<sup>&</sup>lt;sup>38</sup> The Census of India is yet to publish the provisional and final reports for the census in 2022. Thus the official census records of 2011 were relied upon.

<sup>&</sup>lt;sup>39</sup> Office of the Registrar General & Census Commissioner, India. Ministry of Home Affairs, Govt. of India. https://censusindia.gov.in/census.website/data/data-visualizations/PopulationSearch\_PCA\_Indicators

was 8.703 of which males and females were 4,493 and 4,210, respectively. This child population in urban areas of Morigaon District is 11.87% of total urban population in Morigaon District. Average literacy rate in urban areas of Morigaon District as per census 2011 is 74.18 % of which males and females are 77.53% and 70.67%, respectively. In actual number 54,372 people are literate in urban region of which males and females are 29,095 and 25,277, respectively.

200. As per 2011 census, 92.34% population of Morigaon District lives in rural areas. The total Morigaon District population living in rural areas is 8,84,125 of which males and females are 4,49,123 and 4,35,002, respectively. In rural areas of Morigaon District, sex ratio is 969 females per 1000 males. If child sex ratio data of rural areas of Morigaon District is considered, figure is 957 girls per 1000 boys. Child population in the age 0-6 is 1,55,116 in rural areas of which males were 79,253 and females were 75,863. The child population comprises 17.54% of total rural population of Morigaon District. Literacy rate in rural areas of Morigaon District is 54.92% as per census data 2011. Gender wise, male and female literacy stood at 58.03 & 51.79 percent, respectively. In total, 4,85,530 people were literate of which males and females were 2,60,603 and 2,24,927, respectively.

SI. Total Male **Female** Sex Villages **Population** Households No. **Population** Population Ratio Pambori Kathani Bagalipara Mohmari Pathar Tengaguri Kachari Gaon Borhollow kanda 2 No Borkur Balidunga Kupatimari Bhuragaon Rev. Town Dighaliati Baramari Pam Baramari Gaon Pabakhati Garubandha Total 4,70,772 Morigaon 1,84,602 9,57,423 4,86,651 

Table 5-32: Demographic Details of Project Affected villages

Source: Census of India Report, 2011

#### 2.1. Religion and Caste/Tribes

201. Muslim population in Morigaon District is 52.56%, while Hindu population is 47.2% and Christian are 0.09% and others include 0.15% respectively as per as census 2011 report.

#### 2.2. Language

202. At the time of the 2011 census, 73.02% of the population spoke Assamese, 22.19% Bengali, 1.21% Boro and 1.94% Hindi, 0.83% Lalung/Tiwa, 0.27% Nepali & 0.27% Karbi as their first language. Bengali speakers are 28.8% as per as 2011 census language census report, but Morigaon District is also home to a large Miya Muslim population of Bengali origin, most of whom now identify as Assamese speakers in the census.

#### 2.3. Household

203. The district has 1,84,602 households out of which 1,68,445 are rural and 16,157 in urban areas.

# 2.4. Employment

204. The employment opportunity in Morigaon District is scarce due to very less numbers of industries, factory and companies. Few are employed in Govt. and Govt. undertaking offices.

# 3. Indigenous Peoples/Scheduled Tribe (ST) in Assam

## 3.1. Assam Tribal Area Autonomous District Council Area

205. The proposed project does not fall in any Autonomous District Council Area constituted under the 6<sup>th</sup> Schedule of the Constitution of India.<sup>40</sup>

## 3.2. Demography

206. The Scheduled Tribe population in Morigaon is about 1,36,777 which is about 14.29% of the total population. The total population of schedule caste (SC) persons in the Morigaon District are 1,17,841 which is about 12.31% of the total population.

SI. **Total** % of ST SC % of SC State/District **Population** No. **Population Population Population Population** 1 Morigaon 9,57,423 1,36,777 14.29 1,17,841 12.31 2 Assam 38,84,371 12.45 7.15 3,12,05,576 22,31,321 3 India 8.63 20.13.78.372 1,21,08,54,977 10,45,45,716 16.63

Table 5-33: ST and SC Population

Source: Census of India Report 2011

#### 3.3. Literacy among ST population

207. Among the the CD Blocks, the highest number of literates among the Scheduled Tribes is seen in Mayong CD block with 26815 persons, 14599 males and 12216 females. The lowest is seen in Mairabari CD block with only 10 persons, 5 males and 5 females. n case of number of illiterates Mayang CD block recorded the highest with 15,638 persons, ,6664 males and 8,974 females. The lowest scheduled castes number of illiterate is seen in Mairabari CD block with 3 persons, 1 male and 2 females. The highest in literacy rate is seen in Mairabari CD block with 90.91 percent and lowest in Laharighat CD block with 67.24 percent. Looking at the Gap in male female literacy rate, the highest is Batadraba CD block with 17.89 percent, and the lowest is seen in Kapili with 10.95 percent.

## 3.4. Scheduled Tribes

208. Bodos, Tiwas and the Karbi are the major tribes in Morigaon District

### 4. Economic Development

-

<sup>&</sup>lt;sup>40</sup> Autonomous District Councils are autonomous bodies constituted under the 6<sup>th</sup> Schedule of the constitution which within the administrative boundaries of the state with powers to make laws, rules and regulations in certain areas and powers to levy taxes.

209. Agriculture is the backbone of the district. Most of the land in the district is used for agricultural purposes. More than half of the population is engaged in agriculture in order to earn their livelihood. The chief agricultural products in the district are potato, sugarcane, mustard, vegetables, jute, etc. The district is scantly industrialized since it has only few small-scale industries including handloom weaving, bamboo and cane crafts, pottery, and traditional crafts, which contribute significantly to the local economy. In 2006, Indian Government declared Morigaon as one of the country's 250 most backward districts and currently receiving funds from the Backward Regions Grant Fund Programme (BRGF). In the year 2018-2019, the gross domestic product in the district was Rs. 6,07,283.

## 5. Industry

210. Marigaon is not industrially developed district of Assam. No any public sector industry is set up in this district till date except Jagiroad Paper Mill. The existing industries can be classified mainly into (i) food products (ii) forest products (iii) manufacturing excluding transport equipment and (iv) cotton textile. The major food industry is the dried fish market, for which Morigaon serves as the North Eastern Region's sole supplier. As per the Statistical Handbook of Assam, 2021, there are total 1,050 units of micro, small and medium industries registered which provides employment to almost 8,105 numbers of workers. The district also has agro-processing facilities such rice mills, flour mills, and mills for extracting mustard oil.

## 6. Peoples Dependence on Aquatic Fauna

211. Pisciculture is popular among all section of the people with 954 farmers trained in pisciculture as per 2021-22 data. Fisheries in Morigaon are of various types. These are River, Beel, Swamp, Pond and Tank fisheries. As per Statistical Handbook, Assam – 2022, fisheries in 94 Beel accounts for 2487.38 ha. of area, 18389 Ponds & Tanks accounts for 3191.80 ha., 668 derelict water bodies/swamps have an area of 424.30 Ha. and 169.33 Ha. of area is accounted for fisheries in 5 rivers.

### 7. Basic Amenities and Infrastructure

212. Out of 598 inhabited villages 92.81 percent or 555 villages are having access to education, 66.05 percent or 395 villages are having access to medical facility, cent percent or 598 villages are to drinking water, 62.71 percent or 375 villages are to telephone, 64.21 percent or 384 villages to transport communication, and 85.62 percent or 512 villages are having access to power supply. However, most of the villages are not having access to post office and agricultural credit societies. Out of 598 villages only 98 villages or 16.39 percent villages recorded as having access to post office and only 10 villages or 1.67 percent recorded as having agricultural credit societies. Very few villages are having Bank facilities with only 6.86 percent or 41 villages. Among the CD blocks, Mayong recorded the highest having access in education with 93.22 percent or 220 villages, medical with 64.83 percent or 153 villages, post office with 13.98 percent or 33 villages, transport communication with 56.78 percent or 134 villages, banks with 5.93 percent or 14 villages, agricultural credit societies with 2.12 percent or 5 villages and approach by pucca road with 22.88 percent or 54 villages, and power supply with 88.56 or 209 villages. However, cent percent villages of all the CD blocks are having access to drinking water facilities.

## 7.1. Power Supply

213. There are no power generation sources in Morigaon District, and people have to depend entirely on supply from outside the district sources. As per the Primary Census Abstract, 2011, Morigaon has 1,84,602 households that 28.2 households have electricity connections. As per the

\_

<sup>&</sup>lt;sup>41</sup> Ibid Para 192, footnote 38.

Statistical Handbook of Assam, 2021, 1,79,333 are domestic consumers, 7,647 are commercial consumers, 4 smart street lighting, 4 rooftop solar PV station with 20 kw of plant capacity.

214. Assam Power Generation Corporation Ltd. (APGCL) is the company mainly responsible for maximum energy generation to meet up the energy demand of not only Morigaon District but for the entire state of Assam. The important power distribution plants of the district are 132/33 kV, HPC SS, Jagiroad 33/11 kV SS, Maloibari 33/11 kV SS, Morigaon 33/11 kV SS and Lahorighat 33/11 kV SS. A new 33/11 kV SS is proposed at Spun Mill, Jagiroad. As per the Statistical Handbook of Assam, 2022, there are 204 Solar PV Pump sets installed. During 2021-22, there were 14 smart street lighting in urban areas, 25 LED based solar street lighting system, 2 off-grid solar plants and 4 rural primary health centers with off-grid solar plants.

## 7.2. Irrigation

215. Agriculture is found to be the chief occupation of the people of Morigaon District and the cultivators are mostly dependent upon rain water for cultivation. Morigaon District receives heavy rainfall during the months May to July. This is the wettest period of the year and these months account for more than 60% of the total annual rainfall. The cultivators of the district depend largely on rain water for their agricultural fields. In times of drought people are compelled to irrigate their fields by digging canals from various streams. Indigenous way of irrigation is still prevailing in the district. The channels and ponds are constructed to water the paddy as well as for other crops. Some irrigation projects are installed in the district by constructing bunds cross the streams and rivulets, drainage channels and silts channels to obtain silts deposit in low lying areas. Lift irrigation with electric pump has been also used in some parts of the district. To meet the demand of the agriculturists for regular supply of water, irrigation schemes are initiated by the Government of Assam.

# 7.3. Water Resource and Usage

216. As per the Statistical Handbook of Assam, 2021, 1,189 households are with Functional Household Tap Connection (FHTC) connection. Whereas, under Jal Jeevan Mission (JJM) 10,510 houses have Functional Tap Connection inside their household.

## 7.4. Sanitation and Sewerage Facilities

217. Proper sanitation facilities (for example, toilets and latrines) promote health because they allow people to dispose of their waste appropriately, preventing contamination of their environment and reducing risk to themselves and their neighbors. As per the Statistical Handbook of Assam, 2021, there are 1,044 household toilets in Morigaon and only 3 community toilets under Swachh Bharat Mission (Gramin) but when compared to Swachh Bharat Mission (Urban) there are 120 household toilets and no community toilets.

#### 7.5. Health Condition and Prevalent Diseases

218. As per the Department of Health, Government of Assam (2019-2020), there is one district hospital, 123 sub-center (SC), 6 Community Health Centre (CHC), 35 Primary Health Centre (PHC), 15 State Dispensary, one blood bank, one special new born care center, one mobile medical unit, one boat clinic, 25 sub-centers and 34 ambulances, one railway hospital and one tea garden hospital under PPP mode in Gopal Krishna Tea Estate. The total government doctors in the district are 71. Dispensaries are overcrowded with patients. In summer season, some of the dispensaries like Nellie state dispensary have to handle 150 patients a day by a single doctor. The district has more than 70 private practitioners' doctors.

### 7.6. Transport and Communication

219. The old accounts of Assam suggest that most of the travelers used horses, ponies, elephant, bullock drawn cats, palanquins, country boats and rafts for their cross-country sojourns and hence

the transport and communication system was not very much developed in Morigaon District in the past. Now-a -days, roads and highways are developed. The National Highway (NH) 27 runs through the district touching south part of the district while NH 715A is on the northern part connecting Jagiroad with Bhuragaon Rev. Town via Morigaon.

220. The district is well connected by rail and road. It is accessible through air via Guwahati, which is about 94 kilometers away from Morigaon District. This physical proximity makes it accessible to visitors from various parts of India through Guwahati. The nearest railway station to the subproject interventions is Jagiroad and it serves as the main railhead for the whole district. Morigaon District is connected to its neighboring cities and other cities of state via a well-maintained network of roads. As per the Statistical Handbook of Assam, 2021, there are a total of 97 km of state highways, 85.88 km major district roads, 43 km of urban roads and 1239 km of rural roads. Morigaon also has a total of 101.2 km of National Highways.

### 7.7. Market Facilities

221. A considerable amount of retail business was done in the local market. Jute, paddy, timber, oilseeds, cotton, vegetables, dry fish are important products that are exported in and outside the district. Middle men and business men purchase the village product and sell to the wholesale merchant. Morigaon town and Jagiroad are the principal centers of trade and commerce in the district.

# 7.8. Common Property Resources

- 222. The district is endowed with abundant natural resources that are collectively managed and utilized by the local communities. Forests, rivers, wetlands, and grazing lands are among the common property resources that provide essential ecosystem services and livelihood opportunities. Here, the forests are a valuable source of timber, firewood, medicinal plants and non-timber forest products, supporting the livelihoods of many indigenous communities. The rivers and wetlands serve as fishing grounds and irrigation sources, ensuring food security and agricultural productivity.
- 223. Most frequently used common property resource in the villages is the school lawn. Other common property resources found to be used are village ponds, pasture land, Govt. land., Integrated Child Development Services (ICDS) centers, religious properties like namphar/temples and mosques.

## 8. Key Socioeconomic Aspects

224. Summary of the key physical aspects in the PAI are given in Table 5-34.

Table 5-34: Key Socio-economic Features in PAI

Particulars	Key Features in PAI
Indigenous People	14.29% ST population
Economic Landownership and individual properties	225 private properties including residential, commercial and other properties are present in the subproject intervention area that shall be impacted
Nearest Towns	Morigaon and Bhuragaon (Rev.) Town
Road Access	NH 715A & 27
Human use of surface and groundwater	Rivers, hand-pump/tube wells and Functional Household Tap Connections
Health facilities	1 District hospital, 123 sub-center (SC), 6 Community Health Centre (CHC), 35 PHC, 15 State Dispensary, 1 blood bank, 1 special new born care center, 1 mobile medical unit, 1 boat clinic, 25 sub-centers and 34 ambulances, 1 railway hospital at Jagiroad and 1 tea garden hospital under PPP mode in Gopal Krishna Tea Estate.

## G. Physical Cultural Settings

- 225. Morigaon District boasts a rich tapestry of physical cultural resources that embody its historical and cultural heritage. The structures, adorned with intricate carvings and unique architectural styles, serve as living testaments to the artistic and architectural prowess of the past. The district's museums and art galleries house a treasure trove of artifacts, sculptures, paintings and handicrafts, preserving and promoting the region's artistic legacy. These resources contribute not only to its tourism potential but also foster a sense of pride, identity, and cultural continuity among its residents.
- 226. Culture of Morigaon District depicts the unique confluence of Morigaon. The culture is silhouetted by Magic and Necromancy of Mayong, which is a historical place, located on the bank of the Brahmaputra River. It is only 40 km away from the district headquarter Morigaon and is situated beside Pobitora WLS. In the 16<sup>th</sup> century, Shunyat Singha, the youngest brother of the Kachari King Shatrudaman of Mayong established the Kingdom of Mayong. This place was popularly known for its magic and necromancy. It healed people of illnesses and protected them against the attacks of wild animals, evil spirits, devils, and demons, among other things. By using the miraculous magic to both protect themselves from foes and defeat them. Numerous supernatural feats are attributed to magic and necromancy, such as creating a fish out of a tree leaf and reanimating the cooked fish while it was tied to a guest on a pira (a stool).
- 227. Summary of the key physical aspects in the PAI are given in Table 5-35.

Table 5-35: Key Physical Cultural Resources in PAI

SI. No.	Description	Location	District
N-AS-51	Rock Inscription	Burha Mayang	Morigaon
N-AS-52	Silchang Archaeological Site	Silchang	Morigaon

**Source:** Directorate of Archaeology, Govt. of Assam. <a href="https://archaeology.assam.gov.in/information-services/detail/list-of-protected-archaeological-sites-and-monuments">https://archaeology.assam.gov.in/information-services/detail/list-of-protected-archaeological-sites-and-monuments</a>

### VI. ANTICIPATED ENVIRONMENTAL IMPACTS AND MITIGATION MEASURES

### A. Introduction

- 228. Potential environmental impacts of the proposed infrastructure components are presented in this section. Mitigation measures to minimize/mitigate negative impacts, if any, are recommended along with the agency responsible for implementation. Monitoring actions to be conducted during the implementation phase is also recommended to reduce the impact.
- 229. Screening of potential environmental impacts are categorized into three categories considering subproject phases: location impacts and design impacts (pre-construction phase), construction phase impacts and operations and maintenance phase impacts and mitigation is devised for any negative impacts.
  - (i) Pre-Construction impacts include anticipated those during construction works but planning is required for proposed mitigation measures before start of construction works such as taking consents from various departments, planning for construction and workers camps, deployment of safety officer, arrangement of required barricades and caution boards etc.
    - a. Location impacts include those associated with site selection and loss of on-site biophysical array and encroachment either directly or indirectly on adjacent environments. It also includes impacts on people who will lose their livelihood or any other structures by the development of that site
    - b. **Design impacts** arise from investment program design, including technology used, scale of operation/throughput, waste production, discharge specifications, pollution sources and ancillary services
  - (ii) **Construction impacts** are caused by site clearing, earthworks, machinery, vehicles and workers. Construction site impacts include erosion, dust, noise, traffic congestion and waste production
  - (iii) **Operation and maintenance (O&M) impacts** are from the operation and maintenance activities of the infrastructure facility. These include routine management of operational waste streams, and occupational health and safety issues
- 230. Screening of environmental impacts has been based on the impact magnitude (i.e. negligible, moderate and severe in the order of increasing degree) and impact duration (i.e. temporary and permanent).
- 231. This section of the Morigaon subproject IEE reviews possible project-related impacts, in order to identify issues requiring further attention and screen out issues of no relevance. ADB SPS 2009 require that impacts and risks will be analyzed during pre-construction, construction, and operational stages in the context of the project's area of influence.
- 232. The ADB rapid environmental assessment checklists have been used to screen the project for environmental impacts and to determine the scope of the IEE. An environmental and social risk analysis of the subproject was also conducted by LASA to determine the impacts and its significance in the subproject interventions.
- 233. In the case of this Morigaon subproject: (i) most of the individual elements involve straight forward construction and operation, so impacts are mainly localized and not greatly significant; (ii) most of the predicted impacts are associated with the construction process, and are produced because that process is invasive, involving excavation and earth movements; and (iii) being mostly located in an rural area and not falling in any environmentally sensitive zones except in some forest land will not cause direct impact on biodiversity values. The project properties are held by the local

government and access to the project location is through public rights-of-way and existing village roads hence, land acquisition and encroachment on private property will be avoided. However, NOC is required for some identified location from concerned authority.

# 1. Pre-Construction Impacts

234. The proposed Morigaon subproject activities involve construction of apron, bank protection/anti-erosion works in between Mikirgaon - Kathani - Tengaguri area (7.5 km), Kupatimari - Balidunga area (1.9 km), Upstream of Panchali Spur (0.25 km), Down stream of Panchali Spur to Baralimari (2 km) and Gagolmari - Garubandha (4 km), embankment upgrading works, and launching of porcupine screens along the southern bank of the Brahmaputra River.

### (i) Protected Areas

235. The nearest PA is Pobitora Wildlife Sanctuary (WLS) which is around 3.22 km from the Morigaon subproject intervention areas. The subproject sites are also 12.83 km from the ESZ of Amchang WLS and within 5-10 km of Orang NP, which is on the northern bank of the Brahmaputra River. The ESZ of Pobitora WLS & Orang NP are yet to be notified and thus a 10 km radius from the boundary of the PAs shall be taken as ESZ. FREEMA obtained no objection letter from the Office of the Principal Chief Conservator of Forest (Wildlife) and Chief Wildlife Warden, Assam for construction activities within the ESZ of Pobitora WLS and Orang NP. As part of condition, the project will ensure that (i) no porcupines will be installed and no adverse impact shall be caused to Ganges River Dolphin (*Platanista gangetica*) and other riparian wildlife including their habitat during project implementation (see Appendix 17). No negative impacts on the protected areas are foreseen.

## (ii) Impact Due to Location - Adjacent to the River

236. No impact during the design and preconstruction period is envisaged

#### (iii) Environmental, Social and Culturally Sensitive Resources

237. There are presence of schools and religious properties near the Morigaon subproject locations. However, no impacts from the implementation of the project are envisaged during the design and preconstruction period, thus mitigation measures are not required. However, delay in the implementation may aggravate the erosion scenario and many properties may be adversely impacted.

238. There are no archaeological monuments within 500m from the Morigaon subproject intervention locations and thus no impacts shall be there.

## (iv) Tree Cutting at Selected Project Sites

239. The project involves cutting of trees in Morigaon subproject area due to anti-erosion works & other project activities. The number of trees to be felled is yet to be determined as of the time of preparation of the IEE. The number will be finalized at the pre-construction stage and the IEE shall be accordingly updated. Trees shall be felled once the necessary permissions for felling are obtained. Compensatory plantation shall be done on 1:10 basis i.e., 10 trees plantation against each tree cut as per the state government's policy.<sup>42</sup>

<sup>&</sup>lt;sup>42</sup> Government of Assam, Guidelines for Compensatory Afforestation, 2000. Guwahati. <a href="https://forest.assam.gov.in/sites/default/files/swf">https://forest.assam.gov.in/sites/default/files/swf</a> utility folder/departments/pccf lipl in oid 4/menu/information and ser vices/hand book vol-i compendium.pdf

# (v) Site selection of construction work camps, stockpile areas, storage areas, and disposal areas

240. The contractors to be appointed for the proposed works under Morigaon subproject shall identify locations for worker's camps including labor camps, areas for stockpiling and storage of construction materials. In case these locations are established in a private land, necessary paper works including change of land use from the revenue department, lease agreements, CTE and CTOs, and drinking water permissions shall obtained before the start of actual works.

241. The contractors shall also identify disposal areas for solid wastes generated in the Morigaon subproject. For works near the urban settlements of in and around the town area of Bhuragaon (Rev.) Town, the contractor can tie up with the municipal authorities for collection and disposal of municipal and domestic solid wastes generated in the project. For the other project activities & antierosion works which, shall take place in largely rural areas, the contractor can either tie up with the nearest municipal authorities and in case of none, identify suitable land and obtain necessary permissions from the panchayat and district administrations for use of disposal area. The contractor shall be required to maintain all necessary records for disposal of wastes.

#### (vi) Site selection of sources of materials

242. The materials required for the Morigaon subproject are:

- Type-A geo-bags which shall be procured by WRD and supplied to the contractor from its nearest storage facility
- PVC coated wire netting
- Porcupines to be procured by WRD and supplied to the contractor
- River sand for filling the geo-bags and if technically permitted by Engineer<sup>43</sup> for embankment works – necessary permissions including mining permissions and prior EC from SEIAA to be obtained
- Broken stone bed media/stone aggregates to be procured from approved sources and copies of EC, mining permissions and Crusher's CTO to be obtained from the approved sources mandatorily. In case, the contractor wishes to operate his own crusher/aggregate mine, he shall obtain all necessary permissions and clearances (EC, mining permissions and Crusher's CTE & CTO) before start of works
- Concrete -

 Cement: Contractor to procure cement bags from WRD/FREMAA/Engineer approved sources & maintain necessary documents

- Aggregates: Contractor to refer to para above
- Earthworks borrow earth areas to be identified by the contractor and necessary permissions obtained. He shall also follow the guidelines provided under borrow areas below
- Water The contractor shall obtain permissions from the relevant authorities for use of ground and/or surface/river water for construction works. Since the river water has high sediments, the water quality to be tested as per guidelines of the Engineer to ensure that it can be utilized for concrete mixing. For earth works, river water can be used post obtaining permissions from relevant authority
- Steel for all the proposed works in Morigaon subproject shall be procured from Engineer approved sources.

<sup>&</sup>lt;sup>43</sup> Engineer is the designated authority as per the Works contract between FREMAA/WRD and the contractor, who shall decide and approve all technical, financial, legal and safeguard documents, issues and changes.

- Barges (for placing geo-bags underwater) to be procured by WRD. The modality of the use
  of barges by the contractor in executing works under Morigaon subproject shall be spelled
  out in the works contract for the specific work
- Equipment and machineries for nature-based solutions activities (pulp making machines, grass cutters, handloom, fence, etc.) to be procured by FREMAA and used by AADB
- Livelihood supplies (500 kg seeds, 50 sewing machines, 40 handlooms for the 8 weaving centers) to be procured by FREMAA/WRD and used by AADB and other agencies for the CRBIFRWRMP

# (vii) Borrow Area Location and Rehabilitation

- 243. Substantial quantity of the earth will be required for upgrading the river embankment for a length of 1.150 km, which shall be about 1.8m above the High Flood Level (HFL) with a top width of minimum 10m (Crest width of 3m and 7m passage for vehicle) and a side slope of 1:2 which is designed for 100-year flood return period in the Morigaon subproject area. It is proposed that the demand for earth will be fulfilled by excavating borrow pits in the vicinity of the river embankment. During pre-construction period, the contractor has to identify the borrow area locations and obtain necessary permissions and clearances from various authorities. No major impacts are anticipated during the pre-construction period.
- 244. The borrow pits in the Morigaon subproject area shall be on riverside since borrow pits on the river-side shall get silted up in the course of time whereas on the country-side remain a permanent disfiguration. Further the borrow pits next to embankment on the country side can be a cause of inducing seepage to the foundations. Borrow pits on the country side away from embankment shall be preferable even at the expense of comparatively long hauls, if required and approved by the Engineer. If sourcing earth from country side is unavoidable, the preference to be given for the following options:
  - Waste land or excavating or enlarging existing lank or any humps above general ground level
  - Earth from retired embankment.
  - Land which farmers wants to either convert into a fish pond or lowering the agriculture field level to increase its water retention capacity
  - No land acquisition shall be made for borrow areas
  - Combination of soil and sand in embankment construction wherein sand is used as a filter in between soil
  - Exploring the option of using combination of soil and sand in embankment construction wherein sand is used as a filter in between soil
  - Exploring technical feasibility of using soil from sandbars existing away from the bank
  - Follow the WRD guidelines (Appendix 5) for locating borrow pits close to the embankment if at all it is to be located next to embankment. All efforts shall be made that no tree loss takes place due to borrowing. The trucks shall be covered while transporting the earth.
  - Prior environmental clearance shall be obtained from SEIAA for borrow areas
- 245. The Indian Road Congress (IRC):10-1961 guideline may also be referred for selection of borrow pits. In all cases good engineering and construction practices shall be followed. The WRD Guidelines with respect to borrow area location are as below:
  - For high embankments no excavation shall be done within 45 m of the river side toe of the embankment. From 45m to 60m the borrow pits must not be more than 1.8 m deep and from 60m to 90m not more than 2.4m deep and beyond 90m they can be of 3m depth

- If earth is to be taken from land-side of the embankment, no borrow pits shall be excavated within 24m of the land-side toe of the embankment. The depth of excavation in 24m to 36m distance shall not be more than 0.6 m
- The borrow pits shall be staggered and on undisturbed ground 6 m wide left at regular intervals to prevent the velocity of flow through the river-side borrow pits. The staggering will also help in inducing silting and filling up of these borrow pits.
- On the country-side the water-logged areas (bandhis) shall be cut and interconnected to permit ordinary drainage. These shall be connected to the nearest drainage channel so as to carry away the drainage water
- The borrow areas selected for taking earth shall be cleared of all trees, shrubs, grass and vegetation mounds
- No borrow pits shall be made on roads, village tracks, graveyards, canals or embankments
- 246. The Indian Road Congress (IRC):10-1961 guidelines for selection of borrow pits and amount that can be borrowed is summarized below:
  - Borrow areas shall not be located on cultivable lands. However, if it becomes necessary to borrow earth from temporarily acquired cultivated lands, their depth shall not exceed 45cm. The topsoil to a depth of 15cm shall be stripped and set aside for its later use for the purpose of turfing on slopes of the embankments. Thereafter, soil may be dug out to a further depth not exceeding 30cm and used in forming the embankment
  - Borrow pit shall be selected from wasteland
  - Priority shall be given to the borrowing from humps above the general ground level within the road land
  - Priority shall be given to the borrowing by excavating/enlarging existing tanks
  - Borrowing shall be from land acquired temporarily and located at least 500m away from the road
  - Borrowing shall be from mounds resulting from the digging of well and lowering of agricultural fields in vicinity of the road
  - In case of settlements, borrow pits shall not be selected within a distance 800m from towns or villages. If unavoidable, earth excavation shall not exceed 30cm in depth
  - The haulage distance from site shall ideally not be too far
- 247. The construction contractor shall submit the borrow area identification details along with borrow area rehabilitation plan in advance during the pre-construction period to the Engineer for approval.

#### 2. Construction and Operation Phase's Impacts

#### (i) Land Use Change due to Project Activities and Borrow Area

- 248. **Impacts.** The unplanned selection of borrow areas/no rehabilitation of borrow areas may lead to loss of productive use of the land. The transportation of borrow earth in Morigaon subproject may also cause air pollution, if transported in uncovered trucks. Due to such construction activities along the river bank, the land use of about 100 m buffer (30m for embankment plus borrow areas towards country side) around the embankment is likely to be affected or changed.
- 249. The access to the embankment construction site in the Morigaon subproject is mostly through the single lane semi-urban/rural roads (paved and unpaved both). These roads would require strengthening to sustain the heavy trucking load. In addition, it is recommended that a minimum of 1-2 construction camp (even though local laborers shall be preferred and utilized), along

with labor camp shall be established for the subproject. This will also temporarily change the land use of the area, however, the impact would be temporary and reversible.

- 250. Due to the proposed interventions in the Morigaon subproject area, most of the agricultural land and homestead around the embankment site and construction camp areas may be affected. Loss of topsoil is one of the most potential impacts with respect to borrowing of earth from country side of the embankment. Besides this compaction of soil along the haulage route may also take place, if proper mitigation measures are not employed.
- 251. During operation phase encroachment on embankment for habitation and cultivation purpose may affect embankment stability in Morigaon subproject area (this was seen almost all through out the existing embankments in the project intervention area). Rain cuts also destabilizes embankments, if regular maintenance is not undertaken. the Villagers also cut the embankment to create approach to river side for their movement for toileting, cattle grazing, and farming. Borrow areas, if not rehabilitated may have landscape and accidental hazards.
- 252. **Mitigation Measures.** Diversion of land for the Morigaon subproject purposes is minimized to 40m which includes a 2:1 slope on the river side and a 3:1 slope on the country side in order to reduce the impact zone around the embankment which covers productive land used for cultivation. Adjacent cultivable lands shall not be occupied for storage and/or handling of construction materials. Construction camps in the Morigaon subproject shall preferably be located on uncultivated area. All requisite facilities (drinking water supply, sanitation, domestic solid waste collection and disposal, fuel supply) shall be provided at these camps. The land used for construction camp shall be made reusable/cultivable after closure of construction camp. No construction debris shall be deposited on agricultural land. Loss of crops for construction camp area shall be compensated to the landowners.
- 253. Provision shall be made in the embankment design for providing access to the river bank. The construction contractor shall ensure rehabilitation of borrow area before handing over the project. The WRD/FREMAA shall ensure that regular maintenance is undertaken for the new embankment. All squatters and encroachers in the existing and new embankments shall be removed with the help of district administration.

#### Borrow Area Rehabilitation

- 254. **Impacts & Mitigation Measures.** For the Morigaon subproject, the soil materials from borrow pits shall be required for upgrading of 1.15 km of embankments and slope stabilization for undertaking anti-erosion & flood protection works. The borrow pits shall be rehabilitated after borrowing. The WRD guidelines for rehabilitation of the pits shall be strictly followed. The construction contractor shall submit the borrow area rehabilitation plan for each borrow area in advance in consultation with the community during the pre-construction period along with the borrow area identification details to the Engineer for approval. Contractor shall prepare the rehabilitation plans for the borrow areas as per the EMP and the direction and guidance of the environmental specialist of the Engineer.
- 255. The borrow areas in Morigaon subproject area shall be restored to a safe and secure area usable to the public enabling safe access and entry to the restored site. Some indicative rehabilitation measures could be community water storage facility, pisciculture ponds, recreational spots, landscape enhancement, use as waste disposal area (with proper mitigation measures) and rehabilitation by re-vegetation of the borrow area. Where re-vegetation is done, it should be ensured that:
  - Vegetative cover is established on all affected land
  - Topsoil is placed, seeded and mulched within 30 days of final grading if it is within a current growing season or within 30 days of the start of the next growing season.

- Vegetative materials to be used are grasses, legumes, herbaceous or woody plants or a mixture thereof
- Plant material must be planted during the first growing season following the reclamation phase
- Selection and use of vegetative cover should take into account soil and site characteristics such as drainage, pH, nutrient availability and climate to ensure permanent growth. Choice of plant species for the planting program shall be made in consultation with ecological consultant and local forest department
- The planning of trees and shrubs results in a permanent stand or regeneration and succession rate, sufficient to assure a 75% survival rate
- The planning results in 90% ground coverage
- The site should be inspected when the planting is completed and again at one year to ensure compliance whit the reclamation plan

# (ii) Land use change due to construction material sourcing (Quarrying)

256. **Impacts.** A significant amount of construction material would be required for the execution of this subproject located in Morigaon District. Illegal quarrying may lead to land use change, unstable rock formation, air and noise pollutions. The WRD / FREMAA may hand over the new embankment to the state Public Works Department (PWD) for allow the construction of road over it, later on. The aggregate demand for construction of the new embankment with passage for vehicle movement will be met through approved stone quarries. The environmental aspects and control of pollution due to quarrying operation of these approved quarries are controlled and monitored by State Pollution Control Board (SPCB). Thus, adverse impacts as a result of quarrying operations are not envisaged in the proposed project.

257. **Mitigation Measures**. Aggregates required for upgradation of 1.15 km of embankment and roads shall be procured from quarries approved by PCBA. Air and noise emissions from quarry shall be well within the prescribed limits. Setting up of stone crushers, if required, shall be done only after obtaining consent from PCBA and taking adequate measures for air pollution control. Where materials are obtained from 3<sup>rd</sup> party vendors, contractors to submit all necessary documents including permission, EC documents, CTO, etc. to the Engineer before obtaining source approvals. If new quarries and stone crushers are to be set up for the project, the contractor shall obtain the necessary Prior EC from SEIAA/MoEF&CC and the CTO from the PCBA and taking adequate measures for air pollution control. While finalizing the site, proper land use assessment shall be done. The land to be earmarked for dumping construction waste if any shallbe free from any social or Resettlement and Rehabilitation (R&R) issue.

## (iii) Soil Environment

#### **Soil Erosion**

258. **Impacts.** Soil erosion potential of an area depends on its topography, geological structure, rainfall, soil type and land use / land cover. In the Morigaon subproject reach, the topography of the terrain covering the alluvial plain is nearly flat with a gentle gradient. The soils in the Morigaon subproject area are easily eroded during heavy rainfall. Possibility of occurrence of gully and rill erosion is expected in the uncovered side slopes of embankments and other freshly cut or deposited areas.

- 259. **Mitigation Measures**. Following mitigation measures can prevent the soil erosion:
  - Construction shall be scheduled such that large areas of soil particularly at borrow areas near the embankment are not laid bare during the monsoon

- Exposed surface shall be resurfaced and stabilized as soon as possible. This shall also be covered by straw or mulch to avoid soil loss in the intervening period. Ground disturbances shall be phased so that it is limited to workable size
- Stabilizations of soil around approach roads / slopes shall be done by turfing and tree plantation in ROW
- The embankment and road design shall incorporate adequate engineering measures so that the construction could withstand the severe earthquakes
- Various soil conservation measures shall be undertaken by AADB later on to prevent erosion.
- Soil erosion shall be visually checked on potential erosion zones during construction phase.
   In case soils erosion is found, suitable measures shall be taken to control the same

#### **Operation Phase**

- 260. **Impacts.** Due to bank erosion, the bank line at various sections throughout the reach, the total land area eroded from 2002 to 2022 is about 60.27 sqkm which is about 4.1% of the area of Morigaon District.
- 261. The proposed Morigaon subproject will have net benefits in terms of soil erosion and preventing progression of land loss. It is estimated that 40,178 Ha of land shall be benefited from the subproject intervention. Soil erosion may still occur during the operation phase and early detection and remedial measures shall need to be taken for safety of the embankment and roads.
- 262. **Mitigation Measures**. Periodic checking shall be carried out to assess the effectiveness of stabilization measures. A detailed study to assess the location, reasons of soil erosion along the embankment during third year of the operation phase shall be undertaken. Suitable strengthening measures shall be implemented to prevent reoccurrence of soil erosion at existingerosion prone locations and prevent erosion at newer locations in Morigaon subproject area.

# (iv) Soil Compaction and Contamination

- 263. **Impacts.** Soil around construction site, haulage road, construction camp, and workshop, will get compacted due to transportation of man, machine and materials. Considering about 55.30% of land in the 1km of the project interventions is used for agricultural purposes in the Morigaon subproject area, and implementation period is for 6 years, the agricultural yield will be reduced substantially due to soil compaction. Soil may also get contaminated around construction site, machine maintenance area, fueling station, construction camp, hot mix plant site, and haulage road.
- 264. **Mitigation Measures**. The movement of construction vehicles, machinery and equipment shall be restricted to the embankment site and pre-defined haulage road in the Morigaon subproject. Adequate provision for approach roads capable of handling movement and haulage of heavy vehicles and machineries shall be made to avoid damage to existing village roads, crop lands and settlement areas. The non-usable, non-saleable, non-hazardous construction waste shall be disposed-off in the properly delineated places. Usable or saleable waste shall not be disposed of to landfill.
- 265. All efforts shall be made to prevent soil contaminations. Following measures shall be taken to prevent the same:
  - The construction vehicle shall be fueled or repaired/serviced at the designated place with proper arrangement of waste collection and disposal. The arrangement shall include cemented floor with dyke around for fuel storage and filling as well repairing of construction equipment. To avoid the soil contamination at the wash down and re-fueling areas, "oil interceptors" shall be provided.
  - The demolition waste if any shall also be used to the extent feasible for construction.

- Oil and grease spill and oil-soaked materials shall be sold off to Pollution Control Board Assam (PCB)/MoEF&CC authorized vendors.
- Oil spill kits should be available at the site to minimize the damage to soil quality in case of spillage
- Fuel and waste oil should be stored in isolated locations on paved areas only to minimize the soil contamination. These areas should be provided with the garland drains provided with the oil interceptors

# **Operation Phase**

- 266. **Impacts**. During the operation phase, contamination of soil in Morigaon subproject area is not likely to happen other than due to accidental spillage from vehicle movement on the embankment.
- 267. **Mitigation Measures**. Depending on the nature and magnitude of spill, appropriate land remediation measures shall be employed by the concerned authorities.

# (v) External Impacts on Flood and Drainage

#### **Operation Phase**

- 268. **Impacts**. The proposed structural flood protection works consist of AE works and new embankments besides launching porcupine screens. The proposed works will essentially confirm existing flooding behavior and provide better protection from mainstream flooding to flood-liable areas behind the embankments. The proposed anti-erosion, pro-siltation works, and flood protection works will not significantly change flood behavior, gross cross-section-wide sediment behavior of river morphology, however, the adverse impacts of the floods will be addressed considerably. The upgradation of the embankment for a length of 1.150km shall protect the project area from getting inundated and eroded during the monsoon season. No discernible change in downstream flood levels is envisaged. The proposed bank protection measures will stabilize the banks and have no discernable effect on flood behavior.
- 269. **Mitigation Measures**. Under the Morigaon subproject, it is proposed to develop and use a numerical hydraulic model to investigate flooding and drainage behavior, both within and outside the protected areas, associated with mainstream, tributary and local flooding. PIU & PISC will carry out conduct numerical hydraulic modelling during the construction and operation phases. This model will beused to ensure that there is adequate freeboard against embankment overtopping. Natural drainage systems shall be left undisturbed to the greatest extent possible; the flooding behavior of beels and wetlands will be assessed and where possible improved and/or preserved. Adequate provisions shall be made in designing embankments to withstand extreme meteorological and other geophysical events.

#### (vi) Changes in Water Levels

#### **Operation Phase**

270. **Impacts.** The conveyance capacity of the Brahmaputra opposite the Morigaon subproject area is enormous - and will remain unchanged by the proposed works on the southern bank. Accordingly, the proposed works will have no discernable effect on river water levels. Changes in channel conveyance brought about by the natural processes of riverbank erosion, accretion and channel avulsion will play a much greater role in any future change in water levels. An improved embankment network will reduce the risk of sudden devastating flooding in Morigaon District and as such provide more predictable and stable water levels on the flood plains (especially from temporary local inundation during the flood season).

271. **Mitigation Measures**. Changes in cross-section will be monitored at regular intervals to detect any changes and initiate corrective measures. The project concept allows later rectification within the concept of adaptive approach. To this end, the project has substantial contingencies. Under the Project, the numerical hydraulic model of the Morigaon subproject area will be used to identify low lying areas with a potential risk of deep inundation when major floods occur.

# (vii) Effect on Flow Velocity/Discharge Intensities

#### **Operation Phase**

- 272. **Impacts.** The proposed interventions in Morigaon subproject area are not expected to have any significant effect on the overall velocity profile of the river as the works are limited to the bank or near shore areas of the river and a combination of largely passive river training and flow regulating measures will be taken up to provide an optimum flow velocity in the section. Recognizing instability and unpredictability of the Brahmaputra River, clearly two different scales need to be distinguished for studying effects of flow velocity and discharge changes: (i) the total river cross section, many kilometers in width, and (ii) the cross section of the near bank channel, typically below one kilometer in width. Limited interventions along the bank do not change the cross section average flow velocities in alluvial rivers. Areas of faster flow are compensated through areas of slower flow and lower discharges, which on average even out. The average flow velocity and discharge is affected by different river stages with increasing discharges resulting in increasing flow velocities. The lack of systematic measurements limits the present ability of quantifying this satisfactorily.
- 273. The magnitude and variation of discharge in the Brahmaputra River undergoes drastic changes on seasonal as well as annual basis due to the unique hydro-meteorological and geophysical characteristics of its basin. The potential increase of these natural perturbations in the river hydrograph in the wake of unfolding climate change scenario appears to be more significant compared to any minor change that may be introduced as a result of the proposed activities on or near the river bank. The river being very wide with appreciable channel roughness due the presence of multitudes of sandbars and bed forms, transmission of any minor disturbance in the flow close to the bank to areas midstream or across the channel to the other bank appears quite unlikely. Only major proactive river training interventions like spurs protruding into the river may have direct impact on the flow pattern and channel configuration affecting it significantly.
- 274. **Mitigation Measures**. Flow velocity changes along the bank line will be systematically monitored as part of the near-bank surveys. This includes establishing systematic records of discharges and flow velocities during the hydrological cycle. It is expected that this monitoring will contribute to a better understanding and a gradual optimization of the layout of structural flood and erosion countermeasures. Open revetments, such as multi-layers of sand filled Type A geo-bags placed on geotextile filters shall be used. Impermeable bituminous or interlocked revetments are not preferred and used as they have impact on the natural environment by interrupting exchange between flowing water and ground water.

#### (viii) Impacts of Development Works in Upstream Catchments

275. **Impacts.** A large number of hydroelectric (HE) projects are under various stages of implementation in the upstream parts of the Brahmaputra basin in India (Table 6-1). It is likely that these projects will have impacts on flood behavior in the subproject areas. The upstream dams, albeit mostly run-of-the-river schemes, would reduce flood peaks while acting as sediment traps that will lessen the outflow of sediments (until these reservoirs are filled up over the years). Likewise, improved watershed management pursued in upstream catchment will contribute to reduction of flood peaks and sediment transport over the long term. Any effect of this reduction in sediment inflows on the Brahmaputra main stream channel cross sections and flood behaviors is difficult to predict, but any effects are likely to lead to a reduction in flood levels and aggradation, since reduced sediment loads supports a more stable channel pattern with deeper channels characterized by

higher conveyance. The project i.e., CRBIFRERMP ADB loan shall further develop key agencies' knowledge base by improving various decision support tools initiated under AIFRERMIP and will strengthen the state's institutional capacity to deliver FRERM, thereby promoting disaster resilience of the state and affected communities.

Table 6-1: HE Projects Upstream of Project Area in the Brahmaputra Basin In India

SI. No.	Name	Location	District Capacity (MW)		Status
1	Dibang Multipurpose Project	Dibang River	Lower Dibang Valley	ower Dibang Valley 2,880	
2	Etalin HEP	Dibang River	Dibang Valley	3,097	
3	Upper Siang HEP	Siang River	Upper Siang	10,000	Under
4	Kameng HEP	Kameng River	West Kameng	600	construction
5	Ranganadi HEP	Ranganadi River	Papum Pare & Lower Subansiri	405	Commissioned
6	Pare HEP	Dikrong River	Papum Pare	110	
7	Subansiri Lower HEP	Subansiri River	Lower Subansiri (AP) North 2,000 Lakhimpur (Assam)		Under construction
8	Karbi Langpi HEP	Langpi River	Karbi Anglong		
9	Kopili HEP	Kopili River	Dima Hasao	275	

HEP: Hydroelectric Project Source: ADB TA Consultant

276. **Mitigation Measures.** Systematic monitoring and analysis of hydrological and geomorphological parameters will help identify any measures that may have to be considered to adapt to any unexpected changes over the longer term. The project will also promote holistic catchment management through state wide planning and coordinated implementation.

# (ix) Impact on Silt Deposition and Bed Level Change

#### **Operation Phase**

- 277. **Impacts.** The Brahmaputra River carries the second highest sediment load of all major rivers in the world. The high amount of sediment is largely mobilized during the high flood season flows and often leads to dramatic changes of the platform (river appearance on maps). While the riverbed is largely formed by the coarser sediments especially sand and more upstream gravel, the floodplains are built from finer silts and clay. The latter constitute the wash load in the river, which means they are transported within the channels to the sea without settlement. Only after inundation and in areas without noticeable flow do the finer sediments settle.
- 278. Problematic at this moment are breaches in the existing embankments in Morigaon subproject, which result in high velocities in the breach area allowing the flowing water to transport coarser, infertile sand through the breached section. This sand gets deposited downstream where the area widens, and the flow velocities drop. The resulting sand carpets are disastrous for the overwhelmingly small and marginal farmers as they render the fertile floodplain land unusable and can only be removed at great cost
- 279. **Mitigation Measures**. The bank stabilization and retirement of the embankment system, upgradation of 1.15 km of embankment and 15.650 km of Riverbank Revetment and other AE works in the Morigaon subproject area will reduce the risk of embankment breaches with associated deposition of infertile land in the breach. This will help in supporting agriculture and livelihood of the

dominant small and marginal farmers. The dynamic pattern of silt deposition in the river and areas adjacent to the bank, especially in the vicinity of anti-erosion and river training works, will be monitored at regular intervals to contribute to the knowledge base and understanding of the Brahmaputra morphology, and initiate necessary corrective measures if required.

# (x) Effect on Subproject Drainage System

## **Operation Phase**

- 280. **Impacts.** The existing embankment system in the Morigaon District along the Brahmaputra acts as a barrier for the drainage of accumulating countryside water into the Brahmaputra during the monsoon season. The proposed works will have no additional adverse impacts on drainage.
- 281. **Mitigation Measures.** Under the Morigaon subproject, the numerical hydraulic model will be used to undertake a comprehensive analysis of the existing natural drainage system to identify drainage behavior and problems, key drainage channels / systems and drainage congestion areas by the PIU & PISC during the construction and operation phases. The cost-effectiveness of various remedial measures will be assessed with the object of improving drainage conditions. As part of this investigation, the preservation and/or improvement of the environmental flooding regime of wetlands and beels will be investigated.

## (xi) Effect on Wetlands / Beels within the Subproject

#### Operation Phase

- 282. **Impacts.** There are no wetland which has direct connection with the Brahmaputra River along the subproject area. The other wetlands located in the subproject area including Sonai beel which is a cluster of natural lakes namely Nandini, Mer, Sonai, Raumari, Dobarani, and Patiabandha beel and is approx. 2.780 km 5.500 km from the subproject interventions. There are also a number of oxbow lakes that are formed due to meandering of the Kalong and Pakariya/Pokoriya and Kalong rivers like Charan beel, MoriKalong etc. These two wetlands/beels are in the outskirts of Morigaon town and approx. 18-20 km away from the subproject's interventions. These shall thus not be affected by the proposed project activities.
- 283. With the flood protection measures in place, farmers may use more fertilizers and grow more crops in the fields. The fertilizers and pesticides could reach the wetland as the land slopes towards the latter. This increases the tendency of eutrophication in the wetlands. The flood water is essential to the wetlands for flushing the pollutants in the wetlands.
- 284. **Mitigation Measures.** Since, various terrestrial and aquatic wildlife species depend on the wetlands, due care shall be taken to ensure that no direct or indirect impact like siltation orflow of waste/debris is caused to any wetland located in the close vicinity of project construction activities.

#### (xii) Water Quality

# **Construction Phase**

285. **Impacts**. The major source of surface water pollution during project construction phase in the Morigaon subproject area will be sewage and wastewater generated from labor camps as well as workshop areas. The project implementation period is estimated for a period of 6 years. The contractor is expected to hire the local unskilled and semiskilled laborers, while the bulk of the skilled laborers are expected to be migrant. For the outside laborers the contractor will establish a labor camp and it is expected that 100 – 200 laborers shall stay in each construction/labor camps. Central Public Health & Environmental Engineering Organization (CPHEEO) recommends a maximum of

- 135 LPD (0.135 KLPD)<sup>44</sup> of water for domestic use. It can be safely assumed that about 80% of the water supplied will be generated as sewage. Thus, total quantum of sewage generated is expected to be of the order of 108 LPD (0.108 KLPD). However, it may pollute land and other nearby water bodies if discharged untreated, especially during the low flow season.
- 286. As per the primary monitoring data conducted by FREMAA no arsenic and fluoride pollution are noticed either in river water or ground water in the Morigaon subproject area. Hence no impact of arsenic is anticipated.
- 287. As significant quantity of groundwater is not likely to be extracted as part of this project, any appreciable quantitative impact on ground water because of the construction activities is also ruled out. Impact on ground water quality is not likely due to the project activities as the wastewater generated from the project will be trapped for treatment before it will discharge/ percolate from the project sites.
- 288. **Mitigation Measures**. Septic tanks shall be provided in each camp to treat the domestic sewage. Provision of mobile toilets also shall be considered with the provision of channeling the sewage to septic tank in a closed loop system. Discharge of untreated domestic sewage to the Brahmaputra River or to any natural waters will not be permitted. No debris shall be dumped in the water bodies including Brahmaputra River.

#### Operation Phase

289. **Impacts.** No impact is anticipated due to the project in this phase.

### (xiii) Climate

## **Construction Phase**

- 290. **Impacts.** Short term impact in terms of minor increase in temperature may happen in the immediate vicinity of the embankment due to cutting of of trees located within the project intervention zone in the Morigaon subproject area. However, most of these trees and grasses belong to fast-growing species like Simul, Bamboo (grasses) and the like.
- 291. The impact of climate change screening is based on the geographic data set, compiled from the latest scientific information on current geological, climate and related hazards together with projected changes for the future where available. These data are combined with the project's sensitivities to hazard variables, returning information on the current and potential future risks is medium. High flood is expected in future.
- 292. **Mitigation Measures**. The maximum possible efforts must be made for minimizing cutting of the trees while designing the embankment. The project will adopt a policy of compensatory tree plantation of planting 10 trees against each tree cut this is over and above compensatory plantation as per the state government policy.<sup>45</sup> Special design consideration were made keeping water level rise due to climate change.

## **Operation Phase**

293. **Impacts.** No direct impact is anticipated on the climate of the study area due to the proposed Morigaon subproject. However, changes in the catchments area of the river and extreme events due to possible climate change (global warming) can have indirect impacts on project and project

<sup>&</sup>lt;sup>44</sup> Government of India, Ministry of Housing and Urban Affairs, Central Public Health & Environmental Engineering Organisation (CPHEEO). 1999. Manual on Water Supply and Treatment. https://cpheeo.gov.in/upload/uploadfiles/files/3 40.pdf

<sup>&</sup>lt;sup>45</sup> The rate of compensatory afforestation as per Assam Govt guidelines is 1:3.

- area. With respect to the proposed project, climate change can play a major role due to its implications on water resources, water availability, and inland/fresh water wetlands.
- 294. During the AIFRERMIP tranche 2, India's Initial National Communication (Natcom 1) Project's data was studied to understand the climate change impacts on water resources of the entire country. It was found during the study that climate change impacts for inland wetlands depends on a number of variables which includes temperature increase, evaporation rate, precipitation changes in the catchment area etc. and is a very complex issue. It was established that an increase in temperature shall alter the thermal cycles of lakes, oxygen solubility and other compounds, and thus affect the ecosystem and thus an increased evaporation of water and reduced inflow from rainfall could damage the wetlands.
- 295. General Circulation Model (GCM) projections (by HadCM2) for India indicate an increase in precipitation by up to 30% for the north-eastern region in addition to a relatively moderate increase in temperature of about 2°C by the period 2041-2060. This could increase the incidence of flooding in the Brahmaputra basin. Since, there are divergent views on the above findings; these cannot be taken into consideration for any design change at this stage till more specific and dependable information related to climate change effect on river hydrology in this region is available.
- 296. **Mitigation Measures**. The likely impact framework shown above is generalized. However, more information needs to be collected based on newer studies and monitoring data. The flood pattern needs to be closely analyzed during proposed life span of the embankment and take appropriate timely protective measures in case the flood levels increase due to climatic changes.

### (xiv) Air Quality

- 297. **Impacts**. The ambient air quality of the Morigaon subproject area is good and the levels of PM<sub>2.5</sub>, PM<sub>10</sub>, CO, SO<sub>2</sub> and NO<sub>2</sub> are under the limits as per National Ambient Air Quality Standard (NAAQS) for air pollutants as per Table 5-16 While various construction activities will increase the ambient air quality, but the level is likely to remain within the prescribed standards.
- 298. During the construction phase, there will be two main sources of air emissions, i.e., mobile sources and stationary sources. Mobile sources are mostly vehicles involved in construction activities, whereas emissions from stationary sources include construction equipment and machinery, batching plants, diesel generator sets, excavation/grading activities etc. In addition to these, fugitive emissions will also form a major proportion of air pollution in the form of particulate matter from storage and handling of construction material.
- 299. Fugitive dust sources associated with construction phase include vehicular traffic generating fugitive dust on paved and unpaved roads and aggregate handling.
- 300. The emission of particulate matter during the construction phase will be generated from the activities like clearing and grubbing, earthworks, movement of stone aggregates, road dust emissions etc. In addition to that emissions from various construction machinery fueled by diesel and from mobile source will be in the form of PM<sub>10</sub>, VOC, CO, NO<sub>X</sub> and SO<sub>2</sub>. The emissions from stationary and mobile diesel engines with respect to their working/movement are presented in table below:

Table 6-2: Exhaust Emissions for Stationary and Mobile Machinery

Source	PM <sub>10</sub>	VOC	СО	NOx	SO <sub>2</sub>
Diesel Exhaust emissions (idle)	0.043 g/min	0.208 g/min	1.57 g/min	0.917 g/min	18.8 g/l
Diesel Exhaust emissions (idle)	0.4 g/mile	3.18 g/mile	18.82 g/mile	8.5 g/mile	18.8 g/l

**Source:** ADB. India: AIFRERMIP Project 2, IEE Report (Palasbari Subproject - Palasbari and Gumi Reach, Kamrup District). May 2018

- 301. **Mitigation Measures**. Batching plants shall be located away from the populated areas like Bhuragaon Rev.Town and be fitted with the air pollution control devices, the emission shall meet Pollution Control Board standards. Further, the batching plants must be sited at least 1 km in the downwind direction from the nearest human settlement.
- 302. It shall be ensured that the dust emissions from the crusher and vibrating screen of the stone quarries, if new ones are opened and operated for the project, do not exceed the standards. For procurement of the material from the market/third parties the contractors shall ensure that the material is procured from the legal complaint sources. The compliance certificates (i.e. valid CTO of crusher, EC of mines and other permits) the approved third parties shall be submitted to the Engineer by the contractor before commencing the procurement of material.
- 303. Vehicles delivering loose and fine materials like sand and fine aggregates shall be covered to reduce spills on existing road. Water may be sprayed on earthworks, on a regular basis. During and after compaction of the sub-grade, water will be sprayed at regular intervals toprevent dust generation.
- 304. The following mitigation measures will also be taken to mitigate the dust entrainment and fugitive emissions from the various sources in the Morigaon subproject area:
  - Covering of loads in trucks, and the paving of access areas are examples of preventive measures. Mitigation measures including sprinkling of the on the dust prone work areas and construction yard with water is recommended at regular interval to arrest dust
  - Redistribution of loose material onto the travel lanes will produce a short-term increase in the emissions. In general, preventive controls are usually more cost effective than mitigation controls
  - Regular maintenance of machinery and equipment will be carried out
  - Ambient air quality monitoring shall be carried out during construction and the first 3 years
    of operation phase as per the Environmental Monitoring Plan (EMoP) through NABL
    accredited/MoEF&CC recognized laboratories and the test reports shared with the Engineer
    and reported in the periodic Environmental Monitoring Reports (EMR). If monitored
    parameters are above the prescribed limits, suitable control measures must be taken
  - Care shall be taken to keep all material storages adequately covered and contained so that they are not exposed to situations, where winds on site could lead to dust/particulate emissions
  - Fabrics and plastics for covering piles of soils and debris is an effective means to reduce fugitive dust from the material stores/warehouses
  - Spills of dirt or dusty materials shall be cleaned up promptly so that the spilled materials do not become a source of fugitive emission
  - All slopes and embankments will be turfed as per best engineering practices to help minimize
    the dust generation during operation. Plantation along the embankment shall be maintained.
    AADB shall pilot the NbS on the selected embankments under this project and the model will
    be replicated at a later date
  - Speed restrictions shall be maintained for the construction vehicles while travelling on unpaved roads. The contractor shall also maintain the access roads regularly by way of (a) paving or (b) adding gravel or slag to a dirt road

#### Operation Phase

305. **Impacts.** The prime source for air pollution in the Morigaon subproject area during operation phase will be the vehicular movement on the road on top of the embankment, which will be used for transportation by general public as well as for maintenance of the embankment. However, during

the operation phase, the embankment will be strengthened and will be covered with turf and construction of paved roads by PWD will reduce the fugitive emissions. Due to all these developments, impact on air quality during operation phase will beneficial.

306. **Mitigation Measures**. Plantation along the existing embankments and turfing on the embankment slopes in the Morigaon subproject area should be maintained, and their survival rates should be monitored. In addition to that regular maintenance of the road on the top of existing embankment as well as connecting roads shall be done for reducing fugitive emissions.

#### (xv) Noise

#### **Design and Construction Phase**

- 307. **Impacts.** During construction phase, noise will be generated from various activities such as clearing and grubbing, excavation, earthworks, borrow works, etc. The general noise levels during construction phase such as due to working of heavy earth moving equipment and machineries installation may sometimes go up to 100 dB(A) or more at the work sites. As per the proposed plan and given the nature of the work, manual labor is likely to be preferred with limited use of machinery.
- 308. Considering expected noise levels during construction phase, it has been assumed that all these equipment generate noise from a common point. As per studies conducted for AIFRERMIP Tranche 2, an increase in noise levels due to operation of various construction equipment is expected to increase the noise level from 100.3 dB (A) at a distance of 1 m to 52.4 dB (A) at a distance of 250 m from the sources. The increase in noise levels due to operation of various equipment is presented in table below.

Distance (m)	Ambient Noise Levels dB (A)	Increase in Noise Level dB (A)	Increase in Ambient Noise Level dB (A)
1		100.3	49.3
10		80.3	29.3
50		66.3	15.3
100	51.0	60.3	9.3
150		56.8	5.8
200		54.3	3.3
250		52.4	1.4

Table 6-3: Increase in Noise Levels due to Operation of various Construction Equipment

**Source:** ADB. India: AIFRERMIP Project 2, IEE Report (Palasbari Subproject - Palasbari and Gumi Reach, Kamrup District). May 2018. https://www.adb.org/projects/documents/ind-38412-033-iee-0

- 309. In addition to the above, there will be significant increase in vehicular movement for transportation of construction material. At present, vehicular movement near the project site comprises predominantly of two wheelers and some single axle vehicles (mainly official/private vehicles). During construction phase, the increase in vehicular movement due to movement pf construction vehicles is expected to increase multifold. However, some movement of the construction materials is proposed to take place through the river using barges which shall be procured by WRD.
- 310. During construction phase, thus an increase in noise level is expected. However, the increase in noise levels will be localized, temporary in nature and mostly will be during daytime only.
- 311. **Mitigation Measures**. Following noise control measures shall be adopted, and included in the civil work contracts:
  - Site Controls: Stationary equipment shall be placed along uninhabited stretches meeting the National Noise Quality standard, particularly for residential areas (Category C) and silence

zones (Category D: hospitals, educational institutions, courts, religious places, etc.). In case the noise levels are not meeting the norms, the Engineer shall guide the contractor to adopt and establish the required measures as per the norms and as stipulated in the EMP; (i) maintain the required distance of least 150m (Category C) and 250m (Category D), (ii) to make use of appropriate temporary noise barriers especially near noise sensitive receptors identified near the construction zone

- Construction activities shall be prohibited between 9.00 pm and 6.00 am near residential areas throughout the subproject stretch
- Appropriate PPE devices like ear plugs or ear muffs will be provided to the workers operating in the vicinity of high noise generating machines
- Construction equipment and machinery shall be fitted with silencers and regularly maintained
- Regular noise monitoring measurements shall be carried out as per the EMoP
- Use of manual labor where ever feasible over machines shall be encouraged

#### Operation Phase

- 312. **Impacts**. The prime source of noise pollution during operation phase will be the vehicular movement. However, as the roads will be paved and will provide smooth traffic movement, the impact due to vehicular movement will be less significant.
- 313. **Mitigation Measures**. Adequate signage shall be provided restricting the use of pressure horn particularly in near noise sensitive locations e.g., schools, hospitals and populated areas. Noise measurements shall be carried out along the road to ensure the effectiveness of mitigation measures. Tree barriers between the road and village, semi urban and urban area shall be developed in a layered manner as suggested under air environment mitigation measures.

# (xvi) Terrestrial Ecology

# > Disturbance to Vegetation

#### Design and Construction Phase

- 314. **Impacts**. There would be no major impact on terrestrial flora except cutting of trees during project intervention in the Morigaon subproject area. There is no diversion of forest land in the Morigaon subproject area. There is presence of Pobitora WLS, which is around 3.22 km from the subproject interventions and Orang NP, which is within 5-10 km from the Morigaon subproject on the northern bank of the Brahmaputra River. No works are proposed in the PA area and no negatve impacts are envisaged on any of the PA. The proposed works shall be beneficial in arresting the erosion of areas adjoining Pobitora WLS areas. The natural terrestrial ecosystem has already been damaged by the heavy floods and erosions in the past in this area. The present vegetation is primarily planted by the locals and can be easily compensated by afforestation program. It is expected that with the compensatory plantation of 1:10 and prevention of further destruction of vegetation from erosion due to the project interventions, the proposed project shall help to improve the terrestrial biodiversity of the area.
- 315. The major species that likely to be affected due to the Morigaon subproject interventions are Semal (Bombax ceiba), Teak (Tectona grandis), Jackfruit (Artocarpus heterophyllus), Betel nut (Areca catechu), Date (Phonix sylvestris), Banana (Musa sp.), Coconut (Cocos nucifera), Peepal (Ficus religiosa), Cluster Fig (Ficus glomerata), Mango (Mangifera indica), various species of bamboo (Bambusa balcooa, Bambusa tulda, Melocanna hamiltonii, Dendrocalamus giganteus) etc.
- 316. **Mitigation Measures**. Efforts shall be made to minimize the tree loss. Provision shall be made for planting trees in a ratio of 1:10 per tree cut. Plantation program shall run parallel to the

construction activity. Indigenous and existing vegetation like those impacted including various species of Bamboo, Jackfruit, Ficus, Mango and Semal shall be preferred. Afforestation shall be undertaken with community participation.

# Operation Phase

- 317. **Impacts.** No direct impact is anticipated during operation stage except accidental damages or absence of tree management.
- 318. **Mitigation Measures**. Arrangement shall be made for effective tree management to ensure survivability of the tree plantation. AADB along with the social forestry wing of the Forest Department may be involved in this program. A tree survivability audit shall also be conducted at least once in a year to assess the effectiveness of the program.

# (xvii) Habitat Fragmentation and Destruction

# Construction & Operation Phase

319. **Impacts & Mitigation Measures.** No habitat fragmentation and destruction are envisaged due to the project activities in the Morigaon subproject reach. Thus, no measures are proposed.

# (xviii) Animal Distribution / Migratory Route

# **Construction Phase**

- Impacts. There is no migratory route of terrestrial mammalian wildlife species in the project stretch and thus no impacts are envisaged. Winter migratory birds may also use the riverine charland / islands / sand bars and some impacts may be envisaged like poaching by construction laborers. River Dolphins and other aquatic animals use the river for movement from one stretch to other. The River Dolphins are reportedly found mainly in the main channel of the Brahmaputra River and the proposed anti-erosion and flood protection works shall be limited within 30m of the river banks. However, river dolphins have developed a unique side swimming behavior which is an adaptation to help them navigate through shallow waters, thus, it may be likely that these Dolphins can occasionally venture within 30m of the riverbanks 46 during the lean season, and thus get impacted by the construction works. No impacts are envisaged, even if the river Dolphins enter the secondary channels close to the riverbanks. The only impacts that are probable are that of accidental hitting by the barges that shall carry materials for the project and being stuck in the shallow waters. However, the Dolphins have capacity of echolocation as validated by Herald, E. S., et al (the same paper referred in the footnote) and hence the probability of the Dolphins getting accidentally hit by the barges is very low. Similarly, the probability of getting stuck in the shallow water near the banks is also less. No or minimal impacts on the movement and migration routes of the aquatic animals and avifauna are envisaged.
- 321. **Mitigation Measures**. In case of accidental trappings of the Dolphins due to construction works in the shallow water, the wildlife department shall be immediately contacted for necessary actions. Poaching, hunting and fishing by the construction workers shall be strictly prohibited and awareness workshops for the laborers shall be conducted by the contractor. All care shall be taken to ensure that construction waste does not find its way to water and pollute it. Care shall also be taken to ensure that channels are not permanently obstructed during the construction period in any way outside the work zone. If river dolphins are sighted in the secondary channels near to the riverbanks, during the construction period, works shall be temporarily suspended till the dolphins move out into the main channel. The sightings of the Dolphins shall be recorded and the wildlife department shall also be intimated.

<sup>46</sup> Herald, E. S., Brownell, J. R. L., Frye, F. L., Morris, E. J., Evans, W., E., & Scott, A. B. (1969). Blind river dolphin: first side-swimming cetacean. Science, 166, 1408-1410.

-

## **Operation Phase**

322. **Impacts.** No impact is anticipated during operation stage with regards to animal distribution and migration.

# (xix) Endangered Species

### **Design and Construction Phase**

- 323. **Impacts.** No negative impact is anticipated on any endangered species as the works shall be restricted on the river banks. As per information made available from IBAT <sup>47</sup>, there are 110 IUCN red listed species within 50 km radius of the project area. These includes 14 CR (1 floral, 7 avian, 5 reptilian and 1 mammalian species), 35 EN (1 floral, 1 Arthropoda, 9 reptilian, 2 Pisces, 9 avian and 13 mammalian species) and 61 VU species (4 floral, 1 Arthropoda, 9 reptilian, 6 Pisces, 23 avian and 18 mammalian species).
- 324. **Mitigation Measures**. In case of accidental trappings due to construction works or sightings of the endangered species, the wildlife department shall be immediately contacted for necessary actions. Poaching, hunting and fishing by the construction workers shall be strictly prohibited and awareness workshops for the laborers shall be conducted by the contractor. All care shall be taken to ensure that construction waste does not find its way to water and pollute it. Care shall also be taken to ensure that channels are not permanently obstructed during the construction period in any way outside the work zone.

# (xx) Aquatic Ecology

> Effect on Fishing Activities / productivity

## **Design and Construction Phase**

- 325. **Impacts.** There are no major fish landing sites in the Morigaon subproject area hence fishing activities and productivity will not be disturbed during the project implementation period. Locals were found to be fishing on the bank of the river with bamboo poles and nets and also using boats to lay nets across the smaller channels. Temporary flushing of the fish species towards the deeper part of the river may happen during the anti-erosion and flood protection works. The construction work will not affect the fish activity in the river as they move with the river current. The construction activity may increase the turbidity on the bank temporarily, however the impact is temporary and reversible.
- 326. **Mitigation Measures**. Adequate provision shall be made in the design to ensure access to the temporary ghats. Adequate requisite facilities shall be restored or maintained for undisturbed movement of the fisherman. During the construction, the contractors must provide a clear signage to guide which areas that fishing boat should not pass by or make a temporary landing.

## **Operation Phase**

327. **Impacts.** No impact is anticipated during operation stage with regards to fish activities.

#### > Effect on Riverine Dolphins

#### **Construction Phase**

328. **Impacts.** The primary studies conducted for the present Morigaon subproject have noted that the river dolphins have been reported by local fishermen during monsoon within 100m – 1 km of the river bank in the Mikirgaon section & during dry season in the Gagalmari – Garubandha

<sup>&</sup>lt;sup>47</sup> IBAT Proximity Report. Generated under licence 5840-42046 from the Integrated Biodiversity Assessment Tool on 14 April 2023 (GMT). www.ibat-alliance.org

section where anti-erosion and flood protection works are proposed. Thus, these are found in the main and deep-water channel of the Brahmaputra River. A technical study report for IUCN estimated 24 dolphins at the best in between Tezpur to Guwahati stretch of the Brahmaputra River (where the subproject district of Morigaon is located).<sup>48</sup> The River Dolphins are reportedly found mainly in the main channel of the Brahmaputra River and the proposed anti-erosion and flood protection works shall be limited within 30m of the river banks. However, River Dolphins have developed a unique side swimming behavior which is an adaptation to help them navigate through shallow waters, thus, it may be likely that these Dolphins can occasionally venture within 30m of the riverbanks during the lean season, and thus get impacted by the construction works. No impacts are envisaged, even if the river Dolphins enter the secondary channels close to the riverbanks. The only impacts that are probable are that of accidental hitting by the barges that shall carry materials for the project and being stuck in the shallow waters. However, the Dolphins have capacity of echolocation as validated by Herald, E. S., et al (the same paper referred in the footnote) and hence the probability of the Dolphins getting accidentally hit by the barges is very low. Similarly, the probability of getting stuck in the shallow water near the banks is also less. No or minimal impacts on the movement and migration routes of the aquatic animals and avifauna are envisaged.

329. **Mitigation Measures**. Works shall be limited to 30m from the river banks into the low flow level (LFL) of the river channels. The reported sightings of the dolphin are at a distance and away from the river banks mainly in the main channel of Brahmaputra River. In case, River Dolphins are sighted in the secondary channels near to the riverbanks, during the construction period, works shall be temporarily suspended till the dolphins move out into the main channel. No works are to be done during the monsoon season. In case of accidental trappings of the Dolphins due to construction works in the shallow waters, the wildlife department shall be immediately contacted for necessary actions. The sightings of the Dolphins shall be recorded and the wildlife department shall also be intimated.

# (xxi) Migratory Routes

#### Design and Construction Phase

330. **Impacts.** There is no migratory route of fishes in the Goalpara subproject area, which can be affected due to the proposed project. The migratory fish species like Hilsa (anadromous) <sup>49</sup> and Anguilla (catadromous) <sup>50</sup> migrate through the main channel of the river i.e., through the deeper zones of the river. Therefore, project will not have any impact on the migratory route of these fishes. Other fish species like *Crossocheilius spp., Tor spp.* also show only local migration from upper to lower reaches of the river, but these also normally migrate in the deeper zone of the river. The construction works involved in the project will not have any effect on the migratory routes.

# (xxii) Effect on Spawning and Breeding Grounds

# **Design and Construction Phase**

331. **Impacts**. Studies conducted during the AIFRERMIP project have observed that all fish species do not breed in same place. Breeding grounds varies from fish to fish as well as location. It has been reported in the AIFRERMIP project IEE reports that most of the riverine smaller fish species, prefer the shallow courses of river for breeding and spawning. Some fish species like *Channa spp., Labeo spp.* and major carps prefer wetlands and beel for breeding. Fish spawning

<sup>&</sup>lt;sup>48</sup> Wakid, A. & Braulik, G. (2009): Protection of endangered Gangetic dolphin in Brahmaputra River, Assam, India. Final report to IUCN-Sir Peter Scott Fund. Pp 44.

<sup>&</sup>lt;sup>49</sup> Migration of fish from sea to fresh water for breeding.

<sup>&</sup>lt;sup>50</sup> Fish that lives in fresh water and breeds in sea.

- seasons also vary from fish to fish. However, most normal seasons for almost 80% of fish species starts from April and ends in August (i.e., during pre-monsoon and monsoon seasons).
- 332. Increase in siltation due to construction activity in the Morigaon subproject area particularly during the breeding season, may disturb the breeding activities. However, anti-erosion works shall primarily be executed in the river bed and LFL area during the winter season.
- 333. **Mitigation Measures**. The construction of the anti-erosion works in the Morigaon subproject area shall primarily be executed in the river bed and LFL area during the winter season. The construction activity in the river bed shall be prohibited during the breeding period of April to August. All care shall be taken to ensure that construction waste does not find its way to water in these area and cause pollution.

#### **Operation Phase**

334. **Impacts.** No impact is anticipated during operation stage with regards to fish activities.

## (xxiii) Effect on Pond Fisheries

### Design and Construction Phase

- 335. **Impacts**. No pond fisheries activities were found along the proposed project intervention area. However, pond fisheries are found in the study areas in Morigaon District. The current productivity of these places is low. Once flood scenario is stabilized, siltation problems will be minimized, and the fish productivity of these areas will be improved.
- 336. **Mitigation Measures**. The fish productivity can be improved substantially with use of better fish culture and increasing the capacity of fish ponds as well institutional strengthening support. Fish productivity audit may also be undertaken to assess the effect of institutional support.

# (xxiv) Socio Economic

## Construction & Operation Phases

- 337. **Impacts & Mitigation**. A large number of households are affected by flood and erosion. The proposed project will bring relief to the entire population in this Morigaon subproject area. The subproject will also provide employment to a large number of people during the construction period and thus will boost the local economy as small businessmen and entrepreneurs will provide the daily needs of the workers and officers of the proposed subproject.
- 338. With the stabilization of the area and prevention of land loss due to erosion every year, land availability for multiple crops will increase bringing positive impact on the local economy. Since the Morigaon subproject interventions shall have a positive impact on the socio economics of the area, no mitigation measures are warranted.

# (xxv) Land Acquisition and Resettlement

#### Design, Construction & Operation Phases

- 339. **Impacts.** The land acquisition and resettlement impacts are likely triggered in both the antierosion works, flood protection works, and the new embankment constructions involving both legal title holders and squatters.
- 340. **Mitigation Measures**. The Resettlement Plan (RP) prepared parallelly for the Morigaon subproject shall cover the details of the households likely to be affected and compensation to the affected persons as applicable per ADB SPS, national and state laws.

### (xxvi) Social conflict

#### **Construction Phases**

- 341. **Impacts.** Most of the unskilled and semi-skilled workers will be from the local areas with some skilled migrant workers for which contractor may establish a labor camp. They may conflict in culture and lifestyle and compete with local laborers over some job opportunities and may also create potential health issues such as human immunodeficiency virus/acquired immunodeficiency syndrome (HIV/AIDS).
- 342. **Mitigation Measures**. Early consultations will be made by the contractor with the local communities of the Morigaon subproject area to determine the appropriate location of work camp sites. The contractor shall ensure that all migrant laborers are housed in the labor camps. Preference shall be given to locals for employment as unskilled and semi-skilled workers. All migrant workers will undergo workshop/briefings to sensitize them on local culture and lifestyle awareness. Appropriate measures for addressing potential health issues such as HIV/AIDS shall be taken as stipulated in the EMP.

# (xxvii) Establishment and Operation of Construction Camps and Workers Facilities

- 343. **Impacts.** It is likely that the contract may employ some skilled workers from outside subproject area, and therefore may provide temporary workers accommodation during the construction phase. Proper provision and maintenance of facilities is necessary for proper living conditions and avoid health, environment and safety issues. Workers camps may also have adverse impacts on surrounding communities. Operation of construction camps can cause temporary air and noise pollution from machine operation, water pollution from storage and use of fuels, oils, solvents, and lubricants. Potential impacts are negative but short-term and reversible by mitigation measures.
- 344. **Mitigation Measures.** Ensure conditions of livability at work camps established for the Morigaon subproject are maintained at the highest standards possible at all times; living quarters and construction camps shall be provided with standard materials (as far as possible to use portable ready to fit- in reusable cabins with proper ventilation); thatched huts, and facilities constructed with materials like GI sheets, tarpaulins, etc., shall not be used as accommodation for workers; accommodation shall meet the IFC standards for workers accommodation. Which include: provision of safe housing, availability of electricity, plumbing, water and sanitation, adequate fire protection and dormitory / room facilities; accommodation shall be in the range from 10 to 12.5 cubic meters (volume) or 4 to 5.5 square meters (surface) per worker, a minimum ceiling height of 2.10 meters; a reasonable number of workers are allowed to share the same room (standards range from 2 to 8 workers); workers with accompanying families shall be provided with a proper and safe accommodation. Prohibit employees from poaching wildlife and cutting of trees for firewood;

# (xxviii) Establishments

**Design and Construction Phase** 

345. **Impacts**. A number of houses and establishments are located close to the proposed project interventions in Morigaon District and some shall be directly impacted and shall be required to be relocated. The RP prepared for the subproject shall cover the details of the properties likely to be affected and compensation to the affected properties as applicable per ADB SPS, national and state laws. Various educational, physical or religious properties are located close to the project area and may be affected partially or fully due to project. The summary is provided in table below:

<sup>&</sup>lt;sup>51</sup> https://www.ifc.org/wps/wcm/connect/topics\_ext\_content/ifc\_external\_corporate\_site/sustainability-at-ifc/publications/publications\_gpn\_workersaccommodation

Table 6-4: Educational and Religious properties Impacted in Subproject interventions

Facility	Impacted
Educational institutes	1
Temples	3
Govt. properties	1
Miscellaneous CPRs (toilet of temple)	1

Source: Project Census Survey, 2023

346. **Mitigation Measures**. Efforts shall be made to prevent any relocation or demolition of these establishments, unless absolutely required. Where required, the social infrastructure shall be rehabilitated taking account of social and cultural values in consultation with the local community and district/local administrations. Temporary noise barriers will be installed close to school and place of worships during the construction stage at Morigaon subproject.

# (xxix) Archaeological Sites to be impacted

347. **Impacts.** There is no ASI protected archaeological sites located within 500m of the proposed subproject reaches in Morigaon District and thus there shall be no impact due to the proposed project interventions. Any chance findings shall be immediately reported to the PIU, PMU and district administrations and necessary measures directed by the Engineer shall be implemented. A chance find protocol shall be prepared (sample is provided Appendix 12).

# (xxx) Places of Pilgrimage and Tourism to be impacted

348. There is no pilgrimage or tourist spot along the Morigaon subproject intervention area. In fact, with the strengthening of embankment and improvement of roads will have positive impact on the accessibility of the villages along the reach.

### (xxxi) Water Supply and Sanitation

#### Construction & Operation Phase

- 349. **Impacts**. Local residents are dependent on ground water for meeting their drinking water supply. The quality of ground water in the project reach was found fit for drinking purposes. The proposed subproject activities are not likely to affect the water supply of the area. They do though use the river water for other domestic purposes including washing and bathing.
- 350. Sanitation facilities are poor in the Morigaon subproject area especially in the rural areas. Drinking water and sanitation becomes one of the major problems during floods. Another problem in the embankment construction is that it complicates the draining of runoff water from the countryside to the riverside. The need for disposal sites should be considered in the design of the embankment. The geo-bags and other material used by the WRD as emergency flood protection measures needs to be properly disposal.
- 351. **Mitigation Measures**. Awareness should be created among the residents about the upkeep of the embankment. Garbage generated during construction and especially at construction camps shall be collected at designated locations. The contractor may tie up with the local municipal authorities for disposal of the municipal wastes. Incineration of wastes shall be prohibited. Construction labor camps shall have toilets along with septic tanks. The proper disposal of the geobags and other material used earlier by WRD as temporary anti-erosion and flood protection measures shall be ensured contractor as stipulated in the EMP. During operation phases, encroachment and squatters shall be prevented by WRD with active assistance of the district

administration.

## (xxxii) Accidents and Safety

# **Design and Construction Phase**

- 352. **Impacts.** The risks associated with the proposed Morigaon subproject are minimal. However, roads being narrow near the subproject interventions, efforts shall be made that no hazardous traffic conditions are created due to construction vehicle movement. Locals may out of curiosity crowd around the construction camp and zones and get hurt.
- 353. **Mitigation Measures**. The construction zones and the camps in the Morigaon subproject shall be barricaded and proper fences provided. Drivers shall be provided adequate trainings to drive in narrow roads. Adequate lighting and signage (including road signages) to be provided at the construction sites to aware the locals of the dangers. All signage shall be in multiple language (Assamese, Hindi/Bengali besides English, if Engineer desires). Speed limits shall be prescribed for construction vehicular movement on the access road to avert the accidents.
- 354. The workers shall be provided with necessary personal protective equipment and a first aid unit including adequate supply of dressing materials, transport means, nursing staff and an attending doctor, shall be available at each construction site. Regular health checkup camps to be organized at a frequency defined in EMP. Mandatory health checkups of laborers to be done during joining and periodically during the construction phase.

# **Operation Phase**

- 355. **Impacts.** Due to improved road condition on the upgraded embankment, drivers may have tendency to drive fast on embankment road resulting in accidents.
- 356. **Mitigation Measures**, Speed limits shall be prescribed for vehicular movement on the embankment road to avert the accidents. Adequate signage and light reflectors shall be placed along the road side.

### (xxxiii)Navigation

#### Design and Construction Phase

- 357. **Impacts.** This river section under Morigaon subproject area is navigated by people for moving from one place to another located at river bank and moving to char lands for fishing & farming. They use small motor boats and fish landing sites or *ghats* for these movements. These landing sites/*ghats* could be temporarily disturbed due to subproject activities. However, there will not be any impact on the general navigability of the river due to the project since project activities are limited to river bank and beyond.
- 358. **Mitigation Measures**. During construction phase, contractors shall be required to provide alternate landing sites (*ghats*) with berthing facilities, access, and other common infrastructure, as part of the tender documents. In places the riverbank protection will provide steps to facilitate landing of local boats in support of trade and river crossings in the Morigaon subproject area.

#### (xxxiv)Occupational Health and Safety Plan due to COVID 19 Pandemic

- 359. **Impacts.** Though the effect of COVID 19 pandemic has subsided in the India but the threat remains that COVID 19 outbreak may reoccur. In case of recurrence of the COVID 19 outbreak in India the local community members involved in project activities may be at a heightened risk of virus exposure.
- 360. **Mitigation Measures.** Project shall also adhere to necessary protocols in response to infectious diseases such as the corona virus disease (COVID-19) consistent with the guidelines of relevant government healthcare agencies and the World Health Organization. Ensure that the

Morigaon subproject related staff at all levels are appropriately vaccinated. Ensure project staff, consultants, contractors, and workers have in their mobile devices the Aarogya Setu App, which is a mobile application developed and recommended by the Government of India to proactively reach out to and inform the users of the app regarding risks, best practices and relevant advisories pertaining to the containment of COVID-19. In case of the recurrent outbreak of the pandemic mandatory isolation of the personnel or workers, either asymptomatic or showing symptoms, who have had direct contact with anyone tested positive for COVID-19. The isolation procedures issued by the government shall be followed along with proper disposal of used PPE following guidelines and procedures issued by the government.

# B. Summary of Impacts

361. Almost all the impacts are occurred during the construction period and the physical intervention associated with the civil works are not significant, therefore, the environmental impacts are temporary and reversible. With implementation of proposed mitigation measures, most of the impacts will be minimized, and no residual and cumulative impact is expected.

#### VII. PUBLIC CONSULTATION AND INFORMATION DISCLOSURE

#### A. Overview

362. The active participation of stakeholders including local community, NGOs/CBOs, and the media in all stages of project preparation and implementation is essential for successful implementation of the project. It will ensure that the subprojects are designed, constructed, and operated with utmost consideration to local needs, ensures community acceptance, and will bring maximum benefits to the people. Public consultation and information disclosure are a must as per the ADB policy.

363. Most of the main stakeholders have already been identified and their representatives consulted during preparation of this IEE, and any others that are identified during project implementation will be brought into the process in the future. Primary stakeholders in the subproject are local residents, farmers, shopkeepers, and business people who reside and work nearby embankments of Brahmputra River, particularly where anti-erosion and river protection works are proposed under this subproject. The secondary stakeholders are the government and utility agencies responsible for provision of services in project area, PCBA, Forest and Wildlife Department, Agriculture and Fisheries departments, Brahmaputra Board, Assam Inland Waterways Transport Development Society (AIWTDS), Assam Rural Infrastructure and Agricultural Services (ARIAS) Society, Assam Agribusiness and Rural Transformation Project (APART), Assam Project on Forest and Biodiversity Conservation Society (APFBCS) etc., NGOs and CBOs working in the area (i.e. BOSCO Reach Out (Don Bosco), TERI-NERC, Aide et Action and Gramya Unnayan Sanstha). Both primary and secondary stakeholders were consulted during the preparation of this IEE.<sup>52</sup>

364. Public consultation meetings were held at few of the proposed project intervention locations. Consultations were carried out in April 2023 in the project areas. Stakeholder's consultations were also held on in between February - April 2023 with the Forest & Wildlife department, Pollution Control Board Assam, Agriculture & Fisheries department, Botany and Zoology departments of Guwahati University, Chief Wildlife Warden and Member Secretary of Assam Biodiversity Board.

## **B. Public Consultation**

365. ADB's SPS requires that FREMAA carry out consultations with affected people and other concerned stakeholders and facilitate their informed participation. Meaningful consultation goes beyond information disclosure. It involves two-way communication between FREMAA and the affected communities and stakeholders, and active participation of affected communities and stakeholders in project design and implementation. Consultations includes presentations on environmental impacts, benefits, mitigation measures and project interventions

366. The public consultation and disclosure program are a continuous process throughout the project implementation, including project planning, design and construction.

# 1. Consultation during Project Preparation

367. Institutional consultations were conducted with the relevant governmental departments such as, Forest and Wildlife Department, Guwahati University, Brahmaputra Board, AIWTDS, ARIAS, APART and APFBCS. The subproject proposals are formulated in consultation with WRD, FREMAA

<sup>&</sup>lt;sup>52</sup> including various departments of Guwahati University, community in general, forest & wildlife department, fisheries and agriculture department, PCBA, the executing and implementing agencies (FREMAA, WRD, AADB,).

and AADB officials, concerned district administration, and local administrative bodies to suit their requirements.

- 368. **Focus-group discussions** with affected persons and other stakeholders were conducted to learn their views and concerns over the proposed subproject. A socio-economic household survey has been conducted in the subproject area, covering sample households, to understand the household characteristics, health status, and the infrastructure service levels and their demand. General public who are the people residing along the target subproject activity areas were consulted during visits. Formal panchayat-level consultation meetings were conducted in April 2023 in the subproject areas. Besides, several other meetings also conducted at village-level with communities. The summary of stakeholder's consultations is provided in Appendix 9. Main issues discussed are:
  - (i) Brief introduction about the project components
  - (ii) Benefits of project for the economic and social upliftment of community
  - (iii) Labor availability in the project area or requirement of outside labor involvement
  - (iv) Possible environmental impacts due to the project activity
  - (v) Local disturbances due to project construction work
  - (vi) Necessity of tree felling at project sites
  - (vii) Challenges during flooding season if any
  - (viii) Climatic conditions
  - (ix) Movement of wild animals any elephant corridor
  - (x) Forest and sensitive area nearby the project site
  - (xi) Dolphin habitat
  - (xii) Fish caught with their nets
  - (xiii) Pollution level during construction period specially dust and noise pollution
  - (xiv) Health and hygiene
  - (xv) Safety of residents during construction phase
  - (xvi) Solid waste disposal system
  - (xvii) Requirement of enhancement of other facilities and discussion about ghat.
- 369. In line with the ADB's requirements, consultations were conducted with key stakeholders and community people pertaining to environmental and social considerations. These consultations helped in identifying felt needs/concerns and apprehensions of the communities related to the subproject and their priorities. Consultations were held with stakeholders including temporarily affected persons, farmers, beneficiaries/local people, poorest of poor households (non-titleholders on government land), gram panchayat pradhans, panchayat members/public representatives, FREMAA, WRD engineers and field staff.
- 370. Public consultation meetings were held at some of the subproject component locations and the Table 7-1 provides a summary of the locations, and participants in the consultation meetings. A total of 77 participants were present in the consultation meetings out of which 55 % were female participants. Details public consultation are provided in Appendix 9.
- 371. Consultations were also held with various institutional stakeholders at their offices. Table 7-2 provides the details of the consultations, the issues and the suggestions provided by the stakeholders. Since the consultations are an ongoing procedure, the column related to issues, suggestions and request shall be updated on the progress of various requests and suggestions that may be received through official channels.

Table 7-1: Summary of Public Consultation Held for Subproject

SI. No.	Date	Location	Total number of participants	Total number of female participants
1	11 <sup>th</sup> April 2023	Khatani	17	5
2		Borhollaw kanda	12	-
3		Borhollaw kanda	13	13
4	18 <sup>th</sup> April, 2023	Mohmari Pathar	13	13
5		Tangaguri Kachari Basti	11	-
6		Tangaguri Kachari Basti	11	11

Source: LASA, 2023

Table 7-2: Consultations held with Institutional Stakeholders

SI. No.	Name	Designation	Date	Issues, Suggestions and Requests		
1	-	Forest Officer, Range Office, Morigaon Forest Division	18 <sup>th</sup> February, 2023	<ul> <li>No wild animals reported in project area</li> <li>No forest within 1 km radius of proposed location</li> <li>Tree felling list should be prepared and shared with forest department.</li> <li>No elephant report in the project area</li> </ul>		
2	Mr. Biren Baishya	GIS Expert, Assam State Disaster Management Authority	24 <sup>th</sup> April, 2023	<ul> <li>Apprised the project, project locations and interventions proposed</li> <li>Advised, to follow the Flood Hazards Atlas for Assam State (1998-2015), A geospatial Approach. This is the latest published study and the next study on Assam flood is under process and will be published on 2024</li> </ul>		
3	Sandeep Kumar, IFS	Chief Wildlife Warden and Member Secretary, Assam Biodiversity Board	25 <sup>th</sup> April 2023	<ul> <li>The Chief Wildlife Warden was apprised about the project interventions in the subproject districts, and the warden welcomed the project</li> <li>FREMAA requested to share kmz/kml files of all notified protected areas (PAs) in the project districts</li> <li>FREMAA requested to share the flora and fauna in the project districts especially outside the PAs and preferably along the Brahmaputra River</li> <li>The Chief Wildlife Warden requested for an official letter for flora and fauna data to initiate sharing of information. Also requested to apprise the procedure for obtaining necessary permissions for works if project sites are within 10km of PA (where ESZ are notified)</li> <li>FREMAA requested for suggestions, if any for conservations of IUCN Red listed species (CR, EN &amp; VU) and scheduled species. Warden will revert, and on</li> </ul>		

SI. No.	Name	Designation	Date	Issues, Suggestions and Requests
1101				learning about the project interventions, was optimistic that no negative impacts are envisaged on biodiversity
4	Dr. Niraj Agarwal,	Assistant Professor, Department of Botany, Guwahati University	25 <sup>th</sup> April 2023	<ul> <li>The professor apprised about the project interventions in the subproject districts and welcomed the project</li> <li>The professor suggested a consultancy cell run by the Geology department of the university who undertakes EIA and associated studies, where FREMAA may 127tilize their services. FREMAA intimated that environmental study and reports are prepared with ADB's assistance and the services may be procured in future, if required</li> <li>The assistant professor may share all relevant information and studies that have been done in the project areas</li> </ul>
4	Dr. Kuldeep Sarma	Assistant Professor, Department of Zoology, Guwahati University	25 <sup>th</sup> April 2023	<ul> <li>The Assistant Professor was apprised about the project interventions in the subproject districts and welcomed the project</li> <li>He was happy to note that ecology especially aquatic ecology was considered for the study report as this is the most ignored section in IEE/EIA studies</li> <li>He was interested in learning how various primary data are collected at field, and how these shall be analysed. There was an interest from the professor to know how the department can be involved with the project. However, there is an apprehension with the available studies and reports as these may be away from the reaches of proposed interventions</li> <li>The Assistant Professor promised to share all relevant information and studies done in the project districts in the last 5 years</li> <li>There shall not be any major negative impacts on the fauna (aquatic, riparian and terrestrial) due to the project interventions according to the professor</li> </ul>
5	Mr. MD Adhikary	Sr. Env. Scientist, Head, Water Section, Pollution Control Board Assam	4 <sup>th</sup> April 2023	<ul> <li>The Sr. Env. Scientist was briefed about the project in details including project locations and interventions</li> <li>He apprised that the water quality of the Brahmaputra River is satisfactory</li> <li>He intimated that PCBA monitors the quality of the river every month at 11 different locations starting from upstream at Dibrugrah to downstream at Dhubri</li> <li>Since April 2023, PCBA has added 2 more locations at upstream (Dholasodia at</li> </ul>

SI. No.	Name	Designation	Date	Issues, Suggestions and Requests
				Tinsukia district) and downstream (Morinoi, Goalpara District) to monitor the water quality  Also intimated that turbidity had increased in the Brahmaputra River till Tinsukia section. However, the river water quality is normal.
6	Mr. Tarun Hararika	Deputy Director of Agriculture (B/A), Department of Agriculture & Horticulture, Directorate of Agriculture	6 <sup>th</sup> April 2023	<ul> <li>The deputy director was briefed about the project</li> <li>He welcomed the project's interventions in protecting land from erosion and advised to meet the concerned district officers of the department, as they have all the data of loss due to the flood in the respective districts</li> </ul>
7	Mr. Ajim Ahmed	Pest Surveillance Officer, Department of Agriculture & Horticulture, Directorate of Agriculture	06 <sup>th</sup> April 2023	<ul> <li>The officer was apprised and briefed about the project</li> <li>He welcomed the project and stated that the project will help them to planning for agriculture activities as it will stop the erosion problem</li> <li>He intimated that flood helps the farmer both positively and negatively, flood damage the agriculture during flood season, but the alluvial deposition in the agricultural field of act as a natural fertilizer and increase the agricultural production in next upcoming seasons or in dry season</li> <li>He expressed concern as the riverbank protection work, may act as an artificial barer for alluvial deposition for the agricultural land and deprive from naturally fertilized form of flood alluvial deposition</li> <li>Mr. Ahmed was appraised about the various interventions. The anti-erosion works shall be helpful in preventing erosion of the river banks and loss of land and this shall be below the HFL and thus not disturb alluvial deposition from floods. New embankment works shall be in general an extension of existing embankments in order to protect settlements from flooding. Moreover, since the embankments are proposed near settlement areas, the impacts on the agricultural fields are minimal</li> </ul>
8	Mr. Apurba Kumar Das	Joint Director of Fisheries, FFDA, Directorate of	06 <sup>th</sup> April 2023	<ul> <li>Mr. Das was briefed about the project</li> <li>Mr. Das intimated that the department coordinates the various activities of fisheries in the state. The department is</li> </ul>

SI. No.	Name	Designation	Date	Issues, Suggestions and Requests
		Fisheries		responsible for the implementation of Pradhan Mantri Matsya Sampada Yojana in the state  He also intimated that fishing in the Brahmaputra River is regulated by the Deputy Commissioner of the respective district  He expressed apprehension that the riverbank protection work might affect some habitat of fauna and the breading habitat of some species during the construction period  He was apprised that the interventions are noninvasive and impacts shall be temporary. The anti-erosion works shall be done in the river bed during the winter season when the water levels near the banks are low. No works are proposed during the breeding season during premonsoon and monsoon seasons

Source: FREMAA, WRD, LASA & ADB TA Consultant

- 372. The consultations primarily highlighted the proposed anti-erosion and flood protection interventions, perceived negative impacts and mitigation measures, and public participation during implementation. Community members largely spoke about the inconveniences faced during rainy season and flood situations. The people expressed concerns about the erosion of river bank, and its threat to agriculture land and local people.
- 373. The participants conveyed their support for the project that benefits the community with improved flood protection measures, thus reducing the land erosion. The consulted people also expressed concern about frequent friction between the geo-bags and boats may affect the life of geo-bags. It was suggested that it would be helpful if stair-like structure provided with the river protection work near the ghat area for the local public to access the ghats. This will also save the geo-bags from wear and tear.
- 374. It has been observed that people's acceptance on the subproject, as they are facing severe problem of erosion and flood risk. People are very much willing to extend cooperation as the project will provide proper anti-erosion and flood protection functions. There are no negative impacts perceived by the community, however, project team FREMAA explained likely issues during construction and proposed EMP to manage the negative impacts. Increasing traffic and disturbance to agricultural vehicle movement during the work were raised during the meetings, and FREMAA informed about proper measures to be taken for movement of construction vehicles. Prior information to people will be provided if necessary. FREMAA informed no road closures anticipated due to this work. The people expressed satisfaction towards the project due to expected creation of job opportunities. The mitigation measures are included in the EMP.

## 2. Consultation during construction

375. Prior to start of construction, FREMAA and WRD with the assistance of Project Implementation Support Consultant (PISC) will conduct information dissemination sessions at various places and solicit the help of the local community, leaders/prominent for the project work. At each neighborhood level, focus group meetings will be conducted to discuss and plan construction work with local communities to reduce disturbance and other impacts.

376. A constant communication will be established with the affected communities to redress the environmental issues likely to surface during construction phases and regarding the grievance redress mechanism. FREMAA/WRD and PISC will organize public meetings and will appraise the communities about the progress on the implementation of EMP. Meeting will also be organized at the potential hotspots/sensitive locations before and during the construction.

#### C. Information Disclosure

- 377. Executive summary of the IEE will be translated in local language Assamese and made available at the offices of FREMAA, WRD, PIUs, village panchayat offices, and displayed on their notice boards. Hard copies of the IEE will be accessible to citizens to disclose the document and at the same time creating wider public awareness. Electronic version of the IEE (in English) and executive summary (in Assamese) will be placed in the official website of the FREMAA after approval of the IEE by the Government and ADB. Stakeholders will also be made aware of grievance register and redress mechanism.
- 378. Public information campaigns to explain the project details to a wider population will be conducted. Public disclosure meetings will be conducted at key project stages to inform the public of progress and future. Prior to start of construction, the PMU/PIU will issue notification on the start date of implementation in local newspapers. A board showing the details of the project will be displayed at the construction site for the information of general public.
- 379. Local communities will be continuously consulted regarding location of construction camps, access and hauling routes and other likely disturbances during construction. The road closure together with the proposed detours will be communicated via advertising, pamphlets, radio broadcasts, road signage, etc.
- 380. Project related information shall be disclosed through public consultation and making relevant documents available in public locations. PMU and PIUs shall provide relevant safeguards information in a timely manner, in an accessible place and in a form and languages understandable to affected person and other stakeholders. For illiterate people, other suitable communication methods, like audio visual methods will be used.
- 381. At minimum, the following documents shall be made available at the offices of project agencies FREMAA, WRD, PMU, PIU and block level offices for public reference, and shall also be uploaded on respective websites.
  - 1. Executive summary of the IEE (in Assamese);
  - 2. Draft IEE Report (in English);
  - 3. Final IEE Report (in English);
  - 4. Updated/amended IEE, whenever updated/amended (in English);
  - 5. Corrective action plans prepared during project implementation (English);
  - 6. Annual Environmental Monitoring Reports (English)
- 382. A concise executive summary of project (in Assamese) and final IEE report, providing all necessary details of proposals, implementation arrangements, subproject locations, environmental impacts and mitigation and monitoring measures, and grievance redress mechanism, shall be made available to the stakeholders at consultation meetings. This should also provide contact information of project agency. This summary shall also be displayed at the notice boards of PMU, PIU and other public places. During project implementation, relevant information about any major changes to project scope will be shared with beneficiaries, affected persons, vulnerable groups, and other stakeholders. The above documents shall be submitted to ADB for disclosure on ADB website.

# D. Adaptive Mechanism

383. In case of recurrence of COVID-19, pandemic adaptive mechanisms will be used to address limitations on environmental safeguard activities and consultations due to any government restrictions and COVID-19 risks. Surveys and data collection will be conducted through online platforms, brochures, questionnaires, and other forms of media as applicable to provide information and receive feedback from the people, beneficiaries, government agencies and other stakeholders.

#### VIII. GRIEVANCE REDRESSAL MECHANISM

### A. Need for Project Specific GRM

- 384. A project-specific grievance redress mechanism (GRM) will be established to receive, evaluate and facilitate the resolution of displaced people's concerns, complaints and grievances about the social and environmental performance at the level of the Project. The GRM will aim to provide a time-bound and transparent mechanism to voice and resolve social and environmental concerns linked to the project. The project-specific GRM is not intended to bypass the government's own redress process, rather it is intended to address displaced people's concerns and complaints promptly, making it readily accessible to all segments of the displaced people and is scaled to the risks and impacts of the project. The complainant may access the formal legal system at any time.
- 385. During plan preparation, information regarding GRM will be disclosed as part of the public consultation process. Grievances related to the implementation of the project will be acknowledged, evaluated, and responded to the complainant with corrective action proposed. The outcome shall also form part of the annual monitoring report that will be submitted to ADB.
- 386. The GRM will work within existing legal and cultural frameworks, providing an additional opportunity to resolve grievances at the local and subproject level. The key objectives of the GRM are:
  - Educate stakeholders on the GRM
  - Receive and record the grievances
  - Resolve and close the grievances
  - Escalate unsolved grievances to concerned authority
  - Notify / update the stakeholders of the solutions

387. The types of grievances the stakeholders may file for all the project components include, but are not limited to:

- Non-payment, or inadequate compensation and / or due R&R assistances;
- Wrong measurement of land parcel
- Construction related impacts damages to structures; dust damaging crops/trees
- Health and safety risks;
- Negative impacts on the environment;
- Negative impacts on communities
- Physical harm and nuisance from construction or operational activities;
- Impacts arising from migrant labor on local communities
- Exclusion from beneficiary lists
- Lack of information and opportunities for participation
- 388. Presently, FREMAA and WRD are also addressing grievances raised through the Centralized Public Grievance Redress and Monitoring System (CPGRAMS), which is an online portal implemented by the Govt. of India and hosted by National Informatics Centre (NIC). The Chief Minister of Assam can be contacted for any help at phone numbers 0361-2262222/ 2237043, Fax Number 0361-2262069 and email cm@assam.gov.in.
- 389. In the previous ADB (Tranche-II) Project, Grievance Redressal Committee (GRC) was established at three levels, one at the project (Division/PIU) level, another at the district level, and the third at Executing Agency (or PMU) level, to receive, evaluate and facilitate the resolution of

affected person concerns, complaints, and grievances. The same three tier GRM process will be adopted under this Project.

390. The GRM system and the committees to be formed at various levels would be intended to address stakeholders' grievances and dissatisfaction about actual or perceived impacts and to find a satisfactory solution. The GRM will function throughout the project cycle for use by stakeholders to address concerns and complaints promptly and transparently. The Project specific GRM is not binding and the affected persons can approach the Judiciary any time if they wish to do so. Taking grievances to Judiciary will be avoided as far possible and the resettlement plan-implementing agency will make utmost efforts and reconciliation at the level of GRC.

#### B. Division / PIU Level GRC

391. The concerned Project Implementation Unit (PIU) / Water Resources Division (WRD) will nominate 1 (one) official to oversee the implementation of RP and to provide response to the grievances raised by the community and affected persons. The GRC at Division/PIU Level will be constituted with the following members:

SI. No. Members Designation 1. Executive Engineer (WRD) - concerned Division Chairperson Assistant Executive Engineer (WRD) - concerned Division 2. Member-Secretary Nominated official from RP implementing NGO Member 3. 4. Gaon Bura (Village Head) of the concerned village Member Two Community Members (Female) 5. Members

Table 8-1: GRC Members at Division / PIU Level

Source: FREEMA

# C. District Level GRC

392. The second level GRC will be constituted at each Project District headed by the Deputy Commissioner. The GRC at district level will be constituted with the following members:

SI. No. **Members** Designation 1. Deputy Commissioner of the District or his reperesentative Chairperson Additional Deputy Commissioner (LA) 2. Member-Secretary Revenue Circle Officer(s) - concerned Revenue Circles 3. Member 4. Executive Engineer (WRD) - concerned Division Member 5. Nominated official from RP implementing NGO Member 6. Members of the Panchayat / ULB Member 7. One Representative of the Affected Person Members

Table 8-2: GRC Members at District Level

Source: FREEMA

393. There shall be not more than 7 (seven) members in the committee. There shall be minimum one-third women representation in the committee.

#### D. PMU Level GRC

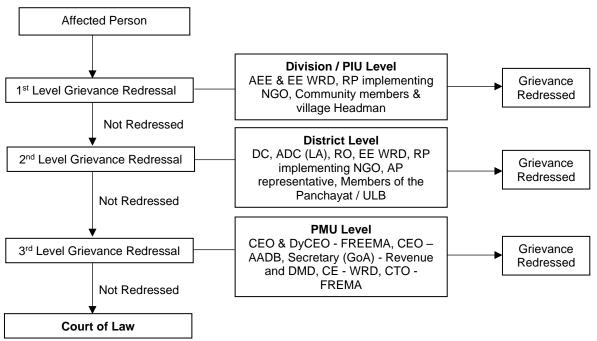
394. The PMU level GRC will function as an appellate authority and ensure that the stakeholders have access to legitimate, reliable, transparent, and efficient institutional mechanisms that are responsive to their complaints. The unresolved grievances accelerated to the PMU level GRC including grievances received through the previously mentioned platforms such as CPGRAMS are forwarded to WRD, which will in turn be placed before the PMU level committee for redressal.

Table 8-3: GRC Members at PMU Level

SI. No.	Members	Designation
1.	Chief Executive Officer (CEO) FREMAA	Chairperson
2.	Chief Executive Officer (CEO) AADB	Member
3.	Secretary to the Govt. of Assam, Revenue and Disaster Management Department	Member
4.	Chief Engineer, WRD	Member
5.	Deputy Chief Executive Officer (DyCEO), FREMAA	Member-Secretary
6.	Chief Technical Officer (CTO)	Member

Source: FREEMA

Figure 8-1: Grievance Redress Process



Source: FREEMA

# E. Key Elements of GRM under the project

- 395. The project GRM has the following key elements and procedures for satisfactory functioning:
- 396. **Flexible Grievance Registration Process**: The grievances can be registered by person, phone, text message, mail, email, via website, verbal, etc. Prior to registering the complaint/ query, a procedural step will be in place to assess its eligibility and check that issues raised in the complaint fall within the scope that the GRM is mandated to address. Queries or complaints may be received in a variety of forms ranging from verbal communications to formal and written complaints; also, directly from APs or via third parties. Whatever the source and the form in which the query or complaint is received, it will be accepted by the focal points and registered in a grievance register and online portal. It is also to be mentioned that uniformity will be maintained in the complaint registration systems across different sections and agencies of the project.
- 397. **Log of Grievances and Database:** A Grievance Register will be maintained in which all grievances are recorded and digitized and maintained as a database at the PIU level by the designated official to document the grievance as per the prescribed format attached including details of the date and type of grievance received, the date of personal hearing provided to the complainant,

the date when grievance was redressed or if not redressed date of forwarding the grievance to GRC. Provision will be made to record and maintain grievances received directly on-site and incorporated in the Grievance Register. This register will be placed at the Executive Engineer's office of the concerned division. This will serve as the First Level of Grievance resolution.

- 398. Redressal Durations and Disclosed Procedures: The GRM procedures will be publicly advertised and popularized for use by the stakeholders. The GRM will also set out the length of time users can expect to wait for acknowledgement, response, and resolution of their grievances. The GRM system will be popularized among the communities through IEC campaigns, IEC material, wall writings, etc. In addition to this, the length of time the complaints can expect to wait for acknowledgment, response, and resolution of different types of grievances. The response time prescribed for the GRC would be three weeks at each level. Since the entire resettlement component of the project has to be completed before the construction starts for the whole project, the GRC will meet at least once a month, or as needed, to resolve the grievances. Sixty percent attendance of the committee members at all three levels will constitute the quorum for the meeting. However, in case of divisional and district level GRC, participation of community members and representative of APs and RP implementing agency will be mandatory. The PIU will also ensure installation of Display Boards at site with GRM information with support from the civil works contractors/ implementing support NGO and in consultation with project Management Unit (PMU), FREMAA. The GRC will meet once in a month.
- 399. **Transparency and Good Governance:** The GRM procedures, governing structure and decision-making process will be popularized among the communities through IEC materials and campaigns. For transparency and good governance, community members are selected as members of the GRC at field level, Grievances that cannot be resolved at the PIU / PMU level and in cases where the complainant is not satisfied with the decision, will be referred to the district level GRC. Consultative meetings along with distribution of leaflets with the community and APs will also be conducted to educate them on the GRM and its escalation matrix for resolving grievances to encourage them to use and access it in case of need. The PMU and PIU and adhere to the principle of confidentiality while informing the same to the district level GRC (if required) as the case may be. The designated official at the PIU will also be responsible to ensure that a mechanism is put in place to address grievances of labors and staff deployed at project sites by the Contractors.
- 400. **Escalation:** The project GRM provides for escalation at different levels, so that the unresolved grievances might be redressed at higher levels of GRM. Mediation is also encouraged as an option when the users are not satisfied with the grievance redressal.
- 401. Further, for land related grievances, the GRC will provide an opportunity to have their grievances redressed prior to approaching the State level LARR Authority, constituted by Government of Assam in accordance with Section 51(1) of the RFCTLARR Act, 2013. Decision of the District Level GRC will be final, unless an appeal is preferred with the PMU level. If the committee is unable to arrive at a decision through consensus, the matter will be referred to the appellate authority with a note on opinion of the committee members. Other than disputes relating to ownership rights and apportionment issues, on which the LARR Authority has jurisdiction, GRC will review grievances involving eligibility, valuation, all resettlement and rehabilitation benefits, relocation, and payment of assistances.
- 402. People who are, or may in the future be, adversely affected by the project may submit complaints to ADB's Accountability Mechanism. The Accountability Mechanism provides an independent forum and process whereby people adversely affected by ADB-assisted projects can voice, and seek a resolution of their problems, as well as report alleged violations of ADB's operational policies and procedures. Before submitting a complaint to the Accountability Mechanism, affected people should make a good faith effort to solve their problems by working with

the concerned ADB operations department. Only after doing that, and if they are still dissatisfied, should they approach the Accountability Mechanism. $^{53}$ 

<sup>53</sup>For further information see: <a href="http://www.adb.org/Accountability-Mechanism/default.asp">http://www.adb.org/Accountability-Mechanism/default.asp</a>.

## IX. ENVIRONMENTAL MANAGEMENT PLAN

## A. EMP & EMoP

- 403. An Environmental Management Plan (EMP) has been developed to provide mitigation measures to reduce all negative impacts to acceptable level and monitoring the same. This is presented in the Table 9-1, which shows the potential environmental impacts, proposed mitigation measures and responsible agencies for implementation and monitoring.
- 404. The purpose of the environmental management plan (EMP) is to ensure that the activities are undertaken in a responsible, non-detrimental manner with the objectives of: (i) providing a proactive, feasible, and practical working tool to enable the measurement and monitoring of environmental performance on-site; (ii) guiding and controlling the implementation of findings and recommendations of the environmental assessment conducted for the project; (iii) detailing specific actions deemed necessary to assist in mitigating the environmental impact of the project; and (iv) ensuring that safety recommendations are complied with.
- 405. A copy of the EMP must be kept at work sites at all times. The EMP will be included in the bid documents and will be further reviewed and updated during implementation. The EMP will be made binding on all contractors operating on the site and will be included in the contractual clauses. Non-compliance with, or any deviation from, the conditions set out in this document constitutes a failure in compliance.
- 406. For civil works, the contractor will be required to (i) establish an operational system for managing environmental impacts (ii) carry out all of the monitoring and mitigation measures set forth in the EMP; and (iii) implement any corrective or preventative actions set out in safeguards monitoring reports that the employer will prepare from time to time to monitor implementation of this IEE and EMP. The contractor shall allocate budget for compliance with these EMP measures, requirements and actions.
- 407. The following table 9-1 show the potential environmental impacts, proposed mitigation measures and responsible agencies for implementation and monitoring during pre-construction, construction, and operation and maintenance phases.

**Table 9-1: Stage Environmental Management Plan (EMP)** 

Construction / Subproject actitivity	Environmental Aspect	Anticipated Impact	Mitigation Measures	Responsible for Implementation	Responsible for Supervision
Pre-Construction	Phase				
-	Protected areas	Project interventions in the subproject area not within notified ESZ/or within 10 km of protected areas, where ESZ not notified of the project Thus, no impacts on the protected areas are foreseen.	FREEMA shall obtain necessary permissions and clearances from the CWLW and or State Board of Wildlife for construction activities within the 10 km radius from the PA.	PMU	PMU-FREMAA
-	Location impacts (adjacent to the Brahmaputra River)	No impact during the design and preconstruction period is envisaged	-	-	-
-	Environmental, social and culturally sensitive resources	No impacts during the design and preconstruction envisaged	-	-	-
Preparatory works	Tree cutting at all work sites	The number of trees to be felled is yet to be determined as of the time of preparation of this IEE. The IEE shall be updated once the number of trees to felled is finalized	<ul> <li>Minimize removal of trees by adopting to site condition and with appropriate layout design of various components or select any other site without trees for construction/labor camps</li> <li>Obtain prior permission for tree cutting at construction sites or at any other site that may require tree cutting during detailed design from forest department and district administration</li> <li>Plant and maintain 10 trees/seedlings for each tree that is removed</li> </ul>	PIU/Contractor	PIU, PMU & Project Implementation Support Consultant (PISC)
Preparatory works	Consents, permits, clearances, NOCs, etc.	Failure to obtain necessary consents, permits, NOCs, etc. can result to design revisions and/or stoppage	Obtain all necessary consents (including CTE and CTO for construction plants), permits, clearance,	Contractor	PIU, PMU & PISC

Construction / Subproject actitivity	Environmental Aspect	Anticipated Impact	Mitigation Measures	Responsible for Implementation	Responsible for Supervision
		of works	and NOCs prior to award of civil works. Following consents are required-  1. Tree cutting permissions from local authorities  2. Storage, handling and transport of hazardous materials if any from PCB Assam  3. Opening of new sand mining, quarries, borrow areas from Department of mines and Geology, SEIAA / MoEF&CC  4. Traffic diversion/road cutting from local authorities and police department  • Ensure that all necessary approvals for construction from various authorities are obtained by contractor before start of construction  • Submit all copies of the various consents, permissions, clearances and NOCs to the Engineer and submit regular reports on compliance all obtained consents, permits, clearance, NOCs, etc. as required by the authorities  • Include in detailed design drawings and documents all conditions and provisions if necessary  • Obtain all necessary approvals from the Engineer including but not		

Construction / Subproject actitivity	Environmental Aspect	Anticipated Impact	Mitigation Measures	Responsible for Implementation	Responsible for Supervision
			limited to setting up of labor camps, construction methodologies, and construction schedule before the start of construction		
Clearing & grubbing, site preparation	Disposal of solid waste and site preparation	Removal of solid waste and other nuisance materials	<ul> <li>Ensure that the project sites are cleared of solid waste or other nuisance materials</li> <li>Dispose solid waste from existing sites and materials into designated locations (dumping in vacant lot is not allowed).</li> <li>Garbage generated during construction and especially at construction camps shall be collected and disposed at designated locations. The contractor may tie up with the local municipal authorities for disposal of the municipal wastes.</li> <li>Incineration of wastes shall be prohibited.</li> <li>Construction labor camps shall have toilets along with septic tanks, and garbage bins for segregation of wastes.</li> <li>The proper disposal of the geo-bags and other material used earlier by WRD as temporary anti-erosion and flood protection measures shall be ensured by the contractor.</li> </ul>	Contractor	PIU, PMU & PISC
Sourcing of materials	Extraction of materials	Extraction of materials can disrupt natural land	Obtain materials from aggregate and sand	Contractor to prepare & submit list of approved	PIU, PMU & PISC

Construction / Subproject actitivity	Environmental Aspect	Anticipated Impact	Mitigation Measures	Responsible for Implementation	Responsible for Supervision
		contours and vegetation resulting in accelerated erosion, disturbance in natural drainage patterns, ponding and water logging, and water pollution.  Illegal quarrying may lead to land use change, unstable rock formation, air and noise pollution	quarries/crusher sites which has necessary permissions from the Department of Mines and Geology, Prior EC from SEIAA/MoEF&CC and CTO from PCBA  If other sites are necessary, contractor to verify the suitability of all material sources and to obtain the approval of Engineer  If additional quarries will be required after construction is started, contractor to obtain necessary approvals from Engineer  Aggregates required for construction of embankment and roads shall be procured from quarries/crushers which has obtained EC & CTO from SEIAA/MoEF&CC and approved by PCBA  Where materials are obtained from 3 <sup>rd</sup> party vendors, contractors to submit all necessary documents including permission, EC documents, and CTE and CTO to the Engineer before obtaining source approvals  Borrow earth areas to be identified by the contractor and necessary permissions obtained from Engineer  Fly ash for use in embankment in lieu of	quarry sites and sources of materials for the approval of Engineer	

Construction / Subproject actitivity	Environmental Aspect	Anticipated Impact	Mitigation Measures	Responsible for Implementation	Responsible for Supervision
Construction and	Operation Phases		borrow earth if technically permitted by Engineer  • Permissions from the relevant authorities for use of ground and/or surface/river water for construction works. Since the river water has high sediments, the water quality to be tested as per guidelines of the Engineer to ensure that it can be utilized for concrete mixing. For earth works, river water can be used post obtaining permissions from relevant authority.		
Borrow pit excavations	Change in land use and borrow area	<ul> <li>Adverse effect on agricultural land and homestead around the site and construction camp areas</li> <li>Unplanned selection of borrow areas/no rehabilitation of borrow areas may lead to loss of productive use of the land.</li> <li>Transportation of borrow earth may also cause air pollution.</li> <li>Restricted access to the embankment construction site.</li> <li>Encroachment on embankment for habitation and cultivation</li> <li>Cutting of embankment</li> </ul>	<ul> <li>Avoid adjacent cultivable lands for storage and/or handling of construction materials.</li> <li>Ensure construction camps is preferably be located on uncultivated area.</li> <li>Provision of all requisite facilities (drinking water supply, sanitation, domestic solid waste collection &amp; disposal, fuel supply) at the camps.</li> <li>Provision shall be made in the embankment design for providing access to river bank close to the habitats</li> </ul>	Contractor	PIU, PMU & PISC

Construction / Subproject actitivity	Environmental Aspect	Anticipated Impact	Mitigation Measures	Responsible for Implementation	Responsible for Supervision
		to create approach to river side			
Borrow pit excavations	Borrow area location and rehabilitation	Loss of agricultural land and homestead plantation due to borrowing earth from country side of embankment     Permanent disfiguration of land     Seepage to the foundations of embankment     Non- rehabilitation of borrow areas	<ul> <li>Borrow pits shall be preferred on river side to embankment as these can get silted in the course of time or earth from retired embankment</li> <li>Preference shall be given to utilization of waste lands</li> <li>Use of dredge material from river if technically permitted by the Engineer</li> <li>Using fly ash in lieu of borrow earth if technically permitted by Engineer</li> <li>Use the combination of soil and sand in embankment construction</li> <li>Follow the WRD guidelines for locating borrow pits close to the embankment</li> <li>Contractor shall ensure rehabilitation of borrow areas in line with WRD guidelines before handling over the subproject</li> </ul>	Contractor	PIU, PMU & PISC
Quarrying & mining	Land use change due to construction material sourcing (quarrying)	<ul> <li>Illegal quarrying for fulfilling the requirement of significant amount of construction material may lead to land use change, unstable rock formation, air and noise pollutions.</li> <li>Huge aggregate demand for construction of the new embankment and</li> </ul>	<ul> <li>Aggregates required for construction of embankment and roads shall be procured from quarries and crushers which have obtained Prior EC from SEIAA/MoEF&amp;CC and CTO from PCBA</li> <li>Where materials are obtained from 3<sup>rd</sup> party vendors, contractors to</li> </ul>	Contractor	PIU, PMU & PISC

Construction / Subproject actitivity	Environmental Aspect	Anticipated Impact	Mitigation Measures	Responsible for Implementation	Responsible for Supervision
		use of heavy machines and vehicles may lead to deterioration of water and air.  • Quarrying operations, if not regulated may lead to adverse impact on ambient environment.	submit all necessary documents including permission, EC documents, CTO, etc. to the Engineer before obtaining source approvals  If new quarries and stone crushers are to be set up for the project, the contractor shall obtain the necessary prior EC from SEIAA/MoEF&CC and the CTO from the PCBA and taking adequate measures for air pollution control  While finalizing the site, proper land use assessment shall be done. The land to be earmarked for dumping construction waste if any shall be free from any social or R & R issue.		
Earthworks and borrow areas	Soil environment	<ul> <li>Construction phase:</li> <li>Soil erosion potential of an area depends on its topography, geological structure, rainfall, soil type and land use/land cover.</li> <li>The topography of the terrain in subproject area covering the alluvial plain is nearly flat with a gentle gradient towards south west.</li> <li>The soils in the subproject area are easily eroded during</li> </ul>	Construction phase:  Construction shall be scheduled such that large areas of soil particularly at borrow areas near the embankment are not laid bare during the monsoon. The construction methodology & schedule shall be approved by the Engineer before start of work  Exposed surface shall be resurfaced and stabilized as soon as possible and covered by straw or mulch	Contractor during implementation and Defect Liability Period (DLP).  PIU & PISC during operation period	PIU, PMU & PISC

Construction / Subproject actitivity	Environmental Aspect	Anticipated Impact	Mitigation Measures	Responsible for Implementation	Responsible for Supervision
		heavy rainfall.  Possibility of occurrence of gully and rill erosion is expected in the uncovered side slopes of embankments and other freshly cut or deposited areas.  Operation Phase  Likelihood of soil erosion during the operation phase resulting in shifting of bank line	to avoid soil loss in the intervening period.  Ground disturbances shall be phased so that it is limited to workable size  Stabilizations of soil around approach roads/slopes shall be done by turfing and tree plantation in ROW  The embankment and road design shall incorporate adequate engineering measures so that the construction could withstand the severe earthquakes  Various soil conservation measures shall be undertaken by AADB later on to prevent erosion.  Soil erosion shall be visually checked on potential erosion zones during construction phase. In case soils erosion is found, suitable measures shall be taken to control the same  Operation Phase: Periodic checking shall be carried out to assess the effectiveness of stabilization measures. A detailed study to assess the location, reasons of soil erosion along the embankment during third year of the operation phase shall be undertaken.		

Construction / Subproject actitivity	Environmental Aspect	Anticipated Impact	Mitigation Measures	Responsible for Implementation	Responsible for Supervision
			Suitable strengthening measures shall be implemented to prevent reoccurrence of soil erosion at existing erosion prone locations and prevent erosion at newer locations.		
Earthworks and activities in construction camps	Soil compaction and contamination	<ul> <li>Soil around construction site, haulage road, construction camp, and workshop, will get compacted due to transportation of man, machine and materials.</li> <li>The agricultural yield will be reduced substantially due to soil compaction.</li> <li>Soil may also get contaminated around construction site, machine maintenance area, fueling station, construction camp, hot mix plant site, if any and haulage road.</li> </ul>	<ul> <li>Construction phase:         <ul> <li>Restricting movement of construction vehicles, machinery and equipment to the embankment site and pre-defined haulage road.</li> <li>Adequate provision for approach roads capable of handling movement and haulage of heavy vehicles and machineries shall be made to avoid damage to existing village roads, crop lands and settlement areas.</li> <li>The non-usable, non-saleable, non-hazardous construction waste shall be disposed off in the properly designated places. Usable or saleable waste shall not be disposed off to landfill.</li> <li>Following efforts to prevent soil contamination shall be made:</li></ul></li></ul>	Contractor during implementation and DLP. PIU & PISC during operation period	PIU, PMU & PISC during construction  PMU during operation

Construction / Subproject actitivity	Environmental Aspect	Anticipated Impact	Mitigation Measures	Responsible for Implementation	Responsible for Supervision
actitivity			include cemented floor with dyke around for fuel storage and filling as well repairing of construction equipment. To avoid the soil contamination at the wash down and refueling areas, "oil interceptors" shall be provided.  ii) The demolition waste if any shall also be used to the extent feasible for construction.  iii) Oil and grease spill and oil-soaked materials shall be sold off to Pollution Control Board Assam (PCB)/MoEF&CC authorized vendors.  iii) Oil spill kits should be available at the site to minimize the damage to soil quality in case of spillage  iv) Fuel and waste oil should be stored in isolated locations on paved areas only to minimize the soil contamination. These areas should be provided with the garland drains provided with the oil interceptors		Supervision
			Operation Phase:  • Depending on the nature		

Construction / Subproject actitivity	Environmental Aspect	Anticipated Impact	Mitigation Measures	Responsible for Implementation	Responsible for Supervision
			and magnitude of spill, appropriate land remediation measures shall be employed by the WRD and District Administration.		
Subproject operations	External impacts on flood and drainage during operation phase	The proposed antierosion, pro-siltation works, and flood protection works will not significantly change flood behavior, gross cross-section-wide sediment behavior of river morphology, however, the adverse impacts of the floods will be addressed considerably.	Numerical hydraulic model to investigate flooding and drainage behavior, both within and outside subproject areas, associated with mainstream, tributary and local flooding will be developed to ensure that there is adequate freeboard against embankment overtopping.	PIU/WRD & PISC	PMU
Subproject operations	Changes in water levels during operation phase	The proposed works will have no discernable effect on river water levels. Changes in channel conveyance brought about by the natural processes of riverbank erosion, accretion and channel avulsion will play a much greater role in any future change in water levels  An improved embankment network will reduce the risk of sudden devastating flooding and as such provide more predictable and stable water levels on the flood plains (especially from	Changes in cross-section will be monitored at regular intervals to detect any changes and initiate corrective measures.  Numerical hydraulic model of the subproject area will be used to identify low lying areas with a potential risk of deep inundation when major floods occur.	PIU/WRD and PISC	PMU

Construction / Subproject actitivity	Environmental Aspect	Anticipated Impact	Mitigation Measures	Responsible for Implementation	Responsible for Supervision
		temporary local inundation during the flood season)			
Subproject operations	Effect on flow velocity /cdischarge intensities during operation phase	Only major proactive river training interventions like spurs protruding into the river may have direct impact on the flow pattern and channel configuration affecting it significantly	Flow velocity changes along the bank line will be systematically monitored as part of the near-bank surveys including establishing systematic records of discharges and flow velocities during the hydrological cycle. It is expected that this monitoring will contribute to a better understanding and a gradual optimization of the layout of structural flood and erosion countermeasures.	PIU/WRD & PISC	PMU
Subproject operations	Impact on silt deposition and bed level change during operation phase	<ul> <li>The high amount of sediment in Brahmaputra River is due to the high flood season flows and often leading to changes of the river appearance. The deposition increases the siltation in the floodplains and creates sand bars/chars in the river</li> <li>The transported silt gets deposited downstream where the area widens, and the flow velocities drop. The resulting sand carpets are disastrous for the overwhelmingly small and marginal farmers as they render the fertile floodplain land</li> </ul>	The dynamic pattern of silt deposition in the river and areas adjacent to the bank, especially in the vicinity of anti-erosion and river training works, will be monitored at regular intervals to contribute to the knowledge base and understanding of the Brahmaputra morphology, and initiate necessary corrective measures if required.	PIU/WRD & PISC	PMU

Construction / Subproject actitivity	Environmental Aspect	Anticipated Impact	Mitigation Measures	Responsible for Implementation	Responsible for Supervision
		unusable and can only be removed at great cost			
New embankments & AE works	Effect on Subproject Drainage System during construction and operation phase	<ul> <li>The existing embankment system in the project area acts as a barrier for the drainage of accumulating countryside water into the Brahmaputra River during the monsoon season leading to flooding in the countryside</li> <li>Minor temporary reversible impacts are expected during construction of pump house</li> </ul>	<ul> <li>Numerical hydraulic model will be used to undertake a comprehensive analysis of the existing natural drainage system to identify drainage behavior and problems, key drainage channels/systems and drainage congestion areas. Cost-effectiveness of various remedial measures will be assessed with the objective of improving drainage conditions. As part of this investigation, the preservation and/or improvement of the environmental flooding regime of wetlands and beels will be investigated.</li> <li>The construction related impacts are temporary and reversible which will be addressed by following best practices and implementation of EMP.</li> </ul>	PIU & PISC to conduct numerical hydraulic modelling	PMU
Construction of embankment, AE works and activities within construction camps	Water quality	Construction phase  The major source of surface water pollution during project construction phase will be sewage and wastewater generated from labor camps as well as workshop areas.  It is expected that 100 – 200 laborers shall stay in	Septic tanks shall be provided in each camp to treat the domestic sewage generated from the camps.     Provision of mobile toilets also shall be considered with the provision of channeling the sewage to septic tank in a closed loop system.	Contractor	PIU, PMU & PISC

Construction / Subproject actitivity	Environmental Aspect	Anticipated Impact	Mitigation Measures	Responsible for Implementation	Responsible for Supervision
		each construction/labor camps. Total quantum of sewage generated is expected to be of the order of 108 LPD (0.108 KLPD). However, it may pollute land and other nearby water bodies if discharged untreated, especially during the low flow season.	<ul> <li>Discharge of untreated domestic sewage to the Brahmaputra River or to any natural waters will not be permitted.</li> <li>No debris shall be dumped in the water bodies.</li> </ul>		
Felling of trees	Micro-Climate	Short term impact in terms of minor increase in temperature may happen in the immediate vicinity of the embankment due to cutting of trees located within the project intervention zone.	Construction Phase  The maximum possible efforts must be made for minimizing cutting of the trees while designing the embankment. The project will adopt a policy of compensatory tree plantation of planting 10 trees against each tree cut this is over and above compensatory plantation as per the state government policy 54.  Operation Phase  The flood pattern needs to be closely analyzed from hydrological engineering perspective during proposed life span of the embankment and take appropriate timely protective measures in case the flood levels increase	Contractor during implementation and DLP. PIU & PISC during operation period	PIU, PMU & PISC during construction & PMU during operation

 $<sup>^{\</sup>rm 54}$  The rate of compensatory afforestation as per Assam Govt guidelines is 1:3.

Construction / Subproject actitivity	Environmental Aspect	Anticipated Impact	Mitigation Measures	Responsible for Implementation	Responsible for Supervision
Construction of embankment, AE works and activities within construction camps	Air quality	<ul> <li>Various construction activities will increase the ambient air quality, but the level is likely to remain within the prescribed standards.</li> <li>Mobile sources of pollution are mostly vehicles involved in construction activities, whereas emissions from stationary sources include construction equipment &amp; machinery, batching plants, diesel generator sets, excavation/grading activities etc. In addition to these, fugitive emissions will also form a major proportion of air pollution in the form of particulate matter from storage and handling of construction material.</li> <li>Fugitive dust sources associated with construction phase include vehicular traffic generating fugitive dust on paved and unpaved roads and aggregate handling.</li> <li>The emission of particulate matter during the construction phase will be generated from the activities like clearing</li> </ul>	<ul> <li>Batching plants shall be located away from the populated areas and be fitted with the air pollution control devices, the emission shall meet Pollution Control Board standards. Further, the batching plants must be sited at least 1 km in the downwind direction from the nearest human settlement.</li> <li>It shall be ensured that the dust emissions from the crusher and vibrating screen of the stone quarries, if new ones are opened and operated for the project, do not exceed the standards.</li> <li>For procurement of the material from the market/third parties the contractors shall ensure that the material is procured from the legal complaint sources. The compliance certificates (valid CTO of crusher, EC of mines etc.) the approved third parties shall be submitted to the Engineer by the contractor before commencing the procurement of material.</li> <li>Vehicles delivering loose and fine materials like sand and fine aggregates shall be covered to reduce spills on</li> </ul>	Contractor during implementation and DLP.  PIU & PISC during operation period	PIU, PMU & PISC

Construction / Subproject actitivity	Environmental Aspect	Anticipated Impact	Mitigation Measures	Responsible for Implementation	Responsible for Supervision
		and grubbing, earthworks, movement of stone aggregates, road dust emissions etc. In addition to that emissions from various construction machinery fueled by diesel and from mobile source will be in the form of PM <sub>10</sub> , VOC, CO, NO <sub>X</sub> and SO <sub>2</sub> .  Operation Phase  The prime source for air pollution during operation phase will be the vehicular movement on the road on top of the embankment, which will be used for transportation by general public as well as for maintenance of the embankment. However, during the operation phase, the embankment will be strengthened and will be covered with turf and construction of paved roads by PWD will reduce the fugitive emissions. Due to all these developments, impact on air quality during operation phase will beneficial.	existing road. Water may be sprayed on earthworks, on a regular basis. During and after compaction of the subgrade, water will be sprayed at regular intervals to prevent dust generation.  The following mitigation measures will also be taken to mitigate the dust entrainment and fugitive emissions from the various sources in the subproject area:  (i) Covering of loads in trucks, and the paving of access areas are examples of preventive measures. Mitigation measures including sprinkling of the on the dust prone work areas and construction yard with water is recommended at regular interval to arrest dust  (ii) Regular maintenance of machinery and equipment will be carried out  (iii) Ambient air quality monitoring shall be carried out during construction & the first year of operation phase as per the Environmental Monitoring Plan (EMoP) through National Accreditation Board for Testing and Calibration Laboratories (NABL) accredited/MoEF&CC recognized		

Construction / Subproject actitivity	Environmental Aspect	Anticipated Impact	Mitigation Measures	Responsible for Implementation	Responsible for Supervision
	Environmental Aspect	Anticipated Impact	laboratories and the test reports shared with the Engineer and reported in the periodic Environmental Monitoring Reports (EMR). If monitored parameters are above the prescribed limits, suitable control measures must be taken (iv) Care shall be taken to keep all material storages adequately covered and contained so that they are not exposed to situations, where winds on site could lead to dust/particulate emissions (v) Fabrics and plastics for covering piles of soils and debris is an effective means to reduce fugitive dust from the material stores/warehouses (vi) Spills of dirt or dusty materials shall be cleaned up promptly so that the spilled materials do not become a source of fugitive emission (vii) All slopes and embankments will be turfed		for
			as per best engineering practices to help minimize the dust generation during operation. Plantation along the embankment shall be maintained. AADB shall pilot the NbS on the selected embankments under this project and the		

Construction / Subproject actitivity	Environmental Aspect	Anticipated Impact	Mitigation Measures	Responsible for Implementation	Responsible for Supervision
			model will be replicated at a later date (viii) Speed restrictions shall be maintained for the construction vehicles while travelling on unpaved roads. The contractor shall also maintain the access roads regularly by way of (a) paving or (b) adding gravel or slag to a dirt road		
			Operation Phase  Plantation along the embankment and turfing on the embankment slopes should be maintained, and their survival rates should be monitored. In addition to that regular maintenance of the road on the top of embankment as well as connecting roads shall be done for reducing fugitive emissions.		
Construction of embankment, AE works and activities within construction camps	Noise levels	Design and Construction Phase  Noise will be generated from various activities such as clearing and grubbing, excavation, earthworks, borrow works, etc.  During construction phase, the increase in vehicular movement due to movement of construction vehicles is expected to increase	Following noise control measures shall be adopted, and included in the civil work contracts:  • Site Controls: Stationary equipment shall be placed along uninhabited stretches meeting the National Noise Quality standard, particularly for residential areas (Category C) and silence zones (Category D: hospitals, educational institutions, courts, religious	Contractor during implementation and DLP. PIU & PISC during operation period	PIU, PMU & PISC

Construction / Subproject actitivity	Environmental Aspect	Anticipated Impact	Mitigation Measures	Responsible for Implementation	Responsible for Supervision
		multifold as major activities are in the vicinity of the subproject area.  • During construction phase, thus an increase in noise level is expected. However, the increase in noise levels will be localized, temporary in nature and mostly will be during daytime only.  Operation Phase  • The prime source of noise pollution during operation phase will be the vehicular movement. However, as the roads will be paved and will provide smooth traffic movement, the impact due to vehicular movement will be less significant.	places, etc.). In case the noise levels are not meeting the norms, the Engineer shall guide the contractor to adopt & establish the required measures as per the norms and as stipulated in the EMP; (i) maintain the required distance of least 150m (Category C) and 250m (Category D), (ii) to make use of appropriate temporary noise barriers especially near noise sensitive receptors identified near the construction zone  Construction activities shall be prohibited between 9.00 pm and 6.00 am near residential areas throughout the subproject stretch  Appropriate PPE devices like ear plugs or ear muffs will be provided to the workers operating in the vicinity of high noise generating machines  Construction equipment and machinery shall be fitted with silencers and regularly maintained  Regular noise monitoring measurements shall be carried out as per the EMoP during the construction period and 1st year of the operation period  Use of manual labor where		

Construction / Subproject actitivity	Environmental Aspect	Anticipated Impact	Mitigation Measures	Responsible for Implementation	Responsible for Supervision
			ever feasible over machines shall be encouraged  Operation Phase  Adequate signage shall be provided restricting the use of pressure horn particularly in near noise sensitive locations e.g., schools, hospitals and populated areas. Noise measurements shall be carried out along the road to ensure the effectiveness of mitigation measures.  Tree barriers between the road and village, semi urban and urban area shall be developed in a layered manner as suggested under air environment mitigation measures.		
Construction of embankment, AE works and activities within construction camps	Terrestrial ecology	Construction Phase  There would be no major impact on terrestrial flora except cutting of trees during project intervention in the subproject area  Operation Phase  No direct impact is anticipated during operation stage except accidental damages or absence of tree management.	<ul> <li>Construction Phase</li> <li>Efforts shall be made to minimize the tree loss.</li> <li>Provision shall be made for planting trees in a ratio of 1:10 per tree cut. Plantation program shall run parallel to the construction activity. Indigenous and existing vegetation like those impacted including various species of Bamboo, Jackfruit, Ficus, Mango and Semal shall be preferred.</li> <li>Afforestation shall be undertaken with community participation. Prevention of</li> </ul>	Contractor during implementation and DLP.  PIU & PISC during operation period	PIU, PMU & PISC

Construction / Subproject actitivity	Environmental Aspect	Anticipated Impact	Mitigation Measures	Responsible for Implementation	Responsible for Supervision
			further destruction of vegetation from erosion due to the project interventions, the proposed project shall help to improve the terrestrial biodiversity of the area		
			Operation Phase  Arrangement shall be made for effective tree management to ensure survivability of the tree plantation. AADB along with the social forestry wing of the Forest Department may be involved in this program. A tree survivability audit shall also be conducted at least once in a year to assess the effectiveness of the program.		
Construction of embankment, AE works	Animal distribution / migratory route	<ul> <li>Winter migratory birds may use the riverine charland / islands / sand bars</li> <li>River Dolphins and other aquatic animals use the river for movement from one stretch to other. The river Dolphins are reportedly found mainly in the main channel of the Brahmaputra River and the proposed antierosion and flood protection works shall be limited within 30m of the river banks. However,</li> </ul>	<ul> <li>In case of accidental trappings of the Dolphins due to construction works, the wildlife department shall be immediately contacted for necessary actions.</li> <li>Poaching, hunting and fishing by the construction workers shall be strictly prohibited and workshops for the laborers shall be conducted by the contractor.</li> <li>All care shall be taken to ensure that construction waste does not find its way to water and pollute it.</li> </ul>	Contractor	PIU, PMU & PISC

Construction / Subproject actitivity	Environmental Aspect	Anticipated Impact	Mitigation Measures	Responsible for Implementation	Responsible for Supervision
		river Dolphins have developed a unique side swimming behavior which is an adaptation to help them navigate through shallow waters, thus, it may be likely that these Dolphins can occasionally venture within 30m of the riverbanks during the lean season, and thus get impacted by the construction works.  The only impacts that are probable are that of accidental hitting by the barges that shall carry materials for the project and being stuck in the shallow waters. However, the Dolphins have capacity of echolocation as validated by Herald, E. S., et al and hence the probability of the Dolphins getting accidentally hit by the barges is very low. Similarly, the probability of getting stuck in the shallow water near the banks is also less.  No or minimal impacts on the movement and migration routes of the aquatic animals and avifauna are envisaged.	<ul> <li>Care shall also be taken to ensure that channels are not permanently obstructed during the construction period in any way outside the work zone</li> <li>If river Dolphins are sighted in the secondary channels near to the riverbanks, during the construction period, works shall be temporarily suspended till the Dolphins move out into the main channel.</li> </ul>		

Construction / Subproject actitivity	Environmental Aspect	Anticipated Impact	Mitigation Measures	Responsible for Implementation	Responsible for Supervision
Construction of embankment & AE works	Endangered species	Design and Construction Phase  IBAT 55, there are 110 IUCN red listed species within 50 km radius of the project area. These includes 14 CR (1 floral, 7 avian, 5 reptilian and 1 mammalian species), 35 EN (1 floral, 1 Arthropoda, 9 reptilian, 2 Pisces, 9 avian and 13 mammalian species) and 61 VU species (4 floral, 1 Arthropoda, 9 reptilian, 6 Pisces, 23 avian and 18 mammalian species)	<ul> <li>In case of accidental trappings due to construction works or sightings of the endangered species, the wildlife department shall be immediately contacted for necessary actions.</li> <li>Poaching, hunting and fishing by the construction workers shall be strictly prohibited and workshops for the laborers shall be conducted by the contractor.</li> <li>All care shall be taken to ensure that construction waste does not find its way to water and pollute it. Care shall also be taken to ensure that channels are not permanently obstructed during the construction period in any way outside the work zone.</li> <li>Biodiversity &amp; ecology assessments including census of IUCN Red listed species shall be carried out during the 1st monsoon season for the entire project area (all the 4 subprojects) by specialized Ecologists appointed by PISC.</li> <li>A second biodiversity &amp; ecology assessments including census of IUCN assessments including census of IUCN assessments appointed by PISC.</li> </ul>	Contractor during implementation and DLP.  PIU & PISC to conduct biodiversity & ecology assessments including survey / census of IUCN Red listed species and sites that are critical for the survival of migratory and congregatory species	PIU, PMU & PISC

<sup>&</sup>lt;sup>55</sup> IBAT Proximity Report. Generated under licence 5840-42046 from the Integrated Biodiversity Assessment Tool on 14 April 2023 (GMT). www.ibat-alliance.org

Construction / Subproject actitivity	Environmental Aspect	Anticipated Impact	Mitigation Measures	Responsible for Implementation	Responsible for Supervision
			Red listed species shall be carried out during the winter season in the operation period for the entire project area (all the 4 subprojects) by specialized Ecologists appointed by PISC/FREEMA		
Construction of embankment & AE works	Aquatic Ecology	<ul> <li>Design and Construction Phase</li> <li>Temporary impact on fishing by local resident during construction phase on the bank of the river with conventional methods anticipated.</li> <li>Temporary flushing of the fish species towards the deeper part of the river may happen during the anti-erosion and flood protection works.</li> <li>The construction activity may increase the turbidity on the bank temporarily, however the impact is temporary and reversible.</li> </ul>	<ul> <li>Adequate provision shall be made in the design to ensure access to the temporary ghats.</li> <li>Adequate requisite facilities shall be restored or maintained for undisturbed movement of the fisherman.</li> <li>During the construction, the contractors must provide a clear signage to guide which areas that fishing boat should not pass by or make a temporary landing.</li> </ul>	Contractor	PIU, PMU & PISC
Construction of embankment & AE works	Effect on Riverine Dolphins	River Dolphins have developed a unique side swimming behavior which is an adaptation to help them navigate through shallow waters, thus, it may be likely that these Dolphins can occasionally venture within 30m of the riverbanks during the	<ul> <li>Works shall be limited to 30m from the river banks into the LFL of the river channels. The reported sightings of the dolphin are at a distance and away from the river banks mainly in the main channel of Brahmaputra River.</li> <li>If river Dolphins are sighted in the secondary channels</li> </ul>	Contractor	PIU, PMU & PISC

Construction / Subproject actitivity	Environmental Aspect	Anticipated Impact	Mitigation Measures	Responsible for Implementation	Responsible for Supervision
		lean season, and thus get impacted by the construction works  No impacts are envisaged, even if the river Dolphins enter the secondary channels close to the riverbanks. The only impacts that are probable are that of accidental hitting by the barges that shall carry materials for the project and being stuck in the shallow waters. However, the Dolphins have capacity of echolocation and hence the probability of the Dolphins getting accidentally hit by the barges is very low. Similarly, the probability of getting stuck in the shallow water near the banks is also less.  Minimal impacts on the movement and migration routes of the are envisaged.	near to the riverbanks, during the construction period, works shall be temporarily suspended till the Dolphins move out into the main channel.  No works are to be done during the monsoon season.  In case of accidental trappings of the Dolphins due to construction works in the shallow water, the wildlife department shall be immediately contacted for necessary actions.  The sightings of the Dolphins shall be recorded and the wildlife department shall also be intimated.		
Construction of embankment & AE works	Effect on spawning and breeding grounds	Design and Construction Phase  Increase in siltation due to construction activity in the subproject area particularly during the breeding season, may disturb the breeding activities. However, anti-	The construction of the antierosion works shall primarily be executed in the river bed and LFL area during the winter season. The construction activity in the river bed shall be prohibited during the breeding period of April to	Contractor during implementation and DLP. PIU & PISC during operation period	PIU, PMU & PISC

Construction / Subproject actitivity	Environmental Aspect	ct Anticipated Impact Mitigation Measures		Responsible for Implementation	Responsible for Supervision
		erosion works shall primarily be executed in the river bed and LFL area during the winter season	August.     All care shall be taken to ensure that construction waste does not find its way to water in these area and cause pollution		
Construction of embankment, AE works and activities within construction camps	Social conflict	Construction Phases  Conflict in culture and lifestyle and competition with local laborers over some job opportunities may take place besides triggering potential health issues such as HIV/AIDS.	<ul> <li>Early consultations will be made by the contractor with the local communities to determine the appropriate location of work camp sites.</li> <li>The contractor shall ensure that all migrant laborers are housed in the labor camps. Preference shall be given to locals for employment as unskilled and semi-skilled workers.</li> <li>All migrant workers will undergo workshop/briefings to sensitize them on local culture and lifestyle awareness.</li> <li>Appropriate measures for addressing potential health issues such as HIV/AIDS shall be taken like awareness and training, HIV testing, if required.</li> </ul>	Contractor	PIU, PMU & PISC
Activities within construction camps	Establishment and operation of construction camps and workers facilities	<ul> <li>Proper provision and maintenance of facilities is necessary for proper living conditions and avoid health, environment and safety issues</li> <li>Operation of construction camps can cause temporary air and</li> </ul>	<ul> <li>Ensure conditions of livability at work camps are maintained at the highest standards possible at all times</li> <li>Living quarters and construction camps shall be provided with standard materials (as far as possible to use portable ready to fit-</li> </ul>	Contractor	PIU, PMU & PISC

Construction / Subproject actitivity	Environmental Aspect	Anticipated Impact	Mitigation Measures	Responsible for Implementation	Responsible for Supervision
		noise pollution from machine operation, water pollution from storage and use of fuels, oils, solvents, and lubricants. Potential impacts are negative but short-term and reversible by mitigation measures	in reusable cabins with proper ventilation); thatched huts, and facilities constructed with materials like GI sheets, tarpaulins, etc., shall not be used as accommodation for workers; accommodation shall meet the IFC standards for workers accommodation <sup>56</sup> which include: provision of safe housing, availability of electricity, plumbing, water and sanitation, adequate fire protection and dormitory/room facilities; accommodation shall be in the range from 10 to 12.5 cubic meters (volume) or 4 to 5.5 square meters (surface) per worker, a minimum ceiling height of 2.10 meters; a reasonable number of workers are allowed to share the same room — (standards range from 2 to 8 workers).  • Proper beds with mosquito nets, potable drinking water, separate toilets for men & women connected to the septic tanks and soak pits, separate kitchen and dining facilities.		

\_

<sup>&</sup>lt;sup>56</sup> https://www.ifc.org/wps/wcm/connect/topics\_ext\_content/ifc\_external\_corporate\_site/sustainability-at-ifc/publications/publications\_gpn\_workersaccommodation

Construction / Subproject actitivity	Environmental Aspect	Anticipated Impact	Mitigation Measures	Responsible for Implementation	Responsible for Supervision
			boxes/vending machines to be mandatorily provided in the labor camps. Laborers shall not be sleeping on the ground. Spraying of insecticides, carbolic acids etc. shall be done regularly (at least once a week). First aid boxes as per Factory Act and first aiders to be provided in the construction sites and labor camps  Prohibit employees from poaching wildlife and cutting of trees for firewood;		
Construction of embankment, AE works and activities within construction camps	Nearby establishments (educational and/or religious) and households	Construction Phases  A number of houses and establishments are located close to the proposed project interventions and some shall be directly impacted and shall be required to be relocated.  Noise and emissions generating from the construction activity may adversely impact the establishments in the vicinity, however, the impact is temporary and reversible.	Efforts shall be made to prevent any relocation or demolition of these establishments, unless absolutely required. Where required, the social infrastructure shall be rehabilitated taking account of social and cultural values in consultation with the local community and district/local administrations.      Temporary noise barriers will be installed close to school and place of worship during the construction stage.	Contractor during implementation and DLP.	PIU, PMU & PISC
Clearing and Grubbing, site preparation, construction of embankment, AE works and activities within	Accident and safety	Design and Construction Phase  Roads in subproject area being narrow may lead to hazardous traffic conditions due to movement of	<ul> <li>Design and Construction</li> <li>Phase</li> <li>Drivers shall be provided adequate trainings to drive in narrow roads.</li> <li>Proper river safety gears shall be provided to the</li> </ul>	Contractor during implementation and DLP. PIU & PISC during operation period	PIU, PMU & PISC

Construction / Subproject actitivity	Environmental Aspect	Anticipated Impact	Mitigation Measures	Responsible for Implementation	Responsible for Supervision
construction camps		construction vehicles.  The execution of work on the river front and use of barges may lead to safety and accident risks.  Locals may out of curiosity crowd around the construction camp and zones and get hurt.  Operation Phase  Due to improved road condition on the upgraded embankment, drivers may have tendency to drive fast on embankment road resulting in accidents.	personnel working on the river front.  The construction zones and the camps shall be barricaded and proper fences provided.  Adequate lighting and signage (including road signages) to be provided at the construction sites to aware the locals of the dangers.  All signage shall be in multiple language (Assamese, Hindi/Bengali besides English, if Engineer desires).  Speed limits shall be prescribed for construction vehicular movement on the access road to avert the accidents  The workers shall be provided with necessary personal protective equipment and a first aid unit including adequate supply of dressing materials, transport means, nursing staff and an attending doctor, shall be available at each construction site.  Regular health checkups of laborers to be done during joining and periodically during the		

Construction / Subproject actitivity	Environmental Aspect	Anticipated Impact	Mitigation Measures	Responsible for Implementation	Responsible for Supervision
			construction phase.  Construction and/or strengthening of landing ghats for barges to transport materials instead of using public roads.  Operation Phase Speed limits shall be prescribed for vehicular movement on the embankment road to avert the accidents. Adequate signage and light reflectors shall be placed along the road side.		
Construction of embankment & AE works	Navigation	People use small motor boats/country boats for naviations between fish landing sites or ghats for movements between 2 banks/chars. These landing sites/ghats could be temporarily disturbed due to project activities. However, there will not be any impact on the general navigability of the river due to the project since project activities are limited to river bank and beyond.	During construction phase, contractors will provide alternate landing sites (ghats) with berthing facilities, access, and other common infrastructure, as part of the tender documents     In places the riverbank protection will provide steps to facilitate landing of local boats in support of trade and river crossings	Contractor	PIU, PMU & PISC
Clearing and Grubbing, site preparation, construction of embankment, AE works and activities within	Occupational Health and Safety Plan. Due to COVID 19 Pandemic	Though the effect of COVID-19 pandemic has subsided in the India but the threat remains as the pandemic like situation occurs in some countries globally. In case of	<ul> <li>In case of recurrence of pandemic ensure that the project related staff at all levels are appropriately vaccinated.</li> <li>Ensure project staff, consultants, contractors,</li> </ul>	Contractor during implementation and DLP.	PIU, PMU & PISC

Construction / Subproject actitivity	Environmental Aspect	Anticipated Impact	Anticipated Impact Mitigation Measures		Responsible for Supervision
construction camps		recurrence of the COVID-19 pandemic in India the local community members involved in project activities may be at a heightened risk of virus exposure.	and workers have in their mobile devices the Aarogya Setu App, which is a mobile application developed and recommended by the government of India to proactively reach out to and inform the users of the app regarding risks, best practices and relevant advisories pertaining to the containment of COVID-19.  • Ensure mandatory isolation of the personnel or workers, either asymptomatic or showing symptoms, who have had direct contact with anyone tested positive for COVID-19.  • The isolation procedures issued by the government shall be followed along with proper disposal of used PPE following guidelines and procedures issued by the government.		

**Source:** ADB TA Consultant

**Table 9-2: Environmental Monitoring Plan (EMoP)** 

Environmental Component	Project stage	Parameter	Standards	Location	Duration/ Frequency	Implementation	Supervision
Air Quality	Construction Phase	PM <sub>2.5</sub> , PM <sub>10</sub> , SO <sub>2</sub> , NO <sub>X</sub> , CO, Pb	National Ambient Air Quality Standards & CPCB guidelines for collection of samples and testing	At 4 locations within 100m of hot mix plant, construction camp, crusher and near sensitive locations/settlements identified by the contractor & approved by the Engineer	Continuous 24-hourly, twice a week for two weeks.  Twice every year (summer and winter) during construction period	Contractor through NABL accredited/MoEF&CC approved Environmental Laboratories	PMU, PIU & PISC
	Operation Phase			At 4 locations near sensitive locations /settlements identified by the contractor & approved by the Engineer	Continuous 24-hourly, twice a week for two weeks.  Only once in the first summer season of operation period/DLP at 4 locations		
Surface Water Quality inclusive of sampling for fisheries	Construction Stage	pH, BOD, COD, TDS, TSS, DO, Oil and grease and other physio- chemical and biological parameters	Grab sample collected from source and analyzed as per standard methods for examination of water and wastewater & CPCB Water Quality Criteria	At 4 locations including Brahmaputra River, wetlands/ponds at locations identified by the contractor & approved by the Engineer	Twice a year during pre- monsoon (between March - May) & post monsoon seasons (between October – December) every year during construction period Only once either	Contractor through NABL accredited/MoEF&CC approved Environmental Laboratories	PMU, PIU & PISC
	Operation Phase				during pre-		

Environmental Component	Project stage	Parameter	Standards	Location	Duration/ Frequency	Implementation	Supervision
					monsoon (between March - May) or post monsoon seasons (between October – December) in the first year of operation period/DLP		
Ground & surface water and Drinking Water Quality	Construction Stage	pH, BOD, TDS, DO, FI, CI, As, Cd, MG, Mn, total coliform and other physio- chemical and biological parameters	Grab sample collected from source and analyzed as per standard methods for examination of water & IS 10500:1991	At 4 locations including construction & labor camp sites and other locations/settlements identified by the contractor & approved by the Engineer	Twice a year during pre- monsoon (between March - May) & post monsoon seasons (October – December) every year during construction period	Contractor through NABL accredited/MoEF&CC approved Environmental Laboratories	PMU, PIU & PISC
	Operation Phase			At 4 locations/settlements identified by the contractor & approved by the Engineer	Only once either during pre- monsoon (between March - May) or post monsoon seasons (between October – December) in the first year of operation period/DLP		
Noise	Construction Phase	Noise levels in dB (A) for day, night, L <sub>10</sub> , L <sub>90</sub> ,	As per National Standards for	At 4 locations including construction sites, equipment yards and	One day hourly measurements for continuous	Contractor through NABL accredited/MoEF&CC	PMU, PIU & PISC

Environmental	Project	Parameter	Standards	Location	Duration/	Implementation	Supervision
Component	stage				Frequency		
		Lmax, Lmin	Noise & CPCB guidelines for collection of samples and testing	other noise sensitive locations/settlements identified by the contractor & approved by the Engineer	24 hours.  Twice a year for every year (i.e. summer and winter seasons) during construction period	approved Environmental Laboratories	
	Operation Phase			At 4 noise sensitive locations/settlements identified by the contractor & approved by the Engineer	Only once either during summer (between March - May) or winter seasons (between December - February) in the first year of operation period/DLP		
Soil quality	Construction Phase  Operation Phase	Monitoring of NPK & heavy metals, grease and other baseline parameters	ICAR Criteria of Soil Quality	At 2 locations including agricultural fields identified by the contractor & approved by the Engineer	Twice a year during pre-monsoon (between March - May) & post monsoon seasons (between October – December) every year during construction period Once either during pre-monsoon (between March - May) or post monsoon	Contractor through NABL accredited/MoEF&CC approved Environmental Laboratories	PMU, PIU & PISC

Environmental	Project	Parameter	Standards	Location	Duration/	Implementation	Supervision
Component	stage				Frequency		
					seasons (between October – December) in the first year of operation period/DLP		
Terrestrial and Aquatic Ecology	Construction Phase	Census & Habitat Study	Wildlife Institute of India guidelines & Good Industry Practices	All throughout the project area (encompassing the four subproject areas)	One season during preconstruction phase (in the 1st mosoon season period) One season during the winter season in the operation period	PISC	PMU
Drainage Congestion	Construction Phase	Visual check	WRD guidelines	Project benefit area	Every year after first rains during construction period	PIU/WRD	PMU
	Operation Phase				Once after first rains during operation period		
River hydrology, morphology and sediment transport	All phases	Scientific techniques applicable to the monitoring of these components	Central Water Commission (CWC) and other scientific bodies' guidelines & standards	Entire sub- project area at locations identified by the PIU/WRD as per CWC guidelines	Regular	PIU/WRD	PMU
Hydrology	All phases	Water level, discharge, river cross sections	Central Water Commission (CWC)	Entire sub- project area at locations identified by the PIU/WRD as per CWC	As per CWC guidelines	PIU/WRD	PMU PMU
Morphology	All phases	Bank line profiles,		guidelines			

Environmental Component	Project stage	Parameter	Standards	Location	Duration/ Frequency	Implementation	Supervision
		sediment transport, velocity, float tracking etc.					
Tree Plantation	Construction period	Survival rate of trees, success of re- vegetation (The number of	Forest department, GoA guidelines & standards	Entire subproject area and areas where compensatory plantations have been done	Thrice a year during pre- monsoon, post monsoon and winter seasons	Contractor & Forest dept.	PMU, PIU & PISC
	Operation Phase	trees surviving during each visit shall be compared with the number of saplings planted. The survival rate should be atleast 75% below which replantation to be done)			Every year for 3 years during operation period	PIU & Forest dept.	PMU & PISC

FREMAA- Flood and River Erosion Management Agency of Assam, CWC- Central Water Commission, dbA- Decibel, IS- Indian Standard, PCBA-Pollution Control Board Assam, WRD- Water Resource Department, Govt. of Assam.

Source: ADB TA Consultant

# B. Implementation Arrangement and Responsibilities of EMP implementation:

408. All the policy decisions, including incorporation of the EMP requirements in compliance to loan covenants shall be the responsibility of the recommended FREMAA as the executing authority which is registered under the Societies Act. The FREMAA is completed execution of ADB project AIFRERMIP and is currently executing World Bank project Assam Integrated River Bank Management Program (AIRBMP).

409. The project management unit (PMU) FREMAA will have responsibility to implement overall EMP. The PMU is responsible for the full compliance of the project with the loan agreement, ADB's SPS, and all applicable laws and rules of the government. The PMU is supported by an environment specialist to ensure compliance with environmental safeguards. The PMU will be assisted by WRD and AADB as PIUs. WRD PIU will be supported by two Environment Officers for implementing the environmental safeguard requirements. There will be 6 PIUs at WRD for execution of anti-erosion and flood protection works and 5 PIUs at AADB for implementing nature-based solutions. The organizational structure for implementation arrangement for safeguard implementation in the project is shown in Figure 9-1.

**Partner** Flood & River Erosion Asian Development Agencies **Management Agency of** Bank Assam **AIWDTS** (Executing Agency) νεμιν **Environmental** Specialist Water Resource Assam Agroforestry **Development Board** Department (Implementing (Implementing **Project Implementation Project Implementation** Units **Units** 6 Field Offices: 5 Field Offices: Tinsukia Tinsukia Dibrugarh Dibrugarh Morigaon Morigaon Guwahati West Palasbari-Gumi Dalachari-Gumi **Environmental** Supported by Specialist **Project Implementation Support Consultant Two Environmental** Officers Contractors Health & Safety Focal Person (for

Figure 9-1: Organizational Structure for Environmental Safeguards

Source: WRD & FREMAA

## 410. The **PMU** will:

- (i) comply with the government policies, standards, and other environment-related statutory requirements of the project;
- (ii) review and approve the construction EMP(s) prepared by the contractor(s) with the support of PISC and PIUs:
- (iii) be responsible for application of key documents and forwarding to government agencies for the processing of clearances and permits including, but not limited to: environmental clearance certificate, forest clearance, tree cutting permit, and other relevant permits and license, prior to awarding any works contracts to any contractor;
- (iv) ensure the preparation, review, and submission of EMRs (as stated on the loan agreement) for disclosure on the ADB and FREMAA websites;
- (v) conduct training and workshops on environmental management, and site induction of all staff and workers involved in the project implementation. The staff and workers will include all engineers, and field supervisors and laborers of contractors;
- (vi) guided by the IEEs submitted to ADB, implement effective environmental monitoring during pre-construction, construction, and operation phases. This includes, but is not limited to, inspections, review of monitoring forms prepared by the contractors, and documentation of the issues received through GRM;
- (vii) take proactive and timely measures to address any environment safeguards related challenges at the national, state or district levels such as (a) delays in processing of clearances during pre-construction stage and (b) significant grievances during construction and operation stages);
- (viii) review and approve, for submission to ADB, annual EMRs prepared by the PIUs and PISC:
- (ix) lead in complying with disclosure of annual EMRs;
- (x) review and approve corrective action plans (CAPs) for environment safeguard noncompliance.
- (xi) inform ADB on any unanticipated environmental impact/s occurred during project implementation phase; and
- (xii) ensure GRM, as envisaged in the IEEs and in this PAM, is in place and fully operational from the onset of project implementation.

# 411. As **PIU**, the WRD will:

- (i) ensure that the project, and all contractors obtain permits, licenses, etc. for activities such as the operation of asphalt plants, quarries, borrow areas etc. before the implementation of the respective construction activity;
- (ii) carry out regular field verification and review environmental compliances by the contractor during project implementation, in coordination with the PISC and the contractor's environmental focal person;
- (iii) with PMU's support through environment specialist and field supervisors, provide and record environmental observations during any site visits that may include, but not limited to, excessive dust, loud noises, improper disposal of wastes, chemical/oil spills, camp hygiene, health and safety, and improper borrow area management; and
- (iv) in case of potential risks and hazards to health, environmental quality, and properties that may result from poor EMP implementation, immediately instruct the contractor to cease the construction activities that pose risk and conduct immediate containment and mitigation activities.

- 412. If there are any unanticipated environment impacts during project implementation, the PMU, with support from the PISC, will update the IEE/s and EMP/s. Both documents will be reviewed by ADB and disclosed on ADB's website.
- 413. **Contractor**: The contractor is the principal agent to implement the EMP and environmental quality monitoring during the pre- and construction, and operation stages. Specifically, the contractor will:
  - (i) appoint the contractor's environment, health and safety focal person and attend the site induction workshop to be organized by the PMU and WRD;
  - (ii) obtain necessary environmental license(s), permits etc. from relevant agencies as specified in the IEE and this PAM for the ancillary facilities such as quarries, tree cutting, etc. prior to commencement of works:
  - (iii) as part of detailed survey, collect the baseline data on environmental quality of the construction sites before the start of physical works and continue collection of information (e.g., air quality, noise level, and water quality) during civil works as per the initial EMP;
  - (iv) revise and finalize the construction EMP and environmental quality monitoring plan;
     (Implement and document all mitigation measures in the EMP and environmental quality monitoring plan;
  - (v) ensure that all workers, site agents, including site supervisors and management, participate in all environmental safeguard related training sessions;
  - (vi) ensure compliance with environmental statutory requirements and contractual obligations;
  - (vii) participate in resolving issues as a member of the GRM;
  - (viii) respond promptly to grievances raised by the local community or any stakeholder and implement environmental corrective actions or additional environmental mitigation measures as necessary and inform WRD; and
  - (ix) based on the results of EMP monitoring, cooperate with WRD to implement environmental corrective actions and corrective action plans, as necessary.
- 414. If there are any environment safeguard non-compliance during project implementation, the PMU will prepare necessary Corrective Action Plans (CAP), and reflect them in the periodic Environmental Monitoring Reports (EMRs). ADB will monitor WRD performance on the CAP.
- 415. ADB is responsible for the following:
  - (i) review EMRs, and disclose the final reports and on ADB's website;
  - (ii) explain policy requirements and safeguard covenants in the loan and project agreements to PMU and PIUs;
  - (iii) monitor implementation of the EMP through due diligence missions;
  - (iv) assist PMU and PIUs, if required, in carrying out its responsibilities and in building capacity for safeguard compliance;
  - (v) monitor overall compliance of the subprojects to this PAM; and
  - (vi) if necessary, provide further guidance to PMU and PIUs on the format, content, and scope of the periodic monitoring reports for submission to ADB.
- 416. The environmental safeguard roles and responsibilities of AADB's PIU are yet to be defined at this stage. The IEE shall be updated later to include the roles and responsibilities of AADB.
- 417. The environmental management plan and resettlement plan will be updated from time to time during project implementation, upon availability of detailed engineering design, and to reflect adaptive management of project changes and unforeseen circumstances or in response to project performance, ensuring that standards originally planned are not lowered.

- 418. **Capacity Building and Training:** Executing and implementing agencies need to have a sustained capacity to manage and monitor environmental safeguards. Although specialist consultants support will be available to PMU and PIUs, it is necessary to mainstream safeguards in day-to-day working. Therefore, PMU and PIUs require capacity building measures for (i) a better understanding of the project-related environmental issues; and (ii) to strengthen their role in preparation of IEE, implementation of mitigation measures, and subsequent monitoring. Trainings and awareness workshops are included in the project with the primary focus of enabling the PMU and PIU staff to understand impact assessments and carry out environmental monitoring and implement EMPs. After participating in such activities, the participants will be able to review environmental assessments, conduct monitoring of EMPs, understand government and ADB requirements for environmental assessment, management, and monitoring (short- and long-term), and incorporate environmental features into future project designs, specifications, and tender documents and carry out necessary checks and balances during project implementation.
- 419. The PISC will facilitate the implementation of capacity building program for the PMU, PIU, and contractors, with specific topics on environmental safeguards such as but not limited to the list below. The contractors will be responsible for conducting site-specific/work-specific orientation on environmental safeguards for their workers prior to deployment to work sites. Typical modules would be as follows: (i) sensitization; (ii) introduction to environment and environmental considerations in water supply projects; (iii) review of IEEs and integration into the project detailed design; (iv) improved coordination within nodal departments; (v) monitoring and reporting system; and (vi) project GRM. Specific modules customized for the available skill set will be devised after assessing the capabilities of the target participants and the requirements of the project. The proposed training program along with the frequency of sessions, is presented in Table 9-3.

Table 9-3: Capacity Building Program on EMP Implementation

Description		Target Participants and Venue	Estimate (INR)	Cost and Source of Funds
<ul> <li>Introduction and Sensitization Environmental Issues (1 day)</li> <li>ADB Safeguards Policy Statement</li> <li>Subproject selection criticategorization etc.,</li> <li>Government of India and Government Assam applicable environment safeguard laws, regulations and polincluding but not limited to corestandards, OEHS, Covid -19, safety environment is standards, of EMP into the prodesign and contracts</li> <li>Monitoring, reporting and corrective applanning</li> </ul>	ental licies labor etc. oject	Participants: All staff and consultants involved in the project  Venue: PMU, FREMAA	200,000 (Lump sum)	PMU cost
<ul> <li>Implementing EMP (1/2 day - once as beginning and at a frequency of once six months during implementation)</li> <li>Site-specific mitigation &amp; monitor measures</li> <li>Roles and responsibilities</li> <li>Public relations, Consultations Grievance redress</li> <li>Monitoring and corrective action plant</li> </ul>	oring	Participants: All staff and consultants involved in the subproject. All contractors immediately after mobilization of the contractor  Venue: PIUs	200,000 (Lump sum)	PMU cost

	Description	Target Participants and Venue	Estimate (INR)	Cost and Source of Funds
	<ul> <li>Reporting and disclosure</li> <li>Construction site standard operating procedures (SOP)</li> <li>Chance findings (archeological) protocol</li> <li>Traffic management plan</li> <li>Waste management plan</li> <li>Site clean-up &amp; restoration</li> </ul>			
3.	Contractors Orientation to Workers (1/2 day)  • Environment, health and safety in project construction (OEHS, Covid-19 safety, core labor laws, spoils management, etc.)	Participants: Once before the start of work, and thereafter regular briefing every month once. Daily briefing on safety prior to start of work to all workers (including unskilled laborers)	100,000 (Lump sum)	Contractor's cost

Source: ADB TA Consultant

420. Summary of Capacity Building cost for EMP Implementation

Contractor Cost
 PMU Cost
 Total
 INR 100,000.00
 INR 400,000.00
 INR 500,000.00

421. **Environmental Monitoring Reports (EMRs).** The EMRs will be submitted annually to document the progress on the EMP implementation. The PMU and PIUs will be supported by the PISC to monitor EMP implementation (pre-construction, construction and post construction phases) and implementation of nature-based solutions. An outline of the EMR is in Appendix 10. This outline is a template but additions, such as additional text, tables, charts, figures, may be made to ensure appropriate documentation of (i) project implementation progress, (ii) compliance with safeguard measures and their progress, and (iii) necessary corrective actions. The annual EMRs will be due for submission to ADB within one month following the end of the EMR period. The submission of EMRs to ADB will continue until the project completion report is issued by ADB.

422. The EMRs will be disclosed on the ADB's and FREMAA's websites after review and acceptance by ADB.

# C. EMP Implementation Cost

423. Most of the mitigation measures require the contractors to adopt good site practice, which should be part of their normal procedures already, so there are unlikely to be major costs associated with compliance. There are some of the provisions in bid documents like compliance of the requirements of health and safety during construction works as per applicable labor laws, labor insurance, equipment fitness, provision of labor welfare facilities, healthcare facilities etc. which are unanimously bound to contractor bidding for the project therefore it is understood that costs for such requirements are bound to contractor and no need to consider as cost of EMP implementation. Regardless of this, any costs of mitigation by the construction contractors or consultants are included in the budgets for the civil works and do not need to be estimated separately here. Mitigation that is the responsibility of PMU/PIU will be provided as part of their management of the project, Cost for the capacity building program is included as part of the project. Cost of environmental management is given in Table 9-4.

Table 9-4: EMP Cost

SI. No.	Particulars	Stages	Unit	Total Number	Rate (INR)	Cost (INR)	Costs Covered By
A.	Mitigation Measures						
1	Provision for tree cutting and compensatory plantation (1:10) measures, monitoring and maintenance  Pre-Construction & Construction  Per tree  7,000  4,000						Civil works contract
2	Obtaining and submission of copies (to PMU) all consents, permits, clearances, no objection clearances or NOCs, tree cutting permissions, and other relevant permits from various authorities before the start of construction					5,00,000	Civil works contract
3	Disposal of existing old geo-bags and other materials used as temporary anti-erosion and flood protection measures, and disposal of all solid wastes during construction to designated locations and/or use of local municipal services						Civil works contract
4	Provision of all requisite facilities (i.e. drinking water supply, sanitation, domestic solid waste collection & disposal, fuel supply etc.) at construction camps.  Ensuring rehabilitation of borrow areas and other impacted lands in line with WRD guidelines, and decommissioning of construction camp before handling over the subproject.	Construction & Operation	Lump sum	-	-	30,00,000	Civil works contract
5	Traffic management at work sites (i.e. pavement markings, channelizing devices, arrow panels and warning lights) along with construction and/or strengthening of landing ghats for barges	Construction	Lump sum	-	-	30,00,000	Civil works contract
6	Water sprinkling for dust suppression, barricading, temporary noise barriers, and provision of personal protective equipment (such as boots, life-saving-jackets, etc.)	Construction	Lump sum	-	-	30,00,000	Civil works contract
7	Implementation of biodiversity action plan and other biodiversity conservation and mitigation measures	Construction & Operation	Lump sum	-	-	1,00,00,000	Civil works contract
Subtota	ıl (A)					5,05,00,000	
B.	Monitoring Measures						
1	Air quality monitoring  Construction & Per sample 80 10,000		10,000	8,00,000	Civil works contract		
2	Noise levels monitoring	Construction & Operation	Per sample	20	6,000	1,20,000	Civil works contract
3	Surface water monitoring	Construction & Operation	Per sample	20	15,000	3,00,000	Civil works

SI. No.	Particulars	Stages	Unit	Total Number	Rate (INR)	Cost (INR)	Costs Covered By
							contract
4	Drinking water monitoring  Construction & Per sample 20					3,00,000	Civil works contract
5	Groundwater monitoring Construction & Per sample 20 15,0					3,00,000	Civil works contract
6	Soil monitoring	10,000	1,20,000	Civil works contract			
Subtota		19,40,000					
C.	Capacity Building						
1	Training on EMP Implementation, COVID-19 protocols and other health & safety topics	Pre-construction & Construction	Lump sum	-	1	10,00,000	Civil works contract
2	Preparation of plans and protocols (i.e. traffic management plan, waste or spoil management plan, chance find protocol, and other relevant activities)  Pre-construction Lump & Construction sum						Civil works contract
Subtota	Subtotal (C)						
Total (A	Total (A+B+C)						
Miscella	aneous, provisional sum and contingency @ 5% of the subtotal					26,97,000	
				Gra	nd Total	5,66,37,000	

Source: ADB TA Consultant

# X. CONCLUSIONS AND RECOMMENDATIONS

- 424. The conclusions are based on environmental assessment carried out for Morigaon Subproject, which is one of the four subprojects identified under proposed ADB CRBFRERMP. The identification and selection of subprojects is based on the vulnerability of the area to flood and erosion of the Brahmaputra River in Assam. The subproject is needed to safeguard the people, property and environment from frequent and devastating floods of the Brahmaputra River.
- 425. The subproject at Morigaon District was considered as environmental category B under ADB SPS 2009 and the findings of the IEE study support this categorization as no significant impact are anticipated to be generated from the subproject.
- 426. Under the subproject there are four project components: (i) riverbank revetment and apron works with geo-bags at 5 locations for a total of 15.65 km (Mikirgaon Kathani Tengaguri area for 7.5 km, Kupatimari Balidunga area for 1.9 km, Upstream of Panchali Spur for 0.25 km, Down strean of Panchali Spur to Baralimari for 2 km and Gagolmari to Garubandha for 4 km) (ii) upgrading embankment works for 1.15 km (iii) adaption works/emergency contingency for 0.25 km and (iv) 7 porcupine screens over 3 layers of Pre-Stressed Concrete covering 1 km
- 427. Nature-based solutions (NbS) e.g., bioengineering techniques such as the planting of reeds will be pilot tested to be applied to embankment slopes to reduce maintenance requirements from the risk of rain cuts and to provide local stakeholders with income generating activities opportunities. AADB will establish a PIU which will be responsible for implementing the nature-based solutions under the proposed ADB project CRBFRERMP. AADB will develop, implement, improve, guide, and supervise pilot nature-based solutions including relevant research and dissemination of research results. The pilots will provide employment opportunities for riverine rural poor and as the pilots can be upscaled to broader implementation, more employment opportunities will be created in the next phases. The purposes of the AADB pilots are to prevent erosion of the slopes of embankments, to plan and promote wetland revival and biodiversity, and to promote siltation on possibly reclaimed land. Presently for the pilot project, AADB shall focus on providing NbS for embankments and riverbanks and wetland conservation. AADB shall be identifying the final locations for NbS pilots along with FREEMA and WRD based on land availability (government owned land), proximity to existing forest nurseries, budget finalization and approvals etc. Once these pilot plots are identified, this IEE shall be updated along with the disclosure of roles and responsibilities of AADB's PIU, accordingly. FREMAA shall assist AADB for procurement of all goods and services.
- 428. All potential impacts associated with proposed anti-erosion and flood protection works were identified in relation to pre-construction, construction, and operation phases. Planning principles and design considerations have been reviewed and incorporated into the site planning and design process wherever possible.
- A29. Construction activities will be confined to the selected sites along the banks of Brahmaputra River spread over Morigaon District, and the interference with the general public and community around is minimal. There will be temporary negative impacts, arising mainly from construction dust and noise, hauling of construction material, waste and equipment on local roads (traffic, dust, safety etc.), mining of construction material, occupational health and safety aspects. During the construction phase impacts will arise from the dust and noise, increase in traffic by the construction vehicles, and from the need to dispose of large quantities of waste soil and also the disposal of geobags used earlier for temporary flood protection works by WRD. The social impacts (access disruptions) due to construction activities are negligible as most of the works are confined to the inhabited river banks. There shall though be some impacts on properties and CPRs. A RP for the subproject areas has been prepared and shall be part of the bidding document which shall address the social concerns. General temporary reversible impacts around inhabited subproject area due to setting up of the construction camp by the contractor are expected, and there are well developed

methods of mitigation that are suggested in the EMP. Other specific measures include safe handling of wastes, minimize tree cutting and vegetation removal at various sites.

- 430. The subproject area is primarily a rural area and no subproject component is located within protected or sensitive environmental areas such as forest areas, WLS & NP, Ramsar wetlands or archeologically protected areas.
- 431. The nearest PA is Pobitora WLS which is around 3.22 km from the subproject intervention areas. The subproject sites are also 12.830 km from the ESZ of Amchang WLS and within 5-10 km of Orang NP, which is on the northern bank of the Brahmaputra River. The ESZ of Pobitora WLS & Orang NP are yet to be notified and thus a 10 km radius from the boundary of the PAs shall be taken as ESZ. On 14<sup>th</sup> July 2023, FREEMA obtained no objection letter from the Office of the Principal Chief Conservator of Forest (Wildlife) and Chief Wildlife Warden, Assam for construction activities within the ESZ of Pobitora WLS and Orang NP. As part of condition, the project will ensure that (i) no porcupines will be installed and no adverse impact shall be caused to Ganges River Dolphin (*Platanista gangetica*) and other riparian wildlife including their habitat during project implementation. No negative impacts on the protected areas are foreseen.
- 432. As per information made available from IBAT, there are 110 IUCN red listed species within 50 km radius of the project area. These includes 14 CR (1 floral, 7 avian, 5 reptilian and 1 mammalian species), 35 EN (1 floral, 1 Arthropoda, 9 reptilian, 2 Pisces, 9 avian and 13 mammalian species) and 61 VU species (4 floral, 1 Arthropoda, 9 reptilian, 6 Pisces, 23 avian and 18 mammalian species). However, no negative impact is anticipated on any endangered species as the works shall be restricted on the river banks since these are not found in this area currently.
- 433. Dolphin and other endangered species found in the Brahmaputra River and other nearby areas are not exclusive to the project site. No damage to the habitat of these species is anticipated. There are no other environmental sensitive resources found in the project area which is likely to be affected by the project.
- 434. Biodiversity and ecology assessments including census of IUCN Red listed species and sites that are critical for the survival of migratory and congregatory species shall be carried out during the 1<sup>st</sup> monsoon season of the construction period for the entire project area under CRBFRERMP (all the 4 subprojects) by specialized Ecologists appointed by PISC. The methodology shall include belt & transect walks, point counts, quadrat methods etc. as per approved standard methodologies. PISC shall obtain necessary permissions from the forest and wildlife departments before start of the assessment surveys. The assessments shall be undertaken within a 1km radius of the proposed interventions in the subproject including at but not limited to riverine chars, bank lines, beels having direct connection with the Brahmaputra River in the subproject area and at other locations identified by the Engineer. In case of any affected species in the project areas (i.e., 4 subprojects) findings that requires mitigation measures, BAP will be implemented, and the IEE shall be updated by PISC & FREEMA and submitted to ADB for necessary actions.
- 435. A second biodiversity & ecology assessments including census of IUCN Red listed species shall be carried out during the winter season in the operation period for the entire project area (all the 4 subprojects) by specialized Ecologists appointed by PISC/FREEMA adopting similar methodologies and at similar locations where surveys were carried out during construction period to ascertain the benefits of the BAP & necessary course corrections. The assessment report and the status of the monitoring shall be part of the environmental monitoring reporting.
- 436. The project entails various impacts on the environmental setting of the area. While some are negative, there are many bearing benefits, these include the following:
  - (i) The Brahmaputra River carries more water per unit area of basin than any other river in the world, The area experiences heavy rainfall during monsoon with average annual rainfall of 1770 mm. The proposed project, through strengthening the reliability of the existing

- embankments and riverbank protection works will prevent people from the impacts of devastating floods
- (ii) The selected Morigain subproject area is prone to extreme hazards of bank erosion, and embankment breaches. This results in loss of productive agriculture land, infrastructure and damage to environment. The proposed project will result in protecting loss of precious agriculture productivity
- (iii) The project area fall within 10 km of Pobitora Wildlife Sanctuary & Orang NP, ESZ of whose are yet to be notified.
- (iv) The afforestation will not only help in compensating losses of trees but also increase tree cover in the long run due to the compensatory afforestation at the rate of 1:10 as per the state government policy
- (v) There are large number of wetlands, beels and other water bodies (fish ponds) in the study area, however these are not likely to be affected by the project intervention. The proposed project is likely to enhance the fish productivity in these water bodies due to protection from flooding and siltation under this project
- (vi) The people are largely poor in the area, many of them depend on fisheries, agricultural activities and forest resources. The area is vulnerable to the floods and erosion and the subproject is aimed at strengthening the flood protection measures in the area and addressing the soil erosion problem. The economic gain is expected to be high
- 437. Provided that the recommended mitigation measures are implemented, no impact is anticipated on endangered species like river Dolphin due to project activities. Some of the trees along the embankment are likely to be cut. The recommeded compensatory afforestation requirement will be implemented, survival rate is monitored and sustained, and the positive benefits are likely to be accrued. The project is will bring positive impact to wetlands around the subproject area, pond fisheries and agricultural productivity due to protection from flood and reduced sedimentation. Project activities are likely to generate some adverse environmental impacts during construction. However, these will be temporary. Implementation of the prescribed mitigation measures will minimize impacts. Moreover, the impacts shall be monitored continually by implementing the EMP and EMoP.
- 438. The project is welcomed by all the stakeholders. Stakeholders were involved in developing the IEE through face-to-face discussions, on site meetings, and village level consultation workshops, which was conducted for larger public participation in the project. Views expressed by the stakeholders were incorporated into the IEE and the planning and development of the project. The IEE will be made available at public locations and will be disclosed to a wider audience via the PMU and ADB websites. The consultation process will be continued during project implementation to ensure that stakeholders are engaged in the project and have the opportunity to participate in its development and implementation. The project's grievance redress mechanism will provide the citizens with a platform for redress their grievances, and describes the informal and formal channels, time frame, and mechanisms for resolving complaints about environmental performance
- 439. There is a possibility that the subproject area may be affected by the impacts of climate change and other external events including major earthquakes and upstream development works such as hydropower development. While the impacts of these events may well extend beyond the economic life of the subproject investments (of 30 years), available study indicates the possible climate change impact of increased precipitation by up to 30% in the north-eastern region by 2040-60, although diverse anticipation still coexists. A large-scale earthquake (and landslides) may exacerbate the sediment loads of the Brahmaputra, whereas the hydropower dams upstream may reduce the sediment inflow. On these accounts, the systematic monitoring of the river dynamics to be strengthened under the project will facilitate the identification and implementation of necessary

measures to adapt to any emerging changes in the construction and post-construction phase of the subproject.

- 440. The project involves strip acquisition of land for strengthening the existing embankments and associated structural relocation. The concerned land acquisition and resettlement cases will be addressed following the Government of India's and Government of Assam's laws and regulations, and ADB's Involuntary Resettlement Policy, which has been stipulated in the resettlement framework, based on which resettlement plans are being parallelly prepared and implemented to address all the cases. Extensive public consultation has been carried out, consistent with state guidelines. For affected people, support will be provided to improve, or at least restore, the preintervention income and livelihoods standards, and productive capacity. In addition, the subproject will provide construction labor opportunities and community development assistance to nearby communities and to landowners whose land will be acquired, or structures be affected, including non-title holders.
- 441. Though the impact of COVID-19 pandemic has subsided with a sustained vaccination campaign and following of appropriate behavior. The recurrence of pandemic like situation cannot be ruled out. In case of recurrence of the COVID-19 pandemic in India the local community members involved in project activities may be at a heightened risk of virus exposure. Project shall also adhere to necessary protocols in response to infectious diseases such as the corona virus disease (COVID-19) consistent with the guidelines of relevant government healthcare agencies and the World Health Organization.
- 442. The IEE and EMP will be included in the bid and contract documents to ensure compliance with the conditions set out in this document. The EMP will assist the PMU, PIU, PISC, and contractors in mitigating the environmental impacts, and guide them in the environmentally sound execution of the proposed project. The EMP will also ensure efficient lines of communication between PIU, PMU, PISC, and contractor. The EMP shall be made binding on all contractors operating on the site and will be included in the contractual clauses. Non-compliance with, or any deviation from, the conditions set out in this document shall constitute a failure in compliance. Copy of the EMP will be kept on site during the construction period at all times.
- 443. The subproject will benefit the general public by contributing to the long-term improvement of anti-erosion, flood protection, and community livability in the project coverage area. The potential adverse environmental impacts are mainly related to the construction period, which can be minimized by the mitigation measures and environmentally sound engineering and construction practices. Therefore, as per ADB SPS, the project is classified as environmental Category B and does not require environmental impact assessment. However, to conform with government guidelines all necessary permissions and NOCs are to be obtained from the concerned departments prior to start of construction.
- 444. This IEE shall be updated by PMU to reflect any changes in design, locations, interventions, amendments etc. and will be reviewed and approved by ADB. Where unanticipated environmental impacts become apparent during subproject implementation, this IEE will be updated and its EMP, or prepare a new environmental assessment and EMP to assess the potential impacts, evaluate the alternatives, and outline mitigation measures and resources to address those impacts.

Appendix 1: Summary of Flood and Riverbank Erosion Assets to be Constructed

Type of Work	Dibrugarh (Including Tinsukia district)	Morigaon	PGP/Guwahati West	Goalpara	Total Project
New Embankment (km)	1.20	0.00	0.00	2.08	3.28
Upgrading Embankment (km)	0.00	1.15	0.00	0.00	1.15
Riverbank Revetment (km)	21.26	15.65	11.54	11.35	59.80
Adaptation Works/Emergency contingency (km)	4.65	0.25	8.75	0.25	13.90
Porcupine screen (no.)	173	7	8	6	194
Porcupine screen (km)	24.1	1.0	2.7	4.5	32.3
Regulator (no.)	1	0	0	3	4
Fish pass (no.)	1	0	0	0	1
Other works	Revival of Maijan beel with nature-based solutions	-	<ul> <li>Pump house at Palashbari</li> <li>Hostel for trainees next to Assam Water Center in Guwahati</li> </ul>	-	As listed

# **Appendix 2: Details of Scope of Works**

Subproject	New Emba ments (km)		Upgradir bankm (km	ents	Riverbank Revetments (km)				mer- ontin- y	Porcu- pine screen (no.)	Porcu- pine screen (km)	Regulator		Fish pass (no.)	Other works
Dibrugarh	Close gap in	1.20	0	2	Nagaghuli to Kachari Line	0.90	Kasuoni	1.00	173	24.1	RCC triple	1	1		
	embankment at Maijan				Filunuguri to 7400 ft Spur	1.70	Mothola	2.40			shutter sluice gate			The state of the s	
					DTP Dyke (Dibrugarh Town Area)	3.93	DTP dyke	1.00	P dyke 1.00			in Maijan Beel em-			nature
					DTP Dyke (Amoraguri)	0.27	Emer- gency	0.25				bankment			lutions
					Mohanaghat	0.78	Jenny								
					Nagakhelia	0.60	1							Revive of Maijan beel with nature based so-	
					Chaulkhowa at D/S of Bo- gibeel Bridge	3.69									
					Milanpur to Hatighuli	1.50									
					Pheliai to Naokota	2.00									
					Gariating Gaon	0.40	1								
					Simaluguri Satra	0.40									
					Bahjan to Notun Gaon	2.10	7								
					upstream Guijan	0.30									
					Rungagorah to Dinjan	2.70		-							
Subproject Total	1.20		0		21.26		4.65	4.65		24.1	1		1		
Morigaon	0		Shift- ing/wid-	0.70	Mikirgaon-Kathani-Tenga- guri area	7.50	Emer- gency	0.25	7	1.0	0	0			
			ening existing		Kuptimari-Balidunga area	1.90									
			embank- ment at Kup- timari		Upstream of Panchali spur	0.25									
			Chutia- gaon	0.45	Downstream of Panchali spur to Baralimari	2.00									
			spur re- coup- ment		Gagalmari-Garubandha area	4.00									
Subproject Total	0		1.1	5	15.65		0.25		7	1.0	0	+	0		

Subproject	New Embi ments (km)	.,,,,,	Upgrading Em- bankments (km)	Riverbank Revetments (km)		Adapti Works/E gency co genc (km)	mer. entin-	Porcu- pine screen (no.)	Porcu- pine screen (km)	Regulator (no.)		Fish pass (no.)	Other works
PGP/Gu- wahati West	0		0	Kalitapera Futuri	0.80	Palash- bari Guwahati	3.50	8	2.7	0		0	Pump house at Palishbari
				Simina	0.64	West	0.00						Hostel for trainees next to
				Guimara	0.20	-							
				Gumi	0.85	Emergency	0.25						
				Borakhat	3.90								Assam Water Center in
				Panikhaity	1.10	7							
				Lotordia	2.60	7							Guwahati
Subproject Total	0		0	11.54		8.75		8	2.70	0		0	
Goalpara	Embank- ment Goal- para town	2.08	0	Goalpara Town Two stretches, 2.35 km - Baladmari 3.00 km - Goalpara (geobags with PCC blocks)	5.35	Emer- gency	0.25	6	4.50	Goalpara town (1 shutter sluice and 4 shutters sluice)	2	0	
				Chinair to Jaleswar	6.00					Chunari (4 shutters)	1	0	
Subproject Total	2.08		0	11.35		0.25		6	4.50	3		0	
Project To-	3.28		1.15	59.80		13.90	0	194	32.30	4		1	As above

# Appendix 3: Rapid Environmental Assessment (REA) Checklist



Memorandum

South Asia Department Environment, Natural Resources and Agriculture Division

2 December 2022

To: Bruno Carrasco)

Director General concurrently Chief Compliance Officer, SDCC

Through: Bruce Dunn BKQuu 8-Dec-2

Mio Oka (e-signed 2 December 2022)

Director, SAER

From: Olivier Drieu (e-signed 2 December 2022)

Senior Water Resources Specialist, SAER

Subject: 56283-001 India: Climate Resilient Brahmaputra Integrated Flood and Riverbank

Erosion Risk Management Project in Assam — Request for Approval of

Environment Categorization

Attached for your review and approval:

Environment (B)

REA Checklist

3. Climate Screening Checklist

COVID-19 Checklist for Environment

cc: B. Angeles, SAER; O. Joyce, SAER

# **ENVIRONMENT CATEGORIZATION**

Date: 2 December 2022

A. Instructions	
Chief Compliance Officer (CCO). OM F1/OP on Safeguard Review Proce (ii) The classification of a project is a continuing process. If there is a char the Sector Division submits a newform and requests for recategorization,	Division (SDSS) for endorsement by SDSS Director, and for approval by the dures (paras. 4-7) provides the requirements on environment categorization age in the project components or/and site that may result in category change, and endorsement by SDSS Director and by the CCO. The old form is attached
	It the project is highly complex and sensitive (HCS), for approval by the CCO be highly risky or contentious or involve serious and multidimensional and
B. Project Data	
Country/Project No./Project Title ; IND: Climate Resilie Management Project	nt Brahmaputra Integrated Flood and Riverbank Erosion Risk in Assam
	nent, Natural Resources and Agriculture
Processing Stage : Project Concept Paper	ar .
Modality :	MA STATE OF THE ST
[ x ] Project Loan [ ] Program Loan [ ] Financial Interm [ ] Sector Loan [ ] MFF [ ] Emergency Ass [ ] Results-based lending <sup>1</sup> [ ] Other financing	istance [ ] Grant
	DRY BASED ON THE SET OF CRITERIA IN OMF1 (PARAS, 6-7)]
C. ENTINOMIENT ON EGONT (FEELOSE TION ONE ON EGO	AT DIODE OF THE OUT OF OUTER AT IN OME TO THE OUT OF
[ X ]NEW [ ]REC	ATEGORIZATION — PREVIOUS CATEGORY [ ]
Category A x Category B	Category C CATEGORY FI
D. Basis for Categorization/ Recategorization (please, attach	supporting documents):
D. Dusis for Gategorization (Councy) rization (prease, attack)	appointing documents).
[x] REA Checklist	
[x] Project and/or Site Description	
[ ] Other:	
E. Comments	STANCAS AND CONTRACTOR OF THE STANCA
Project team comments:	SDSS Comments:
The project aims to reduce economic vulnerability and social disruption induced by flood and riverbank erosion flood prone areas along the main stem of the Brahmaputra River in Assam. It will (i) stabilize identified critical locations within four river reaches by providing integrated climate resilient riverbank erosion and flood protection infrastructure to ultimately recover lost floodplain	Based on the information provided during the categorization process the Category B for Environment can be confirmed However, given the sensitivity of the Brahmaputra River which supports significant biodiversity interest and is itself a Ke
and charland and enhance navigation; (ii) strengthen institutional capacity; and (iii) support improved livelihoods of the most vulnerable riparian population and increase their resilience to shocks through inclusive economic empowerment.	Assessment needs to be done to establish whether CH is triggered for the areas where the works will be and to confirm that
The project is categorized as "B". Subproject areas are in rural parts of Assam. No key biodiversity areas or national protected areas nearby the subprojects. None of the project components will have significant adverse environmental impacts because environmental risks are mostly temporary on air, water, soil and noise during construction periods. Mitigation measures will be	unlikely that project risks will be significant. However detaile information in the EMP will be needed to ensure that project activities do not impact on the river.

<sup>&</sup>lt;sup>1</sup> For Results-Based Lending (RBL) modality, please refer to the <u>Staff Instruction on Business Processes for RBL for Programs</u> issued on 17 March 2021. The <u>supplemental checklist</u> needs to be submitted to SDSS for confirmation of eligible activities under the RBL program by the CCO.

readily available and compliant with international standards and practices.	Nature-based Solutions should be exp schemes which appear to be largely tradi solutions in the information provided.	
	Senior Enviror	Duncan Lang ment Specialist, SDSS 08/12/22
F. Approval		
Proposed by:	Endorsed by:	
(e-signed 2 December 2022)	BKQum	
Olivier Drieu, Senior Water Resources Specialist SARD/SAER Project Team Leader Date: 2 December 2022	Bruce Dunn, Director, SDSS Date: 8 December 2022	
(e-signed 2 December 2022)		
Brando M. Angeles, Associate Environment Officer SARD/SAER Date: 2 December 2022	Approved by:	
Endorsed by:	3 Chia	Highly Complex
(e-signed 2 December 2022)	Bruno Carrasco	and Sensitive Project
Mio Oka, Director, SAER Date: 2 December 2022	Director General, SDOD concurrently Chief Compliance Officer Date: 8 December 2022	10 0.0.78.T.728

# Rapid Environmental Assessment (REA) Checklist

## Instructions:

- (i) The project team completes this checklist to support the environmental classification of a project. It is to be attached to the environmental categorization form and submitted to the Environment and Safeguards Division (SDES), for endorsement by Director, SDES and for approval by the Chief Compliance Officer.
- (ii) This checklist focuses on environmental issues and concerns. To ensure that social dimensions are adequately considered, refer also to ADB's (a) checklists on involuntary resettlement and Indigenous Peoples; (b) poverty reduction handbook; (c) staff guide to consultation and participation; and (d) gender checklists.
- (iii) Answer the questions assuming the "without mitigation" case. The purpose is to identify potential impacts. Use the "remarks" section to discuss any anticipated mitigation measures.

# Country/Project Title:

India: Climate Resilient Brahmaputra Integrated Flood and Riverbank Erosion Risk Management Project in Assam

#### Sector Division:

SAER/SARD

Screening Questions	Yes	No	Remarks
Project Siting     Is the Project area adjacent to or within any of the following environmentally sensitive areas?			
Cultural heritage site	¥		There is no cultural heritage site in the subproject areas. All the project related activities will be confined within 20-30m oright of way (RoW). However, there are temples, mosque (i.e. Namghar) in nearby villages with human settlements.
<ul> <li>Legally protected Area (core zone or buffer zone)</li> </ul>		~	Subproject areas do not fall into any core zone or buffer zone of legally protected area. In Morigaon subproject area, Orang National Park is located on the other side (ie: north bank) of the Brahmaputra River at an aerial distance of approximately 10 km. Pobitora Wildlife Sanctuary is located approximately 4 km from the end point of the reach downstream towards countryside. Moreover, the subproject area and the wildlife sanctuary are separated by human settlements, state highways and other human activities. Since the project related activities will be within the RoW at the southern bank of the Brahmaputra River, these areas will not have any impact that could potentially be caused by project activities.  For the Dibrugarh subproject, the Dibru-Saikhowa National Park is more than 15 km upstream of the location of the proposed anti-

Screening Questions	Yes	No	Remarks
			erosion measures. The other proposed measures are located downstream of these anti-erosion measures. Thus, all the proposed works do not fall into any core zone nor buffer zone of the legally protected area.
■ Wetland	J		The subproject areas do not fall under any perennial wetlands. However, there are many wetlands and waterbodies nearby subproject areas, which become active during the rainy season.
Mangrove		1	Subprojects are not located along any coastal zones. Hence no such sensitive ecosystems
Estuarine		1	exist nearby.
<ul> <li>Special area for protecting biodiversity</li> </ul>		1	Target sites are not adjacent to or within any special area for biodiversity protection.  At Palasbari-Gumi-Guwahati West subproject, vegetation cover exists along the highland of the Dakhala area which is a reserve forest. However, the project related activities for riverbank protection works will be limited to adjacent land along the riverbanks. Hence, no project impacts on the reserve forest are anticipated.  Please see remarks above for the legally protected areas related to Dibrugarh and Morigaon subprojects.
B. Potential Environmental Impacts Will the Project cause			
<ul> <li>impairment of historical/cultural areas; disfiguration of landscape or potential loss/damage to physical cultural resources?</li> </ul>		1	There are neither historical sites nor cultural areas in any of the four subproject areas.
<ul> <li>disturbance to precious ecology (e.g. sensitive or protected areas)?</li> </ul>		1	The project activities in the subproject areas will not cause disturbance to precious ecology such as sensitive or protected areas.
<ul> <li>alteration of surface water hydrology of waterways resulting in increased sediment in streams affected by increased soil erosion at construction site?</li> </ul>		1	The project activities in the subproject areas will not cause alteration of surface water hydrology of waterways by increased soil erosion at construction sites. Overall, the project activities, including launching of geotextiles bags, etc., will mitigate riverbank erosion and enhance land reclamation in the vicinity of the subproject sites.
<ul> <li>deterioration of surface water quality due to silt runoff and sanitary wastes from worker-based camps and chemicals used in construction?</li> </ul>	¥	-11	Worker-based camps will be established away from the main channel towards country-side. These camps will generate minimal sanitary waste. Potential contamination of water induced by camp operations is expected, however these impacts are of local and temporary nature (i.e., during the construction periods only). Chemicals will not be used during the construction activities.
<ul> <li>increased air pollution due to project construction and operation?</li> </ul>	1		During the construction periods, increase of the air pollution may result due to construction activities such as movements of vehicles, potential use of generators in workers camps, etc
<ul> <li>noise and vibration due to project construction or operation?</li> </ul>	1		The project activities are expected to increase noise and vibration levels

Screening Questions	Yes N		Remarks
			associated with use of construction machineries (geotextile bags stitching machines, use of generators in workers camps) and use of vehicles.
<ul> <li>involuntary resettlement of people? (physical displacement and/or economic displacement)</li> </ul>	<b>V</b>		The project activities will be focused on the existing underwater and and immediate vicinity of above water bank of the Brahmaputra River. Hence, physical displacement and resettlement of people living on some of the embankments targeted under the project will be needed for their rehabilitation. Details will be confirmed after the Poverty and Social Impact Assessment studies during the project preparation stage.
<ul> <li>disproportionate impacts on the poor, women and children, Indigenous Peoples or other vulnerable groups?</li> </ul>		¥	Disproportionate impacts on the poor, women, children, indigenous peoples or other vulnerable groups are not anticipated due to the project activities. The project includes an output to specifically address people living on the embankments or chars in the subproject areas who are poor and destitute and negatively affected by river erosion or floods, especially women in these locations.  After completion of the works in the subproject areas, there will be growth in economic activities in the area benefitting all riparian population.
<ul> <li>poor sanitation and solid waste disposal in construction camps and work sites, and possible transmission of communicable diseases (such as STI's and HIV/AIDS) from workers to local populations?</li> </ul>	<b>V</b>		Establishment of construction camps will temporarily add to the population in the subproject areas and likely to have poor sanitation and solid waste disposal in the camps and work sites, where transmission of communicable diseases from workers to local populations are possible.  As the workers are expected to be from the
			same or adjacent districts within the state which will maintain cultural balance among the workers and local populations.
<ul> <li>creation of temporary breeding habitats for diseases such as those transmitted by mosquitoes and rodents?</li> </ul>	<b>V</b>		The project activities will not directly create any breeding habitats for diseases such as those transmitted by the mosquitoes and rodents. However, improper disposal of domestic solid waste generated by workers camps can provide suitable conditions for rodents and mosquitoes.
<ul> <li>social conflicts if workers from other regions or countries are hired?</li> </ul>		1	Workers will be recruited by the contractors from the same or adjacent districts.
<ul> <li>large population influx during project construction and operation that causes increased burden on social infrastructure and services (such as water supply and sanitation systems)?</li> </ul>		1	Large population of workers is not expected considering the limited scope of works. Most of the labors will be hired locally and a few some may be from the nearby districts.
<ul> <li>risks and vulnerabilities related to occupational health and safety due to physical, chemical, biological, and radiological hazards during project construction and operation?</li> </ul>	J		There are risks and vulnerabilities related to occupational health and safety due to physical hazards during construction.
<ul> <li>risks to community health and safety due to the transport, storage, and use and/or disposal of materials such as explosives, fuel and other chemicals during construction and operation?</li> </ul>		1	No explosive will be used for any of the works. Fueling of vehicles used for the project purpose will be undertaken in the public gasoline stations.

 $INTERNAL. This information is accessible to ADB \, Management \, and \, staff. \, It \, may \, be \, shared \, outside \, ADB \, with appropriate permission.$ 

4

Screening Questions	Yes	No	Remarks
<ul> <li>community safety risks due to both accidental and natural causes, especially where the structural elements or components of the project are accessible to members of the affected community or where their failure could result in injury to the community throughout project construction, operation and decommissioning?</li> </ul>	1		During the construction phase, health and safety risk of nearby communities may have increase due to the operations of vehicles and machines.
generation of solid waste and/or hazardous waste?	1		Worker camps and storage facilities will only generate solid waste.
use of chemicals?		1	Chemicals will not be used for any of the project activities.
<ul> <li>generation of wastewater during construction or operation?</li> </ul>	1		During construction periods, worker camps will generate some wastewater.

## A Checklist for Preliminary Climate Risk Screening

Country/Project Title: India: Climate Resilient Brahmaputra Integrated Flood and Riverbank Erosion Risk Management Project in Assam

Sector: Environment, Natural Resources and Agriculture

Subsector: Rural flood protection; Rural water policy, institutional and capacity

development

Division/Department: SAER, SARD

S	Screening Questions		Remarks <sup>1</sup>
Location and Design of project	Is siting and/or routing of the project (or its components) likely to be affected by climate conditions including extreme weather related events such as floods, droughts, storms, landslides?	0	Not likely. There is no alternative options for the subproject sites.
	Would the project design (e.g. the clearance for bridges) need to consider any hydro-meteorological parameters (e.g., sea-level, peak river flow, reliable water level, peak wind speed etc)?	2	Trends of increased 24-hour rainfall events and number of rainy days (ie: rainfall greater than 2.4 mm in 24 hours) have been observed and projected in Assam that could result in increases of river discharges and riverbank erosion rates associated with highly turbulent flows reaching the deeper levels of the river. The crest levels of the flood embankment to be built/rehabilitated will be derived from peak flood water levels and peak wind generated wave heights. Both of these may increase in the future. Additionally, with climate-induced increased discharges, current loading may increase. The design of the underwater and riverbank protection works will include parameters such as high flood levels and river flow velocity.
Materials and Maintenance	Would weather, current and likely future climate conditions (e.g. prevailing humidity level, temperature contrast between hot summer days and cold winter days, exposure to wind and humidity hydro-meteorological parameters likely affect the selection of	1	Increase in flood water levels and more intense rainfall in the project area beyond the anticipated and designed levels will require higher embankments to provide the same level of protection.  Also, increased river discharges and flow velocities induced by

<sup>&</sup>lt;sup>1</sup> If possible, provide details on the sensitivity of project components to climate conditions, such as how climate parameters are considered in design standards for infrastructure components, how changes in key climate parameters and sea level might affect the siting/routing of project, the selection of construction material and/or scheduling, performances and/or the maintenance cost/scheduling of project outputs.

6

	project inputs over the life of project outputs (e.g. construction material)?		climate change may result in increased scouring, hence in increased scour protection elements along the riverbanks.
	Would weather, current and likely future climate conditions, and related extreme events likely affect the maintenance (scheduling and cost) of project output(s)?	2	The predicted increase in peak levels and volume of floods due to climate change will require more frequent monitoring, repair and maintenance activities by Water Resources Department and communities, as well as appropriate operation and maintenance budgets.
Performance of project outputs	Would weather/climate conditions, and related extreme events likely affect the performance (e.g. annual power production) of project output(s) (e.g. hydro-power generation facilities) throughout their design life time?	2	The predicted increase in peak levels and volume of floods due to climate change over the 30 years design life span of the assets poses threat to the communities behind the flood embankments. Activities under the project will include riverbank protection and flood embankments works as well as community-based flood risk management capacity building to increase resilience to flood and erosion and enable the communities to adapt to and be better prepared against the challenges of extreme flood events.

Options for answers and corresponding score are provided below:

Response	Score		
Not Likely	0		
Likely	1		
Very Likely	2		

Responses when added that provide a score of 0 will be considered low risk project. If adding all responses will result to a score of 1-4 and that no score of 2 was given to any single response, the project will be assigned a medium risk category. A total score of 5 or more (which include providing a score of 1 in all responses) or a 2 in any single response, will be categorized as high risk project.

Result of Initial Screening (Low, Medium, High): High

Other Comments:	
전 5년 6일 1, 18 전환 1110년 12 전환 28 1 전환 12명 	

(e-signed 2 December 2022) Prepared by: Olivier Drieu

7

#### PROJECT DESCRIPTION

# INDIA: CLIMATE RESILIENT BRAHMAPUTRA INTEGRATED FLOOD AND RIVERBANK EROSION RISK MANAGEMENT PROJECT IN ASSAM

#### Rationale

Combining structural and nonstructural measures, the project will be implemented in four high-priority floodand erosion-prone subproject areas selected to contribute to the broader stabilization of the Baramaputra River in Assam.<sup>1</sup> The project will (i) stabilize identified critical locations within the four river reaches by providing integrated climate resilient riverbank erosion and flood protection infrastructure to ultimately recover lost floodplain and charland and enhance navigation2; (ii) strengthen the institutional capacity for climate and disaster resilient FRERM supported by an enhanced knowledge base to inform risk-based decisions related to disaster prevention and asset maintenance; and (iii) support improved livelihoods of the most vulnerable riparian population and increase their resilience to shocks through inclusive economic empowerment.

The project will focus on priority river reaches of the Brahmaputra Main Stem (Figure 1), and will inloude a full range of structural and nonstructural measures in each reach.

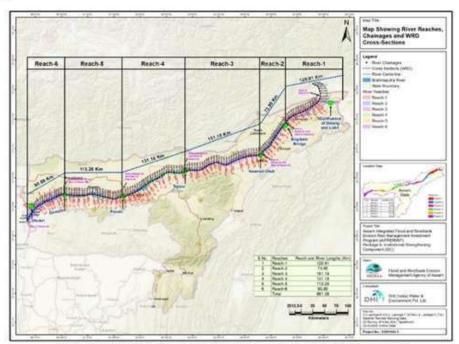


Figure 1. Map of the Reaches of the Brahmaputra Main Stem in Assam

# Structural Measures

Riverbank protection. To cope with riverbank erosion on the Brahmaputra Main Stem, the project will dominantly follow the ADB-financed Assam Integrated Flood and Riverbank Erosion Risk Management Investment Program (AIFRERMIP)<sup>3</sup> approach of building long-guiding geotextile sand-filled bags (geo-

<sup>&</sup>lt;sup>1</sup> The four high-priority subprojects are Dibrugarh, Morigaon, Palasbari-Gumi-Guwahati West, and Goalpara.

<sup>&</sup>lt;sup>2</sup> An accretion in a river, the chars are valuable to the economy as additional cultivable areas.

The multitranche financing facility (MFF) to India for the Assam Integrated Flood and Riverbank Erosion Risk Management Investment Program was approved by ADB in 2010 to increase the reliability and effectiveness of flood

bags) revetments in an adaptive way. These combine the stabilization of riverbanks at erosion locations and guide the river over some length, hence contributing to larger river stabilization. Also, activities will include provisions for adaptation of existing Water Resources Department (WRD) and AIFRERMIP works in the selected reaches to accelerate the stabilization process of longer river reaches.

Flood embankments. The project will aim at providing riverbank protection first, and then building/rehabilitating climate-resilient modern multi-purpose flood protection embankments, including systematic geotechnical engineering to reduce future risk of breaches. Multi-purpose embankments are primarily characterized by separating the flood protection function (through a separate crest at the river side) and the transport function (through a road on a lower lying land-sided shoulder). The embankment design will be based on morphological river modelling accounting for a range of possible river morphologies which could result in different flood water levels for the same return periods.

Land reclamation via channel closures. Land reclamation benefits are important aspects to enhance socioeconomic development, especially in the Dibrugarh and Palasbari-Gumi reaches. It will be investigated
further whether reclamation could also be feasible in other reaches. Land reclamation will involve channel
closures through dredging ('sand overloading') and pro-siltation measures ('porcupines') but also
bioengineering measures to trap fine sediments during the flood season. The closed channels might be
equipped with upstream intakes for a defined water flow to be used for example for wetland
conservation/restoration, dry season irrigation purposes, and local drainage.

Ancillary structures. Embankments will be provided with openings ('sluice gates') to enable water to flow onto and from the floodplain. Sluice gates will be provided with fish passes, where required, to enable interconnectivity of floodplain and river and enhance biodiversity.

Nonstructural Measures of the Project

Flood forecasting and early warning. In continuation of AIFRERMIP, State Government of Assam water level forecasting and warning measures will be continued and expanded along the Brahmaputra Main Stem. These measures will be developed in parallel to a World Bank project. The measures to be developed by the project can be integrated later into a comprehensive system for the Brahmaputra floodplain.

Flood mapping. This includes covering the flood and erosion risk, but also providing information, such as inundation (extents, depth, duration), vulnerability to flooding of the affected population and of assets (including critical assets) in urbanized areas (for example Gumi and Dibrugarh). Flood hazard assessment for rural areas will enable to assess the potential of flooding (depth and duration) during different embankment breach scenarios and for different combinations of high river flood levels and rainfall events.

Surveys and river monitoring. The project will establish baseline information through systematic surveys of all river channel in one reach during successive flood seasons<sup>1</sup> and high-resolution topographic surveys providing the baseline digital elevation models or DEM for accurate flood hazard and flood risk assessment. The baseline surveys will also improve the accuracy of the flood forecasting and warning models for the Brahmaputra Main Stem.

Capacity building. The project will support WRD in expanding the capacity of a specialized design wing, including preparation of a guideline for river and flood management measures in Assam. This guideline is expected to accelerate the planning process for riverbank protection in the future and assist the transition from piecemeal work to holistic integrated systematic river stabilization measures.

Erosion prediction model. The model developed under AIFRERMIP will be expanded to incorporate other reaches of the Brahmaputra Main Stem. It is anticipated to conduct annual erosion prediction for the

and riverbank erosion risk management systems in flood-prone areas in Assam, through structural and nonstructural interventions, policy strengthening, and institutional and knowledge bases. The second and final tranche of the MFF was physically completed on 18 October 2020.

<sup>&</sup>lt;sup>1</sup> The survey will include bathymetric surveys, water levels, and water and sediment discharge surveys

Brahmaputra Main Stem and to combine the results with inundation maps as a planning tool for the districts and potential emergency works as well as future State Government investments.

Asset management system. The system developed under AIFRERMIP will be expanded to cover the selected river reaches of the Brahmaputra Main Stem. An operation and maintenance module comparing the actual condition of the assets with their design status will enable to derive annually a risk-based prioritized maintenance program and identify rivers sections that require major strengthening or adaptation works.

Community-based flood risk management (CbFRM) and flood shelters. Drawing on the experience and lessons learned under AlFRERMIP, activities will focus on disaster preparedness of riparian communities as well as population located behind flood embankments (which can breach). In areas not embanked, the construction of flood shelters and disaster-resilient access to them will be investigated further for possible incorporation in the project design.

#### Proposed Subproject Areas

#### (i) Morigaon Subproject

The proposed subproject area is in Morigaon District of Assam, which is southern bank of Brahmaputra River. The proposed antierosion activities for a length of 37.44km will include mainly launching of geo-bags for riverbank protection works.

The proposed project area does not fall under any eco-sensitive zone. Orang National Park is in the other side of the Brahmaputra at Odalguri district with aerial distance of more than 10km. Pobitora Wildlife Sanctuary is located approximately 4km downstream towards the countryside from the end point of the project locations. There is no animal corridor near the project area.

Pokoriya River flows from the southern side of subproject site. The river confluences with the Brahmaputra River approximately 1km downstream from the end point of the subproject's reach.

Rainy season is from the month of June to October. November to May is the active working season for construction.

Table 1. Geocoordinates1 and length of the subproject.

Name of	N 11 0.50		geocoo	Reach		
Division	Name location/Village		From	То	Length (m)	
Morigaon	Chutiagaon	to	26°26'21.04"N	26°16'35.96"N	37,440	
wongaon	Teteligurin(Near Kasasila)		92°20'0.44"E 92° 3'17.85"		37,440	

<sup>&</sup>lt;sup>1</sup> The details are yet to be endorsed by the WRD.



Figure 2. Map (Google Earth) of the subproject site showing the starting and end points at Morigaon Subproject.

#### (ii) Palasbari-Gumi Subproject

With 4 reaches for antierosion works, the Palasbari-Gumi (PGP) proposed subproject area is located at Kamrup District as well. The target reaches under the subproject are approximately 25km from Guwahati. The proposed activities will have a length of 3.09km and include launching of geo-bags as river bank protection works. Vegetation cover exists along the Dakhala reaches which is a highland area in the bank of Brahmaputra River. Rests of the three reaches are located mainly in the sandbar of the Brahmaputra with very minimal vegetation. Human settlements are adjacent in the subproject area towards southern direction. The proposed project site does not fall under any eco-sensitive zone. There is no dedicated animal corridor near the project area.

Table 2. Geocoordinates and length of the subproject area

Name of	Name	Co-o	Reach Length		
Division	location/Village	From	То	(m)	
	Dakhala (Kalitapara)	26°7'3.10"N	26°7'1.08"N	800.00	
		91°30'49.7"E	91°30'24.82"E	800.00	
	Guimara	26°7'2.3"N	26°7'1.9"N	200.00	
PGP		91°28'9.7"E	91°28'13.8E	200.00	
FGF		26°7'17.9"N	26°7'21.5"N	640.00	
		91°27'23.6"E	91°27'8.4"E	040.00	
	Makadhuj to Futuri	26°7'41.6"N	26°7'28.5"N	1450.00	
	iviakaunuj to Futuri	91°26'3.3"E	91°26'43.8"E	1430,00	





11



(c)
Figure 3. Location map of: (a) Dakhala Reach, (b) Guimara Reach and (c) Simina and Makadhuj-Futuri Reaches.

# (iv) Dibrugarh Subproject

For the Dibrugarh Subproject, there are 7 reaches for antierosion works and 1 reach for earthworks with triple shutter reinforced concrete (RCC) sluice gate. The proposed reaches under the are located approximately 25km from Guwahati. The proposed antierosion activities (i.e. 14.88km) will include launching of geo-bags and geo matress for riverbank protection works. The reach for earthworks (with three shutter RCC sluice gate) will cover 1200m of embankments.

Dibru-Saikhowa National Park is 15km upstream of antierosion of Reach-1. The rest of reaches are downstream of the Reach-1, thus, all the reaches under the subprojects does not fall into any core zone of buffer zone of legally protected area. The proposed project site does not fall under any eco-sensitive zone.

Table 4. Geocoordinates and length of the subproject area

Name of		Co-ord	dinate	Reach		
Division	Name location/Village	From To		Length (m)	Remarks	
		Personal	27°31'33.01"N	27°30'54.34"N	2500	0
	Reach-1	95° 0'41.88"E	94°58'43.77"E	3500	Geo-bags	
	Reach-2	27°30'54.34"N	27°30'43.54"N	1500	0	
		94°58'43.74"E	94°57'55.00"E	1500	Geo-bags	
	Pharmatica (	27°30'24.30"N	27°29'32.91"N	3925	Geo Mattress	
	Reach-3	94°57'7.84"E	94°55'6.32"E			
	Desit 4	27°28'48.73"N	27°28'42.67"N	265	Geo Mattress	
Dibrugarh	Reach-4	94°53'34.94"E	94°53'28.25"E	265		
(Guijan to	Reach-5	27°28'28.43"N	27°28'10.00"N	705	Geo-bags	
Mohanghat		94°53'8.96"E	94°52'50.44"E	785		
	Dk C	27°27'47.68"N	27°27'37.74"N	600	Geo-bags	
	Reach-6	94°52'17.05"E	94°51'58.89"E			
	Reach-7	27°23'14.86"N	27°21'9.07"N	4000	Geo-bags	
		94°46'21.85"E	94°45'48.73"E	4300		
		27°30'37.60"N	27°30'26.04"N		Earth Wor	
	Reach-1	94°57'51.68"E	94°57'12.67"E	1200	with Triple Shutter RCC Sluice	



#### (iii) Guwahati West Subproject

With 4 reaches for proposed antierosion works, the subproject area is located at Kamrup District of Assam. In the southern bank of Brahmaputra River, target reaches Guwahati West subproject are located approximately 40km from Guwahati.

For a length of 8.45km, proposed activities will include mainly launching of geo-bags for river bank protection works, All 4 reaches are located mainly in the sandbar of the Brahmaputra River with very minimal vegetation. Human settlements are adjacent to these locations, and towards the southern direction. The proposed subproject area have no eco-sensitive zone nor animal corridor nearby.

Table 3. Geocoordinates and length of the subproject area

Name of	Name Inesting Affiless	geocoo	Reach Length		
Division	Name location/Village	From	То	(m)	
	2	26° 5'55.4"N	26° 5'56.5"N	050	
	Gumi	91°20'26.1"E	91°20'18.7"E	850	
	Borakhat & Achalpara	26° 6'45.31"N	26° 7'40.31"N	3900	
0		91°15'6.97"E	91°12'57.75"E	3900	
Guwahati West	2 33 33	26° 9'15.87"N	26° 9'22.19"N	4400	
	Panikhaity	91°10'25.72"E	91° 9'40.51"E	1100	
	1-1	26° 9'28.28"N	26° 9'59.59"N	2000	
	Lotordia NC	91° 9'10.73"E	91° 7'48.01"E	2600	

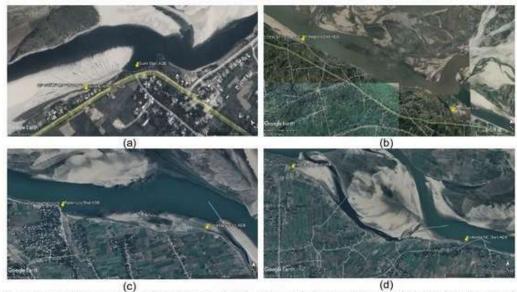


Figure 4. Location maps of: (a) Gumi Reach, (b) Borkhat and Achalpara Reach, (c) Panikhaity Reach and (d) Lotordia NC Reach

14




Figure 5. Location maps of: (a) Reaches 1 and 2, and Earthworks in Reach-1, (b) Reach-3, (c) Reach-4, (d) Reach-5, (e) Reach-6, and (f) Reach-7



Figure 6. Dibru-Saikhowa National Park and Dibrugarh Subproject reaches

# Risk Screening for Environmental Safeguards Assessment during the COVID-19 Pandemic

- This risk screening form must be submitted for projects under preparation and with Management Review Meeting (MRM) or Staff Review Meeting (SRM) planned on or after 1 July 2021.
- If the environment categorization form of the project has already been approved by the Chief Compliance Officer (CCO), project teams must submit only this risk screening form.
   Project teams do not need to resubmit the environment safeguard categorization forms.
- For projects that have not submitted the environment categorization forms to SDCC, project teams must complete this risk screening form and submit it together with the Environment categorization form.

	PROJECT DATA					
Country/Project IND: Climate Resilient Brahmaputra Flood And Erosion Risk Manage Project						
Sector Division:	South Asia Department (SARD) / Environment, Natural Resources and Agriculture Division (SAER)					
	(e-signed 2 December 2022) Olivier Drieu Senior Water Resources Specialist SARD/SAER 2 December 2022					
	(e-signed 2 December 2022)  Brando M. Angeles  Associate Environment Officer  SARD/SAER  2 December 2022					
Endorsed by:	(e-signed 2 December 2022) Mio Oka Director SARD/SAER 2 December 2022					

Table 1: Project COVID-19 Risk Screening for Environmental Safeguards Assessments

	Risk screening questions		No	Not sure	Remarks
1.	Will project preparation be affected by the inability of experts/consultants, to visit the project site because of the pandemic?		4		Flood and River Erosion Management Agency of Assam (FREMAA) staff and its environment specialist (consultant) have no concern on visiting the subproject sites, perform environmental risks screening and collect relevant information for categorizing the project.
2.	Is the project likely to face challenges in achieving meaningful consultations because of the pandemic? If yes, please clarify the types of consultations to be affected and at what stages of environmental safeguards planning and implementation.  Examples: Project consultants are unable to travel to the project site and meet with project stakeholders. Face to face consultations with project affected people cannot be organized due to travel restrictions or social distancing requirements.		*		There is no perceived issue on achieving meaningful consultations in the near future.
3.	CONTRACTOR		✓		Currently, there are no concerns for preparing safeguards assessment. FREMAA and their experts can perform due diligence and environmental assessments during project processing phase.

# Note.

- If the answer is "no" to all three questions, project teams may continue preparing the project following standard methods of due diligence.
- If the answer is "yes" or "not sure" to any of the questions above, the project teams must follow Figure 2 of the <u>Guidance Note on Safequards Compliance during the COVID-19 Pandemic</u> during further steps of project preparation.
- For further detailed guidance, please refer to the <u>Guidance Note on Safeguards Compliance during</u> the <u>COVID-19 Pandemic</u>

## Additional comments from the Project Team (if any)

Currently, there are no perceived challenges on achieving the requirements of ADB SPS 2009. In case of any challenges to achieve SPS 2009 in the near future, FREMAA will utilize adaptive mechanisms to perform public consultations, collection of environmental baseline information, and environmental risks analysis of the project.

# SDSS Comments

No issues identified.

Duncan Lang

Senior Environment Specialist Date: 8 December 2022

Endorsed by:

BKlun

Bruce Dunn Director, SDSS

Date: 8 December 2022

# Appendix 4: National and International Environmental Quality Standards and Guidelines

# NATIONAL ENVIRONMENTAL QUALITY STANDARDS

# **National Ambient Air Quality Standards**

Pollutants	Time- weighted average	Concentration in Ambient Air		
		Industrial, Residential, Rural and Other Areas	Ecologically Sensitive Areas (notified by Central Government)	Methods of Measurement
Particulate	Annual*	60	60	Gravimetric
Matter (size less than 10 μm) or PM <sub>10</sub> μg/m <sub>3</sub>	24 hours**	100	100	<ul><li>Tapered Element Oscillating Microbalances (TOEM)</li><li>Beta attenuation</li></ul>
Particulate	Annual*	40	40	
Matter (size less than 2.5µm) or PM <sub>2.5</sub> µg/m <sub>3</sub>	24 hours**	60	60	<ul><li> Gravimetric</li><li> TOEM</li><li> Beta attenuation</li></ul>
Sulphur Dioxide (SO <sub>2</sub> ) µg/m3	Annual*	50	20	Improved West and Gaeke     Ultraviolet fluorescence
	24 hours**	80	80	
Nitrogen Dioxide (NO <sub>2</sub> ) µg/m <sub>3</sub>	Annual*	40	30	Modified Jacob and Hochheiser (Na-Arsenite)     Chemilumiscence
	24 hours**	80	80	
Carbon Monoxide (CO) (mg/m3)	8 hours**	2	2	Non-Dispersive Infra-Red (NDIR) spectroscopy
Ozone (O <sub>3</sub> ) µg/m <sub>3</sub>	8 hours**	100	100	<ul><li>UV photometric</li><li>Chemiluminescence</li><li>Chemical Method</li></ul>
	1 hour**	180	180	
Lead (Pb) μg/m₃	Annual*	0.5	0.5	Atomic Absorption Spectrophotometry/ Inductively Coupled Plasma (AAS/ICP) method after sampling on EPM 2000 or equivalent filter paper     Energy Dispersive X-ray Fluorescence (ED-XRF) using Teflon filter
	24 hours**	1	1	
	1 hour**	4	4	
Ammonia	Annual*	100	100	Chemiluminescence
(NH3) µg/m₃	24 hours**	400	400	Indophenol Blue Method
Benzene (C6H6) μg/m <sub>3</sub>	Annual*	5	5	<ul> <li>Gas chromatography based continuous analyzer</li> <li>Adsorption and Desorption followed by Gas Chromatography (GC) analysis</li> </ul>

		Concentration	on in Ambient Air	
Pollutants	Time- weighted average	Industrial, Residential, Rural and Other Areas	Ecologically Sensitive Areas (notified by Central Government)	Methods of Measurement
Benzo(a) Pyrene Particulate Phase only ng/m <sub>3</sub>	Annual*	1	1	Solvent Extraction followed by High performance liquid chromatography (HPLC)/ GC analysis
As ng/m₃	Annual*	6	6	AAS/ICP method after sampling on EPM 2000 or equivalent filter paper
Ni ng/m₃	Annual*	20	20	AAS/ICP method after sampling on EPM 2000 or equivalent filter paper

<sup>\*</sup> Annual Arithmetic mean of minimum 104 measurements in a year taken twice a week, 24 hourly at uniform interval.; ng: nano gram

**Note:** Whenever and wherever monitoring results on two consecutive days of monitoring exceed the limits specified above for the respective category, it shall be considered adequate reason to institute regular or monitoring and further investigation.

Source: MoEF&CC Notification dated 16 November 2009

#### Emission Standards for Diesel Engines ≤ 800 kW for DG sets (2014)

Power Category	Emission limits (g/kW-hr)			Smoke Limit (Light absorption
Power Category	СО	NOx + HC	PM	coefficient, m-1)
P ≤ 19 kW	≤ 3.5	≤ 7.5	≤ 0.3	0.7
More than 19 kW up to 75 kW	≤ 3.5	≤ 4.7	≤ 0.3	0.7
More than 75 kW up to 800 kW	≤ 3.5	≤ 4.0	≤ 0.2	0.7

#### Notes:

- 1. The abbreviations used in the Table shall mean as under: NOx Oxides of Nitrogen; HC Hydrocarbon; CO Carbon Monoxide; and PM Particulate Matter.
- 2. Smoke shall not exceed above value throughout the operating load points of the test cycle.
- 3. The testing shall be done as per D2 5 mode cycle of ISO: 8178- Part 4.
- 4. The above-mentioned emission limits shall be applicable for Type Approval and Conformity of Production (COP) carried out by authorised agencies.
- 5. Every manufacturer, importer or, assembler (hereinafter referred to as manufacturer) of the diesel engine (hereinafter referred to as 'engine') for genset application manufactured or imported into India or, diesel genset (hereinafter referred to as 'product'), assembled or imported into India shall obtain Type Approval and comply with COP of their product(s) for the emission limits which shall be valid for the next COP year or, the date of implementation of the revised norms specified above, whichever earlier. Explanation The term 'COP year' means the period from 1 April to 31 March.
- 6. Stack height (in metres), for genset shall be governed as per Central Pollution Control Board (CPCB) guidelines

Source: MoEF&CC Notification dated 11th December 2013, g/kW-hr: gram per kilowatt hour

<sup>\*\* 24</sup> hourly or 8 hourly or 1 hourly monitored values, as applicable, shall be compiled with 98% of the time in a year. 2% of the time, they may exceed the limits but not on two consecutive days of monitoring.

#### **Noise Standards**

#### **National Ambient Noise Quality Standards**

Catagory of Area/Zone	Limits in dB(A) Leq		
Category of Area/Zone	Day Time	Night-time	
Industrial area	75	70	
Commercial area	65	55	
Residential area	55	45	
Silence Zone	50	40	

**Note:** (1) Day time shall mean from 6.00 a.m. to 10.00 p.m. (2) Nighttime shall mean from 10.00 p.m. to 6.00 a.m. (3) Silence zone is an area comprising not less than 100 metres around hospitals, educational institutions, courts, religious places or any other area which is declared as such by the competent authority (4) Mixed categories of areas may be declared as one of the four above mentioned categories by the competent authority.

**Source:** Gazette of India, vide S.O. 123(E), dated 14.2.2000 and subsequently amended by the Noise Pollution (Regulation and Control) (Amendment) Rules, 2000 vide S.O. 1046(E), dated 22.11.2000 and by the Noise Pollution (Regulation and Control) (Amendment) Rules, 2002 vide S.O. 1088(E), dated 11.10.2002, under the Environment (Protection) Act, 1986.

#### **National Occupational Noise**

Occupational permissible exposure limit is permitted to 90 dB(A) for 8 hours/day and shall not be exposed to a noise level exceeding 115 dB(A) at any time. The permissible levels for noise exposure for work zone areas have been prescribed under the Model Rules of the Factories Act,1948:

Peak sound pressure level in dB	Permitted number of impulses or impacts/day
140	100
135	315
130	1000
125	3160
120	10000

**Notes:** No exposure in excess of 140 dB peak sound pressure level is permitted. For any peak sound pressure level falling in between any figure and the next higher or lower figure as indicated in column 1, the permitted number of impulses or impacts per day is to be determined by extrapolation on a proportionate basis.

Source: https://moef.gov.in/wp-content/uploads/2017/06/moef\_gov\_in\_citizen\_specinfo\_noise\_html.pdf

Total time of exposure to sound pressure level (continuous or a number in dB(A) of short-term exposures) per day, in hours	Sound pressure level in dB(A)
8	90
6	92
4	95
3	97
2	100
1.5	102
1	105
0.5	107
0.25	110

**Notes:** No exposure in excess of 115 dB(A) is to be permitted. For any period of exposure falling in between any figure and the next higher or lower figure as indicated in column 1, the permissible sound pressure level is to be determined by extrapolation on a proportionate basis.

Source: https://moef.gov.in/wp-content/uploads/2017/06/moef\_gov\_in\_citizen\_specinfo\_noise\_html.pdf

#### National Ambient Noise Quality Standards for DG sets

Category	Limits in dB(A) Leq
Diesel generator sets (up to 1000 KVA) manufactured on or after the	75
1 January 2005 at 1 meter from the enclosure surface	. 0

**Source:** Noise Limit for Generator Sets run with Diesel were notified by Environment (Protection) second Amendment Rules vide GSR 371(E), dated 17 May 2002 at serial no.94 and its amendments vide GSR No 520(E) dated 1 July 2003; GSR 448(E), dated 12 July 2004; GSR 315(E) dated 16 May 2005; GSR 464(E) dated 7 August 2006; GSR 566(E) dated 29 August 2007 and GSR 752(E) dated 24 October 2008; G.S.R. 215 (E), dated 15 March, 2011 under the Environment (Protection) Act, 1986

#### **Water Quality Standards**

#### **Surface Water Quality Standard**

SI. No.	Designated Best Use	Class of Water	Criteria
1	Drinking Water source (with conventional treatment)	А	<ul> <li>Total Coliform MPN/100 ml shall be 50 or less</li> <li>pH between 6.5 to 8.5</li> <li>Dissolved Oxygen 6 mg/l or more</li> <li>Biochemical Oxygen demand (BOD) 5 days 20°C 2 mg/l or less</li> </ul>
2	Outdoor bathing (organised)	В	<ul> <li>Total Coliform MPN/100 ml shall be 500 or less</li> <li>pH between 6.5 to 8.5</li> <li>Dissolved Oxygen 5 mg/l or more</li> <li>Biochemical Oxygen demand (BOD) 5 days 20°C 3 mg/l or less</li> </ul>
3	Drinking Water source (without conventional treatment)	С	<ul> <li>Total Coliform MPN/100 ml shall be 5000 or less</li> <li>pH between 6 to 9</li> <li>Dissolved Oxygen 4 mg/l or more</li> <li>Biochemical Oxygen demand (BOD) 5 days 20°C 3 mg/1 or less</li> </ul>
4	Propagation of Wildlife	D	<ul> <li>pH between 6.5 to 8.5 for fisheries</li> <li>Dissolved Oxygen 4 mg/l or more</li> <li>Free Ammonia (N) 1.2 mg/l or less</li> </ul>
5	Irrigation, Industrial Cooling, Controlled Waste	E	<ul> <li>pH between 6.0 to 8.5</li> <li>Electrical Conductivity at 25°C µmhos/cm Max. 2250</li> <li>Sodium absorption rations Max. 26</li> <li>Boron, Max.2 mg/l</li> </ul>

**Source:** CPCB (1999). Bio mapping of rivers, Parivesh New Letter, 5 (iv), Central Pollution Control Board, Delhi, PP.20.

#### General Standards for Discharge of Environmental Pollutants: Effluents<sup>57</sup>

SI. No.	Parameter	Inland surface water	Public sewers	Land for irrigation	Marine/coastal areas
1	Colour and odour	All efforts should be made to remove colour and unpleasant odour as far as practicable		All efforts should be made to remove colour and unpleasant odour as far as practicable	All efforts should be made to remove colour and unpleasant odour as far as practicable
2	Suspended solids mg/l, max.	100	600	200	(a) For process wastewater (b) For cooling water effluent 10 per cent above total suspended matter of influent.
3	Particle size of suspended solids	Shall pass 850 micron IS Sieve	-	-	(a) Floatable solids, solids max. 3 mm (b) Settleable solids, max 856 microns
4	pH value	5.5 to 9.0	5.5 to 9.0	5.5 to 9.0	5.5 to 9.0
5	Temperature	shall not exceed 5oC above the receiving water temperature	-	-	shall not exceed 5oC above the receiving water temperature
6	Oil and grease, mg/l max,	10	20	10	20
7	Total residual chlorine, mg/l max	1.0	-	-	1.0
8	Ammoniacal nitrogen (N),mg/l, max.	50	50	-	50
9	Total kjeldahl nitrogen (N) ;mg/l, max. mg/l, max.	100	-	-	100
10	Free ammonia (NH3), mg/l, max.	5.0	-	-	5.0
11	Biochemical oxygen demand (3 days at 27oC), mg/l, max.	30	350	100	100
12	Chemical oxygen demand, mg/l, max.	250	-	-	250
13	Arsenic(As).	0.2	0.2	0.2	0.2

<sup>&</sup>lt;sup>57</sup> These standards shall be applicable for industries, operations or processes other than those industries, operations or process for which standards have been specified in Schedule of the Environment Protection Rules, 1989.

SI. No.	Parameter	Inland surface water	Public sewers	Land for irrigation	Marine/coastal areas
14	Mercury (Hg), mg/l, max.	0.01	0.01	-	0.01
15	Lead (Pb) mg/l, max	0.1	1.0	-	2.0
16	Cadmium (Cd) mg/l, max	2.0	1.0	-	2.0
17	Hexavalent chromium (Cr + 6),mg/l, max.	0.1	2.0	-	1.0
18	Total chromium (Cr) mg/l, max.	2.0	2.0	-	2.0
19	Copper (Cu) mg/l, max.	3.0	3.0	-	3.0
20	Zinc (Zn) mg/l, max.	5.0	15	-	15
21	Selenium (Se)	0.05	0.05	-	0.05
22	Nickel (Ni) mg/l, max.	3.0	3.0	-	5.0
23	Cyanide (CN) mg/l, max.	0.2	2.0	0.2	0.2
24	Fluoride (F) mg/l, max.	2.0	15	-	15
25	Dissolved phosphates (P),mg/l, max.	5.0	-	-	-
26	Sulphide (S) mg/l, max.	2.0	-	-	5.0
27	Phenolic compounds (C6H50H)mg/l, max.	1.0	5.0	-	5.0
28	Radioactive materials: (a) Alpha emitters micro curie mg/l, max.	10-7	10-7	10-8	10-7
	(b)Beta emitters micro curie mg/l	10-6	10-6	10-7	10-6
29	Bio-assay test	90% survival of fish after 96 hours in 100% effluent	90% survival of fish after 96 hours in 100% effluent	90% survival of fish after 96 hours in 100% effluent	90% survival of fish after 96 hours in 100% effluent
30	Manganese	2 mg/l	2 mg/l	-	2 mg/l
31	Iron (Fe)	3mg/l	3mg/l	-	3mg/l
32	Vanadium (V)	0.2mg/l	0.2mg/l	-	0.2mg/l
33	Nitrate Nitrogen	10 mg/l	-	-	20 mg/l

#### Notes:

Annexure 1: the state boards shall follow the following guidelines in enforcing the standards specified under

#### Schedule IV:

The wastewater and gases are to be treated with the best available technology (BAT) in order to achieve the prescribed standards.

The industries need to be encouraged for recycling and reuse of waste materials as far as practicable in order to minimize the discharge of wastes into the environment.

The industries are to be encouraged for recovery of biogas, energy and reusable materials.

While permitting the discharge of effluents and emissions into the environment, State Boards have to take into account the assimilative capacities of the receiving bodies, especially water bodies so that quality of the intended use of the receiving waters is not affected. Where such quality is likely to be affected, discharges should not be allowed into water bodies.

The central and state boards shall put emphasis on the implementation of clean technologies by the industries in order to increase fuel efficiency and reduce the generation of environmental pollutants.

All efforts should be made to remove color and unpleasant odour as far as practicable.

The standards mentioned in this Schedule shall also apply to all other effluents discharged such as mining, and mineral processing activities and sewage.

The limit given for the total concentration of mercury in the final effluent of caustic soda industry, is for the combined effluent from (a) cell house; (b) brine plant; (c) chlorine handling; (d) hydrogen handling; and (e) hydrochloric acid plant.

All effluents discharged including from the industries such as cotton textile, composite woollen mills, synthetic rubber, small pulp & paper, natural rubber, petrochemicals, tanneries, paint, dyes, slaughterhouses, food & fruit processing and dairy industries into surface waters shall conform to the BOD limit specified above, namely, 30 mg/l. For discharge of an effluent having a BOD more than 30 mg/l, the standards shall conform to those given above for other receiving bodies, namely, sewers, coastal waters and land for irrigation.

Bioassay shall be made compulsory for all the industries, where toxic and nonbiodegradable chemicals are involved.

In case of fertilizer industry, the limits in respect of chromium and fluoride shall be complied with at the outlet of chromium and fluoride removal units respectively.

In case of pesticides.

- a. The limits should be complied with at the end of the treatment plant before dilution.
- b. Bio-assay test should be carried out with the available species of fish in the receiving water, the COD limits to be specified in the consent conditions should be correlated with the BOD limits.
- c. In case metabolites and isomers of the pesticides in the given list are found in significant concentrations, standards should be prescribed for these also in the same concentration as the individual pesticides.
- d. Industries are required to analyze pesticides in wastewater by advanced analytical methods such as GLC/HPLC.

The chemical oxygen demand (COD) concentration in a treated effluent, if observed to be persistently greater than 250 mg/l before disposal to any receiving body (public sewer, land for irrigation, inland surface water and marine coastal areas), such industrial units are required to identify chemicals causing the same. In case these are found to be toxic as defined in the Schedule-I of the Hazardous Rules, 1989, the state boards in such cases shall direct the industries to install tertiary treatment stipulating time limit.

Standards specified in Part A of Schedule VI for discharge of effluents into the public sewer shall be applicable only if such sewer leads to a secondary treatment including biological treatment system otherwise the discharge into sewers shall be treated as discharge into inland surface waters.

**Source:** GSR 801 (E), EPA, 1986, dated 31 December 1993

#### **Drinking Water Specifications: IS 10500:2012**

SI. No	Substance/Characteristi cs	Requiremen t (acceptable limit)	Undesirable effect outside the desirable limit	Permissibl e limit in the absence of alternate source	Method s of Test (ref. To IS)	Remarks			
	Essential Characteristics								
1	Colour, Hazen Units, Max.	5	Above 5, consumer acceptance decreases	15	IS 3025 (Part 4)	Extended to 15 only if toxic substances, in absence of alternate sources.			
2	Odour	Agreeable	-	Agreeable	IS 3025 (Part 5)	A test cold and when heated. Test at several dilution			
3	Taste	Agreeable	-	Agreeable	IS 3025 (Part 7 & 8)	Test to be conducted only after safety has been established			
4	Turbidity NTU, Max.	1	Above 5, consumer acceptance decreases	5	3025 (Part 10): 1984				
5	pH value	6.5 to 8.5	Beyond this range the water will not affect the mucous membrane and/or water supply system	No relaxation	IS 3025 (Part 11)				
6	Total hardness (CaCO3) mg/1, Max.	300	Encrustation in water supply structures an adverse effect on domestic use	600	IS 3025 (Part 21)				
7	Iron (Fe) mg/l Max.	0.3	Beyond this limit taste/appearance are affected has adverse effect on domestic uses and water supply structures and promotes iron bacteria	No relaxation	IS 3025 (Part 53)	Total concentratio n of manganese (Mn) and iron (as Fe) shall not exceed 0.3 mg/l			
8	Chlorides (CI) mg/1 Max.	250	Beyond this limit, taste corrosion and palatability are affected	1000	IS 3025 (Part 32)				
9	Residual, free chloride, mg/1 Min.	0.2		1	IS 3025 (Part 26)	To be applicable only when water is chlorinated. Tested at			

SI. No	Substance/Characteristi cs	Requiremen t (acceptable limit)	Undesirable effect outside the desirable limit	Permissibl e limit in the absence of alternate source	Method s of Test (ref. To IS)	Remarks
						consumer end. When protection against viral infection is required, it should be Min. 0.5 mg/1
		Desira	ble characteristics			
1	Dissolved solids mg/1 Max.	500	Beyond the palatability decreases and may cause gastrointestinal irritation	2000	IS 3025 (Part 16)	
2	Calcium (Ca) mg/1 Max.	75	Encrustation in water supply structure and adverse effects on domestic use	200	IS 3025 (Part 40)	
3	Magnesium (Mg) mg/1, Max.	30	Encrustation in water supply structure and adverse effects on domestic use	100	IS 3025 (Part 46)	
4	Copper (Cu) mg/1 Max.	0.05	Beyond taste, discoloration of pipes, fitting and utensils will be caused beyond this	1.5	IS 3025 (Part 42)	
5	Manganese (Mn) mg/1, Max.	0.1	Beyond this limit taste/appearance are affected, has adverse effect on domestic uses and water supply structures.	0.3	IS 3025 (Part 59)	
6	Sulphate (SO4), mg/1, Max.	200	Beyond this causes gastro-intestinal irritation when magnesium or sodium are present	400	IS 3025 (Part 24)	May be extended up to 400 provided (Mg) does not exceed 30
7	Nitrate (NO3) mg/l, Max.	45	Beyond this methaemoglobinemi a take place	No relaxation	IS 3025 (Part 34)	To be tested when pollution is suspected
8	Fluoride (F) mg/1, Max.	1.0	Fluoride may be kept as low as possible. High fluoride may cause fluorosis	1.5	IS 3025 (Part 60)	To be tested when pollution is suspected

SI. No	Substance/Characteristi cs	Requiremen t (acceptable limit)	Undesirable effect outside the desirable limit	Permissibl e limit in the absence of alternate source	Method s of Test (ref. To IS)	Remarks
9	Phenolic compounds (C6H5OH) mg/1, Max.	0.001	Beyond this it may cause objectionable taste and odour	0.002	IS 3025 (Part 43)	To be tested when pollution is suspected
10	Mercury (Hg) mg/1, Max.	0.001	Beyond this the water becomes toxic	No relaxation	IS 3025 (Part 48)	To be tested when pollution is suspected
11	Cadmium (cd), mg/1, Max.	0.003	Beyond this the water becomes toxic	No relaxation	IS 3025 (Part 41)	To be tested when pollution is suspected
12	Selenium, (Se). mg/l, Max.	0.01	Beyond this the water becomes toxic	No relaxation	IS 3025 (Part 56)	To be tested when pollution is suspected
13	Arsenic (As) mg/1, Max.	0.01	Beyond this the water becomes toxic	0.05	IS 3025 (Part 37)	To be tested when pollution is suspected
14	Cyanide (CN) mg/1, Max.	0.05	Beyond this the water becomes toxic	No relaxation	IS 3025 (Part 27)	To be tested when pollution is suspected
15	Lead (Pb), mg/1, Max.	0.01	Beyond this the water becomes toxic	No relaxation	IS 3025 (Part 47)	To be tested when pollution is suspected
16	Zinc (Zn) mg/1, Max.	5	Beyond this limit it can cause astringent taste and an opalescence taste and an opalescence in water	15	IS 3025 (Part 49)	To be tested when pollution is suspected
17	Anionic detergents (MBAS) mg/1, Max.	0.2	Beyond this it can cause a light froth in water	1	Annex K of IS 13428	To be tested when pollution is suspected
18	Chromium (Cr6+) mg/1, Max.	0.05	May be carcinogenic above this limit	No relaxation	IS 3025 (Part 52)	To be tested when pollution is suspected
19	Poly nuclear aromatic hydra carbons (PAH) mg/1, Max.	0.0001	May be carcinogenic above this limit	No relaxation	APHA 6440	-
20	Mineral oil mg/1, Max.	0.5	Beyond this limit undesirable taste and odour after chlorination take place.	0.03	IS 3025 (Part 39)	-
21	Pesticides mg/1, Max.	-	Toxic	-	-	-

SI. No	Substance/Characteristi cs	Requiremen t (acceptable limit)	Undesirable effect outside the desirable limit	Permissibl e limit in the absence of alternate source	Method s of Test (ref. To IS)	Remarks
22	Radioactive material	-	-	-	IS 14194	-
23	Alpha emitters bq/1, Max.	0.1	-	No Relaxation	-	-
24	Beta emitter pci/1, Max.	1.0	-	No Relaxation	-	-
25	Total alkalinity (CaCO3), mg/l, max	200	Beyond this limit taste becomes unpleasant	600	IS 3025 (Part 23)	-
26	Aluminium (Al) mg/1, Max.	0.03	Cumulate effect is reported to cause dementia	0.2	IS 3025 (Part 55)	-
27	Boron mg/1, Max.	0.5	-	1.0	IS 3025 (Part 57)	-

Source: Indian Standard Drinking Water Specification – IS 10500:2012

## INTERNATIONAL (WB/IFC- EHS GUIDELINE) ENVIRONMENTAL QUALITY STANDARDS<sup>58</sup> WHO Ambient Air Quality Guidelines

	Averaging Period	Guideline value in mg/m3
Sulfur dioxide (SO <sub>2</sub> )	24-hour	125 (Interim target-1) 50 (Interim target-2)
	10 minutes	20 (guideline) 500 (guideline)
Nitrogen dioxide (NO <sub>2</sub> )	1-year 1-hour	40 (guideline) 200 (guideline)
Door Add Marker DM	1-year	70 (Interim target-1) 50 (Interim target-2) 30 (Interim target-3) 20 (guideline)
Particulate Matter PM <sub>10</sub>	24-hour	150 (Interim target-1) 100 (Interim target-2) 75 (Interim target-3) 50 (guideline)
Particulate Matter PM2 5	1-year	35 (Interim target-1) 25 (Interim target-2) 15 (Interim target-3) 10 (guideline)
r articulate iviatier r ivi2.5	24-hour	75 (Interim target-1) 50 (Interim target-2) 37.5 (Interim target-3) 25 (guideline)
Ozone	8-hour daily maximum	160 (Interim target-1) 100 (guideline)

#### Source:

 $\underline{https://www.ifc.org/wps/wcm/connect/topics\_ext\_content/ifc\_external\_corporate\_site/sustainability-at-ifc/policies-standards/ehs-guidelines$ 

#### **Ambient Noise Level Guidelines**

Pagantar	One Hour LAeq (dBA)				
Receptor	Daytime 07:00 - 22:00	Nighttime 22:00 - 07:00			
Residential; institutional; educational59	55	45			
Industrial; commercial	70	70			

Source: Guidelines for Community Noise, World Health Organization (WHO), 1999.

<sup>58</sup> <a href="https://www.ifc.org/wps/wcm/connect/topics\_ext\_content/ifc\_external\_corporate\_site/sustainability-at-ifc/policies-standards/ehs-guidelines">https://www.ifc.org/wps/wcm/connect/topics\_ext\_content/ifc\_external\_corporate\_site/sustainability-at-ifc/policies-standards/ehs-guidelines</a>

<sup>&</sup>lt;sup>59</sup> For acceptable indoor noise levels for residential, institutional, and educational settings refer to WHO (1999).

#### **Noise Limits for Various Working Environments**

Location/activity	Equivalent level LAeq,8h	Maximum LAmax, fast
Heavy Industry (no demand for oral communication)	85 dB(A)	110 dB(A)
Light industry (decreasing demand for oral communication)	50-65 dB(A)	110 dB(A)
Open offices, control rooms, service counters or similar	45-50 dB(A)	-
Individual offices (no disturbing noise)	40-45 dB(A)	-
Classrooms, lecture halls	35-40 dB(A)	-
Hospitals	30-35 dB(A)	40 dB(A)

Source: Guidelines for Community Noise, World Health Organization (WHO), 1999

#### **Water Quality**

Indicative Values for Treated Sanitary Sewage Discharges

Pollutants	Units	Guideline Value
рН	рН	6 – 9
BOD mg/l 30	mg/l	30
COD mg/l 125	mg/l	125
Total nitrogen mg/l 10	mg/l	10
Total phosphorus mg/l 2	mg/l	2
Oil and grease	mg/l	10
Total suspended solids	mg/l	50
Total coliform bacteria	MPN/100 ml	400

MPN = Most Probable Number

**Source:** https://www.ifc.org/wps/wcm/connect/3d9a54ae-c44c-488d-9851-afeb368cb9f9/1-3%2BWastewater%2Band%2BAmbient%2BWater%2BQuality.pdf?MOD=AJPERES&CVID=Is4Xbfn

## Appendix 5: WRD guidelines for Locating, Operating and Rehabilitating Borrow Pits Near the Embankment

Follow the WRD guidelines for locating borrow pits near the embankment. All efforts shall be made to avoid or minimize tree loss due to borrowing. The trucks shall be covered while transporting the earth.

While borrowing the earth top soil shall be preserved. The borrow pits shall be rehabilitated after borrowing the earth. The WRD guidelines for rehabilitation of the pits shall be strictly followed. The Indian Road Congress (IRC):10-1961 guideline will govern the selection of borrow pits. In all cases good engineering and construction practices shall be followed. The construction contractor shall submit in advance the borrow area identification details along with borrow area rehabilitation plan.

WRD Guidelines with respect to borrow area location and rehabilitation:

- (i) For high embankments no excavation shall be done within 45 m of the riverside toe of the embankment. From 45 m to 60 m the borrow pits must not be more than 1.8 m deep and from 60 m to 90 m not more than 2.4 m deep and beyond 90 m they can be of 3 m depth.
- (ii) If earth is to be taken from land-side of the embankment, no borrow pits shall be excavated within 24 m of the land-side toe of the embankment. The depth of excavation in 24 m to 36 m shall not be more than 0.6 m. For low embankments the borrow pits on the riverside and on the land-side shall not be located at less than 24 m from the toe.
- (iii) For low embankments the borrow pits on the river-side and on the land-side shall not be located at less than 24 m from the toe.
- (iv) The borrow pits shall be staggered and on undisturbed ground 6 m wide left at regular intervals to prevent the velocity of flow through the river-side borrow pits. The staggering will also help in inducing silting and filling up of these borrow pits.
- (v) On the country-side the waterlogged areas (bandhis) shall be cut and interconnected to permit ordinary drainage. These shall be connected to the nearest drainage channel so as to carry away the drainage water.
- (vi) The borrow areas selected for taking earth shall be cleared of all trees, shrubs, grass and vegetation mounds.
- (vii) No borrow pits shall be made on roads, village tracks, graveyards, canals or embankments.

#### **Appendix 6: IBAT Analysis**



#### Integrated Biodiversity Assessment Tool

# PROXIMITY REPORT MORIGAON (B)

Country: India

Location: [26.4, 92.2]

Date of analysis: 14 April 2023 (GMT)

Size of site: 403 km<sup>2</sup>

Buffers applied: 1 km | 5 km | 10 km

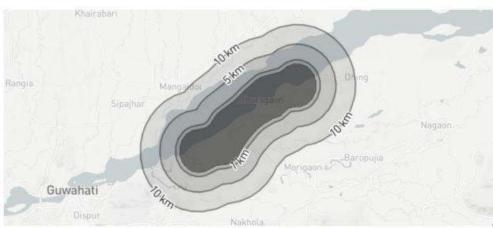
IUCN Red List Biomes: Freshwater, Terrestrial

Generated by: Arijit Choudhury

Organisation: ADB

#### Overlaps with:





Displaying project location and buffers: 1 km, 5 km, 10 km











Morigaon (B) | Page 1 of 13



#### About this report

This report presents the results of [5840-42046] proximity analysis to identify the biodiversity features and species which are located within the following buffers: 1 km, 5 km, 10 km.

This report is one part of a package generated by IBAT on 14 April 2023 (GMT) that includes full list of all species, protected areas, Key Biodiversity Areas in CSV format, maps showing the area of interest in relation to these features, and a 'How to read IBAT reports' document.

WARNING: IBAT aims to provide the most up-to-date and accurate information available at the time of analysis. There is however a possibility of incomplete, incorrect or out-of-date information. All findings in this report must be supported by further desktop review, consultation with experts and/or on-the-ground field assessment. Please consult IBAT for any additional disclaimers or recommendations applicable to the information used to generate this report.

Please note, sensitive species data are currently not included in IBAT reports in line with the <u>Sensitive Data Access</u>
<u>Restrictions Policy for the IUCN Red List</u>. This relates to sensitive Threatened species and KBAs triggered by sensitive species.

#### Data used to generate this report

- UNEP-WCMC and IUCN, 2023. Protected Planet: The World Database on Protected Areas (WDPA)[On-line], Cambridge, UK: UNEP-WCMC and IUCN. Available at: www.protectedplanet.net - April 2023.
- BirdLife International (on behalf of the KBA Partnership), 2023. Key Biodiversity Areas April 2023.
- IUCN, 2022. IUCN Red List of Threatened Species December 2022.
- IUCN. The IUCN Red List of Threatened Species. Version 2019-3. (2019). https://www.iucnredlist.org
- · IUCN. Threats Classification Scheme (Version 3.2). (2019)
- Strassburg, B.B.N., Iribarrem, A., Beyer, H.L. et al. Global priority areas for ecosystem restoration. Nature 586, 724–729 (2020). https://doi.org/10.1038/s41586-020-2784-9











Morigaon (B) | Page 2 of 13



#### **Protected Areas**

The following protected areas are found within 1 km, 5 km, 10 km of the area of interest. For further details please refer to the associated csy file in the report folder.

No protected areas within buffer distance

#### **Key Biodiversity Areas**

The following key biodiversity areas are found within 1 km, 5 km, 10 km of the area of interest. For further details please refer to the associated csv file in the report folder.

Area name	Distance
Pabitora Wildlife Sanctuary	1 km
Orang National Park	5 km
Amchang Hills	10 km

#### **IUCN Red List of Threatened Species**

The following threatened species are potentially found within 50km of the area of interest.

For the full IUCN Red List please refer to the associated csv in the report folder.

Species Name	Common Name	Taxonomic Group	IUCN Category	Population Trend	Biome
Nilssonia nigricans	Black Softshell Turtle	REPTILIA	CR	Decreasing	Terrestrial, Freshwater
Pangshura sylhetensis	Assam Roofed Turtle	REPTILIA	CR	Decreasing	Terrestrial, Freshwater
Batagur dhongoka	Three-striped Roofed Turtle	REPTILIA	CR	Decreasing	Terrestrial, Freshwater











Morigaon (B) | Page 3 of 13



Species Name	Common Name	Taxonomic Group	IUCN Category	Population Trend	Biome
Aythya baeri	Baer's Pochard	AVES	CR	Decreasing	Freshwater
Ardea insignis	White-bellied Heron	AVES	CR	Decreasing	Terrestrial, Freshwater
Emberiza aureola	Yellow- breasted Bunting	AVES	CR	Decreasing	Terrestrial, Freshwater
Indotestudo elongata	Elongated Tortoise	REPTILIA	CR	Decreasing	Terrestrial
Manis pentadactyla	Chinese Pangolin	MAMMALIA	CR	Decreasing	Terrestrial
Manouria emys	Asian Giant Tortoise	REPTILIA	CR	Decreasing	Terrestrial
Houbaropsis bengalensis	Bengal Florican	AVES	CR	Decreasing	Terrestrial
Gyps bengalensis	White-rumped Vulture	AVES	CR	Decreasing	Terrestrial
Sarcogyps calvus	Red-headed Vulture	AVES	CR	Decreasing	Terrestrial
Gyps tenuirostris	Slender-billed Vulture	AVES	CR	Decreasing	Terrestrial
Nardostachys jatamansi	Indian Nard	MAGNOLIOPSIDA	CR	Decreasing	Terrestrial
Bubalus amee	Wild Water Buffalo	MAMMALIA	EN	Decreasing	Terrestrial, Freshwater
Cuora amboinensis	Southeast Asian Box Turtle	REPTILIA	EN	Decreasing	Terrestrial, Freshwater











Morigaon (B) | Page 4 of 13



Species Name	Common Name	Taxonomic Group	IUCN Category	Population Trend	Biome
Geoclemys hamiltonii	Spotted Pond Turtle	REPTILIA	EN	Decreasing	Terrestrial, Freshwate
Hardella thurjii	Crowned River Turtle	REPTILIA	EN	Decreasing	Terrestrial, Freshwate
Morenia petersi	Indian Eyed Turtle	REPTILIA	EN	Decreasing	Terrestrial, Freshwate
Nilssonia gangetica	Indian Softshell Turtle	REPTILIA	EN	Decreasing	Terrestrial, Freshwate
Nilssonia hurum	Indian Peacock Softshell Turtle	REPTILIA	EN	Decreasing	Terrestrial, Freshwate
Platanista gangetica	Ganges River Dolphin	MAMMALIA	EN	Decreasing	Freshwate
Axis porcinus	Hog Deer	MAMMALIA	EN	Decreasing	Terrestrial Freshwate
Cuora mouhotii	Keeled Box Turtle	REPTILIA	EN	Decreasing	Terrestrial Freshwate
Pillaia indica		ACTINOPTERYGII	EN	Unknown	Freshwate
Perdicula manipurensis	Manipur Bush- quail	AVES	EN	Decreasing	Terrestrial Freshwate
Asarcomis scutulata	White-winged Duck	AVES	EN	Decreasing	Terrestrial Freshwate
Rynchops albicollis	Indian Skimmer	AVES	EN	Decreasing	Terrestrial Freshwate
Stema acuticauda	Black-bellied Tern	AVES	EN	Decreasing	Terrestrial Freshwate











Morigaon (B) | Page 5 of 13

### BAT

Species Name	Common Name	Taxonomic Group	IUCN Category	Population Trend	Biome
Haliaeetus leucoryphus	Pallas's Fish- eagle	AVES	EN	Decreasing	Terrestrial Freshwate
Leptoptilos dubius	Greater Adjutant	AVES	EN	Decreasing	Terrestrial Freshwate
Laticilla cinerascens	Swamp Grass-babbler	AVES	EN	Decreasing	Terrestrial Freshwate
Tor putitora		ACTINOPTERYGII	EN	Decreasing	Freshwate
Ailurus fulgens	Red Panda	MAMMALIA	EN	Decreasing	Terrestrial
Bhutanitis Iudlowi	Ludlow's Bhutan Glory	INSECTA	EN	Unknown	Terrestrial
Caprolagus hispidus	Hispid Hare	MAMMALIA	EN	Decreasing	Terrestrial
Cuon alpinus	Dhole	MAMMALIA	EN	Decreasing	Terrestrial
Elephas maximus	Asian Elephant	MAMMALIA	EN	Decreasing	Terrestrial
Manis crassicaudata	Indian Pangolin	MAMMALIA	EN	Decreasing	Terrestrial
Melanochelys tricarinata	Tricarinate Hill Turtle	REPTILIA	EN	Decreasing	Terrestrial
Panthera tigris	Tiger	MAMMALIA	EN	Decreasing	Terrestrial
Varanus flavescens	Yellow Monitor	REPTILIA	EN	Decreasing	Terrestrial
Nycticebus bengalensis	Bengal Slow Loris	MAMMALIA	EN	Decreasing	Terrestrial











Morigaon (B) | Page 6 of 13



Species Name	Common Name	Taxonomic Group	IUCN Category	Population Trend	Biome
Trachypithecus pileatus ssp. tenebricus	Tenebrous Capped Langur	MAMMALIA	EN	Decreasing	Terrestrial
Hoolock hoolock	Western Hoolock Gibbon	MAMMALIA	EN	Decreasing	Terrestrial
Trillium tschonoskii	Tschonoskii's Wakerobin	LILIOPSIDA	EN	Decreasing	Terrestrial
Aquila nipalensis	Steppe Eagle	AVES	EN	Decreasing	Terrestria
Ploceus megarhynchus	Finn's Weaver	AVES	EN	Decreasing	Terrestrial
Trachypithecus pileatus ssp. pileatus	Blond-bellied Langur	MAMMALIA	EN	Decreasing	Terrestria
Crocodylus palustris	Mugger	REPTILIA	VU	Stable	Terrestria Freshwate
Lutrogale perspicillata	Smooth- coated Otter	MAMMALIA	VU	Decreasing	Terrestria Marine, Freshwati
Prionailurus viverrinus	Fishing Cat	MAMMALIA	VU	Decreasing	Terrestria Freshwat
Rhinoceros unicomis	Greater One- horned Rhino	MAMMALIA	VU	Increasing	Terrestria Freshwate
Aonyx cinereus	Asian Small- clawed Otter	MAMMALIA	VU	Decreasing	Terrestria Marine, Freshwate
Pangshura tecta	Indian Roofed Turtle	REPTILIA	VU	Decreasing	Terrestria Freshwat











Morigaon (B) | Page 7 of 13



Species Name	Common Name	Taxonomic Group	IUCN Category	Population Trend	Biome
Liotelphusa quadrata		MALACOSTRACA	VU	Unknown	Freshwater
Physoschistura elongata		ACTINOPTERYGII	VU	Unknown	Freshwater
Wallago attu		ACTINOPTERYGII	Vu	Decreasing	Freshwater
Devario assamensis		ACTINOPTERYGII	VU	Unknown	Freshwater
Schistura reticulofasciata		ACTINOPTERYGII	γu	Unknown	Freshwater
Ortygomis gularis	Swamp Francolin	AVES	VU	Decreasing	Terrestrial, Freshwater
Aythya ferina	Common Pochard	AVES	VU	Decreasing	Terrestrial, Marine, Freshwater
Halcyon pileata	Black-capped Kingfisher	AVES	VU	Decreasing	Terrestrial, Marine, Freshwater
Grus antigone	Sarus Crane	AVES	VU	Decreasing	Terrestrial, Freshwater
Gallinago nemoricola	Wood Snipe	AVES	VU	Decreasing	Terrestrial, Freshwater
Stema aurantia	River Tem	AVES	νυ	Decreasing	Terrestrial, Marine, Freshwater
Clanga clanga	Greater Spotted Eagle	AVES	VU	Decreasing	Terrestrial, Freshwater
Aquila heliaca	Eastem Imperial Eagle	AVES	VU	Decreasing	Terrestrial, Freshwater











Morigaon (B) | Page 8 of 13



Species Name	Common Name	Taxonomic Group	IUCN Category	Population Trend	Biome
Leptoptilos Lesser javanicus Adjutant		AVES	VU	Decreasing	Terrestrial, Marine, Freshwate
Schoenicola striatus			VU	Decreasing	Terrestrial, Freshwate
Chrysomma Jerdon's altirostre Babbler		AVES	VU	Decreasing	Terrestrial, Freshwate
Paradoxomis flavirostris	Black- breasted Parrotbill	AVES	νυ	Decreasing	Terrestrial, Freshwate
Indian Lissemys punctata Flapshell Turtle		REPTILIA	νυ	Decreasing	Terrestrial, Freshwate
Xenochrophis Painted cerasogaster Keelback		REPTILIA	VU	Decreasing	Freshwate
Schizothorax Snow Trout		ACTINOPTERYGII	VU	Decreasing	Freshwate
Bagarius bagarius		ACTINOPTERYGII	VU	Decreasing	Freshwate
Bos gaurus Gaur		MAMMALIA	VU	Decreasing	Terrestrial
Helarctos Sun Bear malayanus		MAMMALIA	VU	Decreasing	Terrestrial
Macaca arctoides Stump-tailed Macaque		MAMMALIA	γu	Decreasing	Terrestrial
Melursus ursinus Sloth Bear		MAMMALIA	VU	Decreasing	Terrestrial
Neofelis nebulosa	Clouded Leopard	MAMMALIA	VU	Decreasing	Terrestrial











Morigaon (B) | Page 9 of 13



Species Name	Common Name	Taxonomic Group	IUCN Category	Population Trend	Biome
Panthera pardus	nithera pardus Leopard		VU	Decreasing	Terrestrial
Trachypithecus pileatus	Capped Langur	MAMMALIA	VU	Decreasing	Terrestrial
Ursus thibetanus	rsus thibetanus Asiatic Black Bear		VU	Decreasing	Terrestrial
Dipterocarpus gracilis		MAGNOLIOPSIDA	VU	Decreasing	Terrestrial
Northern Pig- Macaca leonina tailed Macaque		MAMMALIA	vu	Decreasing	Terrestrial
Arctictis binturong Binturong		MAMMALIA	VU	Decreasing	Terrestrial
Rusa unicolor Sambar		MAMMALIA	VU	Decreasing	Terrestrial
Oligodon erythrorhachis			VU	Unknown	Terrestrial
Ophiophagus King Cobra		REPTILIA	VU	Decreasing	Terrestrial
Elaphe taeniura Cave Racer		REPTILIA	VU	Decreasing	Terrestrial
Python bivittatus Burmese Python		REPTILIA	VU	Decreasing	Terrestrial
Cnemaspis Assamese assamensis Day Gecko		REPTILIA	VU	Unknown	Terrestrial
Tragopan blythii	ragopan blythii Blyth's Tragopan		VU	Decreasing	Terrestrial
Mulleripicus pulverulentus	Great Slaty Woodpecker	AVES	VU	Decreasing	Terrestrial











Morigaon (B) | Page 10 of 13



Species Name	Common Name	Taxonomic Group	IUCN Category	Population Trend	Biome
Buceros bicornis	Great Hornbill	AVES	νυ	Decreasing	Terrestrial
Aceros nipalensis	Rufous- necked Hombill	AVES	νυ	Decreasing	Terrestrial
Rhyticeros Wreathed undulatus Hombill		AVES	VU	Decreasing	Terrestrial
Turdus feae	Grey-sided Thrush	AVES	γu	Decreasing	Terrestrial
White- Saxicola insignis throated Bushchat		AVES	VU	Decreasing	Terrestrial
Sitta formosa Beautiful Nuthatch		AVES	VU	Decreasing	Terrestrial
Pellomeum palustre	Marsh Babbler	AVES	VU	Decreasing	Terrestrial
Argya longirostris Slender-bille Babbler		AVES	VU	Decreasing	Terrestrial
Clanga hastata Indian Spotted Eagle		AVES	νυ	Decreasing	Terrestrial
Arctonyx collaris	Greater Hog Badger	MAMMALIA	VU	Decreasing	Terrestrial
Oryza malampuzhaensis		LILIOPSIDA	VU	Decreasing	Terrestrial
Capricomis sumatraensis	Mainland Serow	MAMMALIA	VU	Decreasing	Terrestrial
Hoolock hoolock ssp. hoolock	Western Hoolock Gibbon	MAMMALIA	VU	Decreasing	Terrestrial











Morigaon (B) | Page 11 of 13



Species Name	Common Name	Taxonomic Group	IUCN Category	Population Trend	Biome
Paris polyphylla	Love Apple	LILIOPSIDA	VU	Decreasing	Terrestrial
Fritillaria cirrhosa	Yellow Himalayan Fritillary	LILIOPSIDA	VU	Decreasing	Terrestrial











Morigaon (B) | Page 12 of 13



#### Recommended citation

IBAT Proximity Report. Generated under licence 5840-42046 from the Integrated Biodiversity Assessment Tool on 14 April 2023 (GMT), <a href="https://www.ibat-alliance.org">www.ibat-alliance.org</a>

#### How to use this report

This report provides an indication of the potential biodiversity-related features - protected areas, key biodiversity areas and species - close to the specified location. It provides an early indication of potential biodiversity concerns, and can provide valuable guidance in making decisions. For example, this information can be helpful when assessing the potential environmental risk and impact of a site, categorising investments/projects, preparing the terms of reference for an impact assessment, focusing attention on key species of conservation concern and sites of known conservation value, and reviewing the results of an impact assessment.

The report does not provide details of potential indirect, downstream or cumulative impacts. Furthermore, the report should be regarded as a "first-step", providing a set of conservation values sourced from global data sets, and is not a substitute for further investigation and due diligence, especially concerning national and/or local conservation priorities.











Morigaon (B) | Page 13 of 13

#### **Appendix 7: Biodiversity Survey Report by LASA**

Conducted between 18th February 2023 to 19th February 2023 for Morigaon subproject.

#### METHODOLOGY ADOPTED FOR BASELINE DATA COLLECTION

To collected floral distribution in the project area, whole river bank protection work and within 1 km study area has been divided into three zone;

Core Zone: Protection, embankment work area (Right of Way) of the project.

**Inner Buffer Zone:** Boundary of Right of Way of Project up to 500 meters of study area

**Outer Buffer Zone:** area delignated between 500 meters to 1000 meters (1 km area).

**Site selection:** 100% of sites given in the list were visited. Out of total length of bank protection work. 100 % of total length for small length project where length varies between 265m to 1 km were visited on foot. For bigger of length, the whole project were divided into segments. The visit include start point upto 500 meters walk followed by 1 km no survey, then again visit of 500 and 1 km stretch avoided. Both end



Team during flora & Faunal survey adopting walk through methods for species recording.

point 500 meters walk survey. In short one km survey and two km no survey methods adopted for larger stretch whose length is beyond 3000 meters. This selection of stretch is based on random survey methods. Google Earth image for the sites were visited and end to end location was finalized.

For survey of embankment same survey methods were adopted.

Other work like PSC Procupine, adaption work, etc whole of sites were visited.

Methods adopted for Survey and data collection

- Walk Through methods Flora & Fauna
- Transect line methods Flora & Fauna
- Spot methods Avifauna
- Call detection methods Avifauna
- Pug mark of animals on sandy river beds Fauna
- Quadrant analysis for species reporting and identification Flora
- Fishing point Bamboo Net Traditional Fishing Net (Veshal) Point. Daily fishing point in project villages.

#### Methodology adopted for Terrestrial Survey

**Transect Methods:** Path along which one counts and records occurrences of the objects of study. Transect can be for whole project stretch to part of project stretch randomly selected. It was adopted where growth of flora is spaced a part. only to record distribution of flora in study area. In other word In line transect sampling, a series of lines is distributed according to some design (usually a systematic grid

of parallel lines and an observer travel along each line, searching for animals or plant clusters) 60.

**Quadrant Methods:** A quadrat is a frame, traditionally square, used in ecology, geography and biology to isolate a standard unit of area for study of the distribution of an item over a large area. In other words, it is, a series of squares (quadrats) of a set size are placed in a habitat of interest and the species within those quadrats are identified and recorded<sup>61</sup>. Different Quadrant size has been adopted. Trees Quadrant size (10m X 10m); shrubs and herbs (1m x 1m). This sample size is adopted where population distribution per area is high.

Transect and quadrant methods were adopted to record the floral and Faunal profile within 1 km radius (direct impact zone and buffer Zone). The project sites harbours human induced agrarian habitat. During survey the direct impact zone harbours vegetable farming followed by maize cultivation. On the bunds of farm and in small patched plantation and growth of Banana, Mango, beetle nut, coconut, drum stick trees, etc was noticed. The ground cover mostly comprises of grasses which grows post harvesting in agriculture field.

Secondary Data like Forest Working plan for respective forest divisions, publication, part similar reports etc were also use to compile and conform the data.

#### STUDY AREA SUBPROJECT (ZONE B) - MORIGAON, NAGAON & TEZPUR

Based on the Biogeographic Classification Zoning Map of India , the project site falls in Zone 9 – North East and on the biases of Biogeographic Province map of India, the project sites falls in 9A- North -East (Brahmaputra Valley).

Based on the Division Map of Assam, the project sites fall in lower assam division which is characterised by Moist Deciduous Forests. These forests are further described as Sal Forests and Mixed Deciduous Forests. In Sal forest, sal trees grows in association with Lagerstroemia species(Jarul, Ajar), Schima Wallichii(Ghugra), Stereospermum personatum (Paruli), Adina cordifolia (Haldu), Artocarpus species (Sam), Ficus species(Bor, Dimoru, Dhupbor, Bot, Athabor, tengabor, Lotadioru, Khongaldimoru), Bischofia javanica (Uriam), Gmelina arborea (Gomari), Michelia champaca(Teeta champa), Terminalia species (Hilikha, Bhomora, Bohera). Toona ciliate (Poma) etc.

Other trees reported area Adina cordifolia (Haldu), Albizia species(Siris), Kolasiris, Koroi, Sau) Alstonia scholaris (Satiana), Artocarpus chama (Sam), Careya arborea (Kumbhi), Dalbergia species (Sissoo, Medelua), Ficus species (Bot, Bor, Dimoru), Lagerstroemia species (Jarul, Ajar), Mallotu species (Senduri), Joral, Dudhlot, etc.

<sup>60</sup> https://www.math.montana.edu/grad\_students/writing-projects/2019/Owusu2019.pdf

<sup>61</sup> http://www.coml.org/investigating/home.html

#### Terrestrial Flora of the Study area (Within 1 km buffer zone):

Based on land-use distribution map, the project sites falls within agriculture landuse (dominant) distribution followed by settlement area. About 25 lines transect were laid to capture floral species diversity in study area. Table 8.00 gives the locations of lines transect within project area . The length of transect varies between 500 meters to 2000 meters. the selection of length depending upon length of protection work and also habitat through which it passes. For agriculture land-use the length has been kept 1000 to 2000m, to encounter sizable number of floras. About 49 species of trees are reported within 1 km study area adopting transect line study methods. The trees species reported were Banyan trees (Ficus benghalensis), Siris (Albizia lebbeck), Semal (Bombax ceiba), Teak



Vegetable farming in Study area at village Gagamari, Mayom, Morigaon

(*Tectona grandis*), Bhamora (*Terminalia belerica*), Sal (*Shorea robusta*), Jack fruit (Artocarpus heterophyllus), Gomari (*Gmelina arborea*), Sissu (Dalbergia sissoo), Betel nut (Areca catechu), Date (Phonix sylvestris), Banana (Musa sp.), Mango (Mangifera indica) Coconut (Cocos nucifera), Peepal (Ficus religiosa), Cluster Fig (Ficus glomerata), Kadamb (Anthocephalus cadamba), Arjun (terminalia arjuna), Guava ( Psidium guajava ), Gulmohar (Delonix regia), drum stick (Moringa oleifera), Cassia fistula, (Erythrina variegate), Haldu (Adina cordifolia), Jamuk (*Syzygium cumini*), Cassia sophera, Emblica Officinalis, Terminalia belerica, Dillenia pentagyna, Lannea grandis, Alstonia scholaris, Cassia fistula, *Aegle marmelos, Albizia stipulate, Alstonia scholaris, Lannea grandis, Albizia stipulate Bambusa balcooa, Bambusa tulda, Malocanna hamiltonii, Dendrocalamus giganteus, etc. These are common type reported all over the state. <i>Except Teak (Tectona Grandis)*, which is categorized Endangered, others are not listed under IUCN Red Data book – 2022.

In the agricultural waste land and on Shrub land within 1 km study area. The species of shrubs and grasses reported Castor (Ricinus communis), Lantana (Lantana camara), Datura stramonium, Datura innoxia, Datura metel, Apple of sodem (Calotropis procera), bair (Ziziphus nummularia), *Ficus heterophylla, Aphania rubra, Sida carpinifolia, Abroma augusta, Solanum indicum, Maesa indica, Urena lobata*, etc.

The climber's species reported long the trench and buffer zone are Stephania harnondifolia (Tubuki lata), Zanthoxylum hamiltonianum (Tej-muri), Cuscuta reflexa (Akashi Lata), Illegeriakhasiana (Kerkeri lata), Dioscorea hamiltoni (Bonoria alu), Smilax macrophylla (Tikoni boral), Calamus erectus (Jati bet), C. gracilis (Wahing bet), C. latifolius (Motha bet), *Embelia nutans*, *Bauhinia anguinea*, etc.

The herbs and grasses reported along the trenches are *Ipomoea carnea (Behaya)*, *Parthenium hysterophorus (Congress grass)*, *Cynodon dactylon*, *Eriachne aristidea*, *Aristida purpurea*, *Saccharum spontaneum*, *Tripidium bengalense*, *Bambusa balcooa*, *Bambusa cacharensis*, *Bambusa polymorpha*, *Arundinella bengalensis (Spreng.)*, *Bambusa cacharensis) Cyrtococcum patens var. latifolium Isachne*, *Melocalamus indicus Panicum khasianum Munro*, etc.

#### **Agricultural Practices**

#### vegetative Cover on Sandbars & Sandy River beds

The floristic survey on the sandbars and sandy beds within Brahmaputra River Bank has been carried out. This was done to establish of growth of grasses, which can be habitat for migratory water fowls during winter seasons. During primary survey, it was noted that the surface are barren except at few locations

where agriculture practice are noticed. Vegetable and seed like mustard, Maize, Potato, sweet potato, chillies, water melon, tometoes, etc are reported. Mostly oil seed and pulses seed are reported.

Sparce growth of 15 species of grasses like *Ipomoea carnea (Behaya)*, *Achyranthes aspera, Parthenium hysterophorus (Congress grass)*, *Cynodon dactylon, Eriachne aristidea, Eleusine indica, Aristida purpurea, indicus Panicum, khasianum Munro, Cyperus brevifoilus, Aristida fusca, Cyperus rotundus, Isachne albeus, Panicum brevifolium, Cyperus brevifoilus*, etc. are noticed. No tall grasses which can be habitats for aquatic avifauna are reported.





Barren Sandbars in study area near village Mikirgaon, Lahari ghat, Morigaon

Sandy river bed – Berachubari, Tezpur, Sonitpur

Table 8.00: Gives Locations of Transect Methods adopted for Flora and Fauna Study

S.No	Project	Length to	Quadrant		Geographical Coordinate			Length	Remarks
	Name	Protection	Code	Start	Point	End Point		of	
		Work (m)		Latitude	Longitude	Latitude	Longitude	Transect	
								(m)	
1.		7000	T1	26.288982°	92.078391°	26.290699°	92.082944°	500	Agricultural Habitat
2.	Gagalmari – Garubandhra		T2	26.289017°	92.096795°	26.288011°	92.107284°	1000	Agricultural Habitat
3.	Area		T3	26.291303°	92.121072°	26.293735°	92.125319°	500	Agricultural Habitat
4.	7 11 0 0		T4	26.294782°	92.127398°	26.296537°	92.131931°	500	Agricultural Habitat
5.			T5	26.302561°	92.137037°	26.310352°	92.142302°	1000	Agricultural Habitat
6.		12850	T6	26.338562°	92.160473°	26.347366°	92.162568°	1000	Settlement & Agri.
7.	Baliidunga –		T7	26.360890°	92.180587°	26.367240°	92.187938°	1000	Agriculture Habitat
8.	Kuptimare		T8	26.371365°	92.199427°	26.375784°	92.200882°	500	Agriculture Habitat
9.	Bhuragaon -		T9	26.380068°	92.217977°	26.387377°	92.223993°	1000	Settlement & Agri.
10.	Baralmari		T10	26.401466°	92.229478°	26.405932°	92.232412°	500	Settlement & Agri.
11.			T11	26.409584°	92.249730°	26.410956°	92.254477°	500	Orchid & Agri. Habitat
12.	Mikirgaon –	8000	T12	26.413767°	92.262823°	26.418332°	92.262600°	1000	Agriculture Habitat
13.	Kathani -		T13	26.422684°	92.274997°	26.420494°	92.279528°	500	Agriculture Habitat
14.	Tengage		T14	26.429109°	92.311909°	26.432340°	92.315575°	500	Orchid & Agri. Habitat
15.			T15	26.436756°	92.325586°	26.439199°	92.329235°	500	Orchids & Agri.
16.			T16	26.596932°	92.891335°	26.598688°	92.895903°	500	Scrub Land
17.	Kaliobor	6000	T17	26.605016°	92.914487°	26.609103°	92.923269°	1000	Scrub Land
18.			T18	26.612896°	92.931657°	26.617393°	92.940227°	1000	Orchids
19.	Paken	1100	T19	26.797089°	93.625092°	26.800766°	93.626443°	500	Scrub Land
20.	Kalibari	300	T20	26.614397°	92.813886°	26.614753°	92.816671°	-	Mixed Land use
21.	Zahaz Ghat	550	T21	26.617267°	92.787288°	26.616034°	92.792841°	500	Settlements
22.			T22	26.640553°	92.715050°	26.639656°	92.697431°	2000	Agricultural/ Pasture
23.	Jarani	10,000	T23	26.637896°	92.686126°	26.632569°	92.667610°	2000	Agricultural/ Pasture
24.			T24	26.633970°	92.657852°	26.637417°	92.639799°	2000	Agricultural/ Pasture
25.	Bharasingri	1500	T25	26.629434°	92.542653°	26.628318°	92.535421°	2000	
26.									

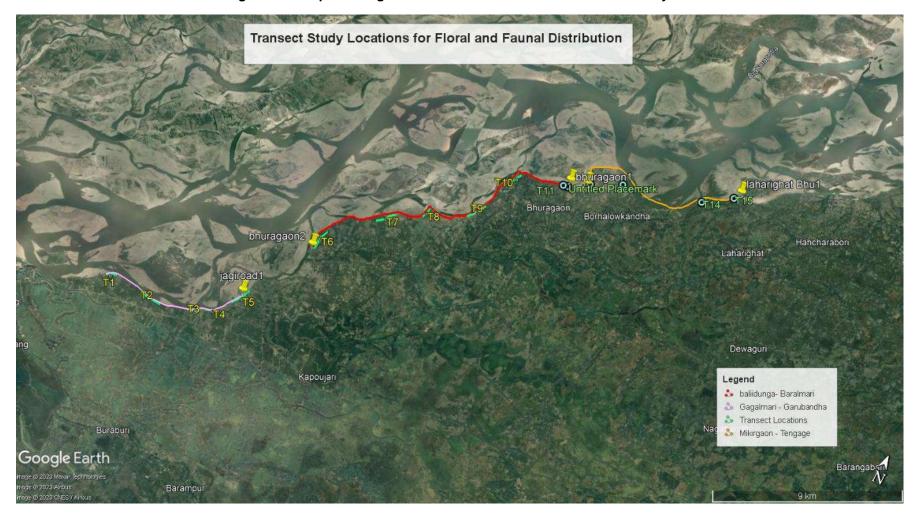


Figure 6.00 Map showing Transects Location for Floral & Fauna Study



Figure 6.00A: Map showing of Transects Locations for Floral & Fauna Study - Nagaon & Tezpur

#### SPECIES OF FLORA REPORTED WITHIN CORE AREA

The floral distribution within 25 to 30m of bank protection, embankment work, etc witness degraded habitat. The core area is dominated by agricultural setup which is human induced. This is followed by scrub land and orchids along the settlements. Due to river activity (cutting and erosion), the well-established riparian habitat was not noticed during survey. There is K

#### **Canopy Cover (Core Zone)**

Quadrant analysis was adopted to record species and their distribution in impact zone. The location of Quadrant laid are given in table 9.00. The number of species reported in each quadrant are given in

table 10.00. The google image showing Quadrant location within project area is given in figure 8.00A and figure 8.00B. Based on Quadrant Analysis Methods, about 25Trees species are reported within the work and protection within embankment zone. The trees reported are Banana (Musa sp.), Teak (Tectona grandis), Semal (Bombax ceiba), Coconut (Cocos nucifera), Betel nut (Areca catechu), Date (Phonix sylvestris), Jack fruit (Artocarpus heterophyllus), , Peepal (Ficus religiosa), Cluster Fig (Ficus glomerata), Kadamb (Anthocephalus cadamba), Arjun (terminalia arjuna), ziziphus mauritiana, Mangifera indica, Tad (Borassus flabellifer), Haldu (Adina cordifolia), ficus



Photo flora in core zone village, Gagalmari, Mayong, Morigaon

glomarata, Papaya (Carica papaya), Zizipus jujube, Cassia tora, Ficus rumphii, alphania rubrs, Bambusa balcooa, Bambusa tulda, Malocanna hamiltonii, Dendrocalamus giganteus, Cassia sophera, Gulmohra, , drum stick (Moringa oleifera), Guava (Psidium guajava), etc. Among the species reported, dominance trees are Semal, Banana, Betel nut and bamboo (grass) species. etc. highest population density is for Banana (Musa sp.).

#### **Ground Cover**

The ground cover flora within the core area are shrubs, herbs and grasses. The dominant species of shrubs reported are lantana (Lantana camara), Jhar Bair (Ziziphus nummularis), caster (Ricinus communis), Calotropis procera), Calotropis gigantea, Pennisetum purpuream, Datura (Datura metel), Datura innoxia, Solanum torvum, Solanum indicum. etc.

The species of herbs reported within the core zone are Dentella repens, Eclipta prostat, Mimosa pudica, Bar manmuni, Sida cordiflora, Solanum tornum, Xanthium indicum, Ranunculus cantoniensis, Beria ammanniodes, Hypericum japonicum, hydrocera trifloral, Aeschynomere aspera, Aeschynomere india, Ludwigia prostrata, Dichrocephala integrifolia Enhydra fluctuans, Ageratum conyzoides, Alpinia purpurata, Amaranthus viridis, etc.

The species of grasses reported covering the ground are mainly weeds, they are *Parthenium hysterophorus*, *Cyperus cephalotes*, *Cyprus difformis*, *Cyprus diffuses*, *Cyprus haspana*, *Brachiaria mutica*, *Echinochloa stagnina*, *Eragrostia atrovirens*, *Paspalum scropiclatum*, *Phragmites karkar*, *Saeciolepis interrupta*, etc.

The tall grasses reported within the core zone in fragmented cluster form, covering the ground were Bambusa balcooa, Bambusa tulda, Malocanna bacciferra, Dendrocalamus hamiltonii, Dendrocalamus giganteus, Plectomia assamica and Plectomia bractealis etc.

I

#### **nvasive Plant Species**

The non-native species (Invasive species) reported form the study area are *Parthenium hysterophorus, Mimosa, Mikania, lantana (Lantana camara), Mimosa invisa, Mikania micrantha, Chromolaena odorata, Ipomoea carnea, Calotropis gigantea, Datura metel, Dysophylla auriculariaetc.* The dominant species reported is Lantana and congress grass. They are cosmopolitan in distribution. These speceis are





Image of sand Bars from Top of Bank – Baliidunga – Baralmari Bank Protection section

Maize Cultivation on Sandbars of Brahamaputra River – Mikirgaon - Tengage

reported in core zone in scrub land, orchids in the study area.

In the marshy area and water ponds dominant invasive hydrophytes reported are *Eichhornia crassipes*, *Echinochloa colona*, *Echinochloa cruspavonis*, *Ipomoea carnea*, *Pistia stratiotes*, *Salvinia molesta*, *Lemna minor*, etc are infesting all the water bodies. These are dominant speceis reported in all water bodies in project area.

All the above species reported have congregatory nature of growth. Cover whole of the surface in patched. Most commonly reported area are wetland and river bank where project has been proposed

#### **Aquatic Flora**

Brahmaputra river is famous for its riparian habitat. Which keeps on changing due to high current in water and annual flooding during monsoon. There exists no well-established riparian habitat. This is due to large portion of the bank are cut and eroded annually. Walk through and transect methods were adopted to record the hydrophytes reported within the core zone.

The riverine sandbars formed in the Brahmaputra bank were also survey to study the establishment of grass land and for herbaceous habitats. Most of the Sandbars are clearly visible from the river bank which is 4 to 6 meters below bank line. They are mostly under cultivation. There is no naturally growing grasses and hydrophytes. The hydrophytes species reported during survey were elephant grass (*Pennisetum purpureum*), *Phragmites karkar, Ipometa aquatica, Ipomea carnea, Eichhornia crassipes, Sagittaria sagittifolia, Colocasia alocasia, Scrirpus.* These species are reported along the banks and in small water pools in sandbars etc. Figure 7.00 gives location on Google earth image showing Sandbars visited for aquatic habitat survey along bank protection work.

Seeing the magnitude of impact on river ecosystem, those sand bars and char land were visited which where continuous with the river bank. Where clearance of hydrophytes would be required. For levelling and curve smoothing of banks.



Figure 7.00: Google Earth Image Showing Location of Sandbars Studies during Bank Protection Work

Table9.00:Tree species Identification & Population Density ( Estimates using Quadrant analysis methods for Morigaon Protection Work

S.No	Project Name	Length to Protection Work (m)	Quadrant Code	Geographica	al Coordinate	Remarks
				Latitude	Longitude	
1.	Gagalmari – Garubandhra	7000	Q1	26.289453°	92.077230°	Agricultural Habitat
2.	Area		Q2	26.288573°	92.100178°	Agricultural Habitat
3.			Q3	26.291450°	92.120627°	Agricultural Habitat
4.			Q4	26.295921°	92.131426°	Agricultural Habitat
5.			Q5	26.306244°	92.139828°	Agricultural Habitat
6.	Baliidunga – Kuptimare	12850	Q6	26.340653°	92.159227°	Agricultural Habitat
7.	Bhuragaon - Baralmari		Q7	26.356311°	92.168781°	Orchids
8.			Q8	26.367325°	92.186843°	Agriculture Habitat
9.			Q9	26.376345°	92.200506°	Orchids
10.			Q10	26.391024°	92.225060°	Agricultural Habitat
11.			Q11	26.407041°	92.238652°	Agricultural Habitat
12.			Q12	26.411125°	92.251542°	Orchids
13.	Mikirgaon – Kathani -	8000	Q13	26.415948°	92.262987°	Agriculture Habitat
14.	Tengage		Q14	26.423300°	92.275676°	Agriculture Habitat
15.			Q15	26.429255°	92.311271°	Agriculture Habitat
16.			Q16	26.438605°	92.331864°	Orchids
17.	Silghat	6000	Q17	26.598795°	92.896339°	Scrub Land
18.			Q18	26.610771°	92.927034°	Scrub Land
19.			Q19	26.616490°	92.938230°	Agricultural Land
20.	Paken	1100	Q20	26.801300°	93.629825°	Scrub Land
21.	Kalibari	300	Q21	26.615130°	92.815934°	Settlement Area
22.	Zahaz Ghat	550	Q22	26.617044°	92.789658°	Settlement Area
23.	Berachuburi	-	Q23	26.620906°	92.753762°	Agriculture
24.			Q24	26.643456°	92.706437°	
25.	Jarani	10,000	Q25	26.641537°	92.723161°	
26.			Q26	26.637836°	92.687608°	Agriculture
27.			Q27	26.631901°	92.663646°	
28.			Q28	26.635096°	92.641250°	
29.	Bharasingri	1500	Q29	26.629272°	92.544525°	
30.			Q30	26.622623°	92.530434°	Agriculture

Table 10A.00: Identification of Existing Plant Species Using Quadrant Analysis Methods

Sn	Name of	Q	Q	Q	Q	Q	Q	Q	Q	Q	Q1	Q2	Q2	Q2									
0	species	1	2	3	4	5	6	7	8	9	0	1	2	3	4	5	6	7	8	9	0	1	2
1.	Tectona grandis	-	-	-	1	1	-	1	2	1	-	-	1	-	-	-	1				1		3
2.	Banana (Musa sp.)	-	-	-	-	15	-	2	-	9	-	13	-	-	-	6	25			21	17	5	
3.	Semal (Bombax ceiba),	-	-	1	1	1	2	1	-	-	-	1	1		1	-	-	3		2	2		1
4.	Coconut (Cocos nucifera),	-	-	1	2	-	1	-	-	1	-	1	1	-	2	-	-		1				
5.	Betel nut (Areca catechu),	-	1	3	5	-	7	-	-	7	-	-	-	-	5	-	5	6		5			
6.	Date (Phonix sylvestris	-	-	-	-	-	-	-	-	1	1	1	1	1	1	-	-			1			
7.	Jack fruit (Artocarpus heterophyllu s)	-	-	-	-	-	-	1	1	-	-	1	-	-	-	-	-		1				1
8.	Peepal (Ficus religiosa)	-	-	-	-	-	1	-	-	-	1	1	1	-	-	-	-						
9.	Cluster Fig (Ficus glomerata)	•	-	-	-	-	•	1	-	1	1	1	1	-	-	•	-		1	1			1
10.	Kadamb (Anthocepha lus cadamba),	-	1	-	-	-	-	1	-	-	1	1	1	-		1	-				1	2	
11.	Arjun (terminalia arjuna),	-	-	-	1	-	-	-	-	-	1	-	-	-	1	-	-						
12.	Ziziphus mauritiana	-	1	-	-	-	1	-	-	-	•	1	-	1	-	1	-	2			1		

Sn	Name of	Q	Q	Q	Q	Q	Q	Q	Q	Q	Q1	Q2	Q2	Q2									
0	species	1	2	3	4	5	6	7	8	9	0	1	2	3	4	5	6	7	8	9	0	1	2
	(Bair)																						1
13.	Mangifera indica (Mango)	-	-	-	-	-	-	1	-	-	1	-	-	1	-	1	-						
14.	Tad (Borassus flabellifer),	2	-	1	-	-	-	-	-	2	-	-	-	-	1	-	-		1				
15.	Haldu (Adina cordifolia)	-	-	-	-	-	-	-	-	-	-	-	-	1	-	-	-						
16.	Fig (ficus glomarata)	-	-	-	-	-	-	-	-	-	1	-	-	1	-	1	-		1	1	1	1	
17.	Papaya (Carica papaya)	•		2	-	-	-	-	2	-	3	-	1	-	-	1	-				1		
18.	Cassia sp.	-	-	-	-	-	-	1	-	-	1	-	-	1	-	-	-						1
19.	Gulmohar (Delonix regia)	-	-	-	-	-	-	-	-	-	-	-	-	1	-	1	-					1	
20.	Drum stick (Moringa oleifera)	1	-	1	-	-	-	-	1	-	1	-	1	1	-	1	-			1		1	
21.	Guava ( Psidium guajava	-	-	-	-	-	-	-	1	-	1	-	-	-	-	-	-	-				1	
22.	Zizipus jujube,			3		1												3			1		
23.	Cassia tora,		1				1							1				1					
24.	Ficus rumphii,				1					1						1		-			1		
25.	Alphania rubrs	1								1			1					-	1				
26.	Alistonia Sp.						1																1

Table 10B.00: Identification of Existing Plant Species Using Quadrant Analysis Methods

Sno	Name of species	Q23	Q24	Q25	Q26	Q27	Q28	Q29	Q30				(9	_	
	•									of	of Of	of Its	Frequency (%)	Density (m²)	Abundance
										Total No.	오날	Total No of Quadrants	nc)	) (	dar
										Total I indvu.	otal No Quadt.	tal Iad	nei	ısit	L L
										g 5	ğ	P Jo	bə.	)er	ΑÞ
										· .=	•	-	Ē	1	
1.	Tectona grandis	1	1	-	-		-	-	-	14	11	30	33.3	0.005	1.27
2.	Banana (Musa sp.)		9	-	-	11	-	-	13	146	12	30	40	0.05	12.2
3.	Semal (Bombax ceiba),		1	1	-	1	-	-	1	21	16	30	53.3	0.007	1.31
4.	Coconut (Cocos nucifera),		-	1	-		-	-	1	12	10	30	33.3	0.004	1.2
5.	Betel nut (Areca catechu),		5	3	-	4	-	-	5	71	13	30	43.3	0.024	5.5
6.	Date (Phonix sylvestris		-	-	-	1	-	-		7	7	30	23.3	0.004	1
7.	Jack fruit (Artocarpus		-	-	-		-	-	1	6	6	30	20	0.002	1
	heterophyllus)														
8.	Peepal (Ficus religiosa)		-	-	-	1	-	-		4	4	30	13.3	0.001	1
9.	Cluster Fig (Ficus glomerata)	1	-	-	-	1	-	-		8	8	30	26.7	0.002	1
10.	Kadamb (Anthocephalus		1	-	-	-	-	-	1	10	9	30	30	0.003	1.1
	cadamba),														
11.	Arjun (terminalia arjuna),	1	-	-	-	-	-	-	-	3	3	30	10	0.001	1
12.	Ziziphus mauritiana (Bair)	-	1	-	-	-	-	-	1	10	9	30	30	0.003	1.1
13.	Mangifera indica (Mango)	-	-	-	-	-	-	-	-	4	4	30	13.3	0.001	1
14.	Tad (Borassus flabellifer),	2	-	1	-	-	-	-	-	10	8	30	26.7	0.003	1.25
15.	Haldu <i>(Adina cordifolia</i> )	-	-	-	-	-	-	-	-	1	1	30	3.33	0.0003	1
16.	Fig (ficus glomarata)	-	-	-	1	-	-	-	-	8	8	30	26.7	0.002	1
17.	Papaya (Carica papaya)	-	-	2	-	-	-	-	-	12	7	30	23.3	0.004	1.71
18.	Cassia sp.	1	-	-	-	-	-	-	-	4	4	30	13.3	0.001	1
19.	Gulmohar (Delonix regia)	-	-	-		-	-	-	-	4	4	30	13.3	0.001	1
20.	Drum stick (Moringa oleifera)	1	-	1	-	-	-	-	-	11	11	30	33.3	0.004	1
21.	Guava ( Psidium guajava	-	-	-	-	-	-	-	1	4	4	30	13.3	0.001	1
22.	Zizipus jujube,	-	-		-	1	-	-	-	9	5	30	16.7	0.003	1.8
23.	Cassia tora,	-	-		-	1	-	-	-	5	5	30	16.7	0.002	1
24.	Ficus rumphii,	-	1		-		-	-	-	5	5	30	16.7	0.002	1
25.	Alphania rubrs	-	-		-	1	-	-	-	5	5	30	16.7	0.002	1
26.	Alistonia Sp	1	-		-			-	1	4	4	30	13.3	0.001	1

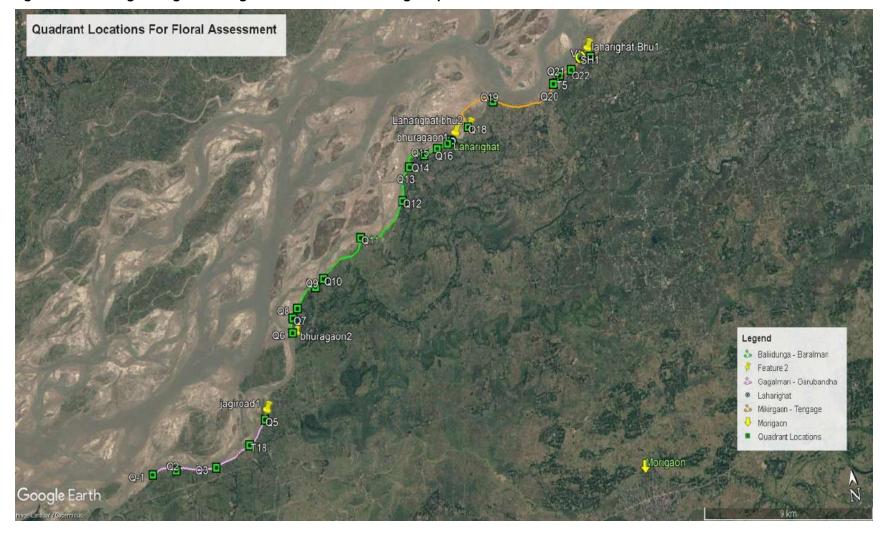


Figure 8.00A: Google Image Showing Quadrant Location Along Proposed Protection Work

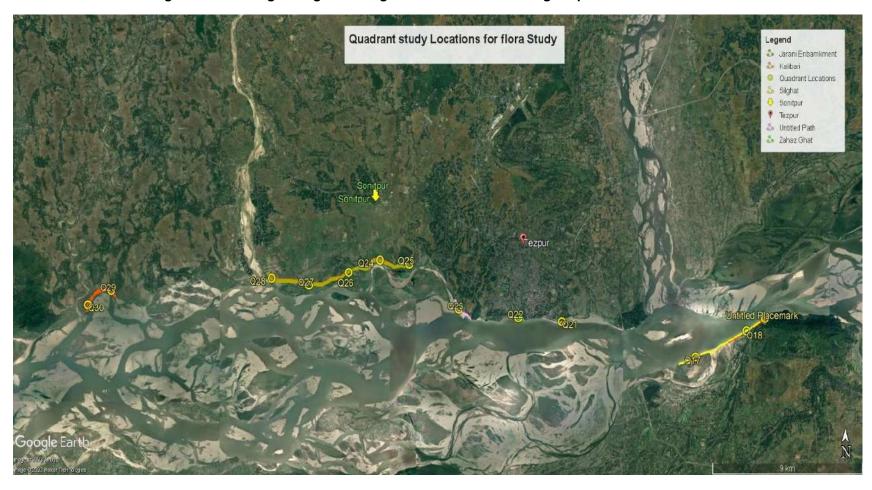


Figure 8.00B: Google Image Showing Quadrant Location Along Proposed Protection Work

## **TERRESTRIAL FAUNA**

### **Terrestrial Mammalian Diversity**

The project area does not harbour rich mammalian habits. The project within 1 km study area has dominant agrarian habitats. No forest, Wildlife National Park, Sanctuary or protected area are reported. This has also been conformed by forest department. Based on interaction with farmers and locals, the species reported in the study area are Jungle cat (*Felis chaus*), Elephant (*Elephus maximus*), Leopard cat (*Felis bengalensis*), Wild pig (*Sus scrofa*), Small Indian civet (*Viverricula Indica*), Indian Fox (*Vulpes bangalensis*), Rhesus macaque (*Macaca mulatta*), Mangoose (*Herpestes javanicus*) and Indian barking deer (*Munitiacus muntjac*). All the species are categorized under Least Concern, except elephant – Which is declared Endangered as per IUCN Red Data Book. Elephants are reported occasionally in study area in search of food. No notified corridor reported. Wild pig raid the crops in search of feeds. No habitats reported.

Based on Integrated Biodiversity Assessment Tool (IBAT) Proximity Report Morigaon (B) about 33 species of mammals are present. One species (Manis pentadactyla) Chinese Pangolin is Critically Rare (CR), 13 species is listed Endangered (EN) and 19 species are Vulnerable (VU) as per IUCN category. Please Refer IBAT report for Morigaon.

## **Aquatic Mammalian Diversity**

Based on Primary Survey and secondary information, the aquatic mammalian species reported within 1 km radius are Smooth Indian Otter (*Lutra perspicillata*) is listed as Vulnerable (VU) and Ganges River Dolphin (*Platanista gangetica*) listed endangered under IUCN Red Data Book.

Distributions of Dolphins in project area is highlighted in table below. The finding is mainly based on the secondary survey. Interaction with locals and fisherman. In most of the project site due to shallow depth, dolphins are not reported. During monsoon when Brahmaputra River gets flooded, dolphins are reported in some section. The details of sighting/ reporting is given in table 12.00:

Table 12.00: Distribution of Dolphins in Study Area Sub Project Zone -B

S.No.	Project	LAC	District	Dolphins	Distribution
				Within 100	Beyond 100 to
					1 km
1.	Silghat	Kaliobar	Nagaon	+	Sighted
2.	Gagalmari –	Jagiroad (Mayong)	Morigain	-	+
	Garubandha				
3.	Baralmari	Laharighat	Morigaon	-	-
4.	Mikirgaon	Laharighat	Morigaon	-	©
5.	Paken	Gohpur	Bisanath	-	=
6.	Kalibari	Tezpur	Sonitpur	-	©
7.	Zahaz Ghat	Tezpur	Sonitpur	-	+
8.	Berachburi	Tezpur	Sonitpur	-	©
9.	Jarani	Tezpur	Sonitpur	-	-
10.	Bharasingri	Tezpur	Sonitur	-	@

Symbol: - Not Reported; + Reported; ©Reported during monsoon

Based on IBAT report Platanista gangetica, which is fresh water aquatic mammals is reported in the study area. It is Vulnerable as per IUCN category. Please refer Appendix -I

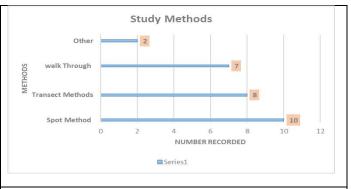
## **AVIFAUNA DIVERSITY**

Based on primary survey and secondary source about 27 bird's species of avifauna are reported from the project area i.e **Sub Project Zone -B.** 

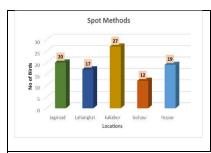
To record the avifauna species distribution 8 transect survey method, 7 walk through survey methods 2

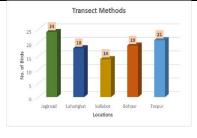
Secondary Source and 10 spot methods were adopted. The details are discussed in Figure 11.00

The total population avifauna reported are 282 in number within 1 km radius buffer. The details avifauna population reported circle wise are discussed in **Figure 12.00** Based on the log book, it has been reported that 96 numbers of birds are recorded in transect methods, 82 number of birds by walk through method, 6 number of birds through secondary source and 95 numbers by spot methods.



**Figure 9.00**: Survey Methods adopted for Avifauna Study





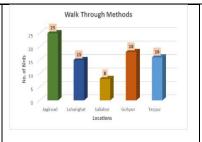


Figure 10.00: Avifauna Population Reported Circle Wise

Based on the survey i.e primary and secondary source about 27 species of birds are reported. Turtle Dove (Streptopelia turtur) rated as Vulnerable (VU) and Greater adjutant (Leptoptilos dubius) as Endangered and remaining 25 species falls under Least Concern (LC) as per IUCN Red Data Book – 2022-2. All the species are listed under Schedule -IV as per the schedule to the Wildlife (Protection), Act – 1972. Table 13 gives lists of avifauna reported from study area.

Based in IBAT report for 10 km radius (7 species of avifauna is listed under Critically Rare (CR) Category,9 species rated Endangered and 23 species Vulnerable as per IUCN Red Data category.

### Glimpses of Birds Reported - Sub Project Zone -D



Pond Heron – Barasingri, Tezpur



Common Iora – Kalibari, Tezpur



White throated kingfisher – Paken, Bisanath

Table 13: List of Avifauna Reported in Sub Zone -B

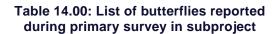
S.No	Common Name	Scientific Name	Reported	Study Method	Jagiroad	-aharighat	Kaliabor	Gohpur	Tezpur	Study area	Habitat	IUCN Red list – 2022- 2	WPA- 72
1.	Pond Heron	Ardeola grayii	Sighted	Transect Methods	-	-	-	-	4	Buffer Zone	Marshy Area	LC	Sch- IV
2.	Common Iora	Aegithina tiphia	Sighted	Spot Methods	-	-	2	-	-	Buffer Zone	Orchids	LC	Sch- IV
3.	White throated kingfisher	Halcyon smyrnensis	Sighted	Walk Through methods	1	1	-	3	1	Buffer Zone	Marshy Area	LC	Sch- IV
4.	Pied Myna	Gracupica contra	Sighted	Spot Method	8	4	6	2	4	Inner & outer Buffer		LC	Sch- IV
5.	Red Vented Bulbul	Pycnonotus cafer	Sighted	Spot method	2	4	2	2	1	Inner & outer Buffer	Riparian, orchid, agricultural	LC	Sch- IV
6.	Turtle Dove	Streptopelia turtur	Sighted	Walk Through	-	-	-	1	-	Buffer Zone	Orchids & Grass Land	VU	-
7.	Hill myna	Gracula religiosa	locals	Secondary Source	2	-	-	4	-	Buffer Zone	Orchids	LC	Sch- IV
8.	Red Jungle flow	Gallus gallus	Sighted	Transect Methods	1	-	-	1	1	Settlements	Habitation	LC	Sch- IV
9.	Woodpecker	Chrysocolaptes lucidus	Sighted	Spot Methods	-	1	2	-	1	Impact Zone	Riparian	LC	Sch- IV
10.	Common Hoopoe	Upupa epops	Sighted	Transect	1	2	-	-	2	Inner Buffer Zone	Riparian	LC	Sch- IV
11.	Green bee eater	Merops orientalis	Sighted	Transect			2	4	6	Inner Buffer Zone	Marshy Area	LC	Sch- IV
12.	Indian blackheaded oriole	Oriolus xanthornus	Spot Methods	Walk Through	-	1	-	-	1	Buffer Zone	Orchids	LC	-
13.	Indian cuckoo	Cuculus Micropterus	Noise	Spot Methods	-	1	-	-	1	Inner buffer	Orchids	LC	Sch- IV
14.	Spotted dove	Spilopelia chinensis	Sighted	Walk through	10	6	4	8	6	Buffer zone	Farm land & Orchids	LC	Sch- IV

S.No	Common Name	Scientific Name	Reported	Study Method	Jagiroad	Laharighat	Kaliabor	Gohpur	Tezpur	Study area	Habitat	IUCN Red list – 2022- 2	WPA- 72
15.	Rose Ringed parakeet	Psittacula krameria	Sighted	Spot method	4	2	-	-	2	Buffer Zone	Orchids	LC	Sch- IV
16.	Jungle myna	Acridotheres fuscatus	Sighted	Walk Through	8	6	2	6	4	Outer buffer zone	Orchids	LC	Sch- IV
17.	Pariah kite	Milvus migrans	Sighted	Spot Methods	2	1	4	1	-	Cosmopolitan	-	LC	Sch- IV
18.	Red wattled lapwing	Vanellus indicus	Noise	Spot method	-	-	2	2	-	Inner Buffer zone	agriculture	LC	Sch- IV
19.	Alexandrine parakeet	Psittacula eupatria	Sighted	Walk through	2	1	-	-	2	Riparian	Orchids	LC	Sch- IV
20.	Red whiskered bulbul	Pycnonotus jocosus	Sightd	Spot Methods	-	2	3	1	2	Buffer Zone	Orchids	LC	Sch- IV
21.	Common woodshrike	Tephrodornis pondicerianus	Sighted	Transect	2	2	2	6	2	Riparian	Agriculture	LC	Sch- IV
22.	Black drongo	Dicrurus macrocercus	Sighted	Walk through	4	-	2	-	2	Inner & outer	Agriculture	LC	Sch- IV
23.	Greater adjutant	Leptoptilos dubius	-	Secondary Source			-	4	-	Outer Buffer Zoen	Marshy area	EN	-
24.	House crow	Corvus splendens	Sighted	Spot & transect	4	2	6	4	8	Cosmopolitan	All	LC	Sch- V
25.	House sparrow	Passer domesticus	Sighted	Transect	10	6	4	-	-	Outer Buffer	Settlement & Orchids	LC	Sch- IV
26.	Common Myna	Acridotheres tristis	Sighted	Transect	8	8	6	4	6	Cosmopolitan	-	LC	Sch- IV
27.	Green imperial pigeon	Ducula aenea	Sighted	Transect	2	-	-	4	-	Buffer Zone	orchids	LC	Sch- IV
				Total Population						M/DA Wildlife (D		1072	

Source: Primary Survey Reporting LC – Least Concern; VU – vulnerable, NT- Near Threatened; WPA – Wildlife (Protection), Act – 1972.

### **Bufferflies:**

Assam state has rich floral diversity. This result in large varieties of bufferflies. Large number of bufferflies were reported during primary survey within the core zone and from buffer zone. Spot methods, walk through and transect methods were adopted to record the butterflies in study. About 11 species off butterflies were reported. 3 species of buffer fly are reported from core zone and 10 species are reported in buffer zone. The most commonly reported Bufferfly are Indian Cabbage White, lemon pansy and small grass yellow. Table 14.00 gives the list of butterflies reported in study area





Indian Cabbage White in Agriculture Area

Zone -B

		T	I	T		
S.No	Common Name	Scientific Name	IUCN Red Data Book	IWLPA-72	Study	y area
					Core Zone	Buffer Zone
1.	Indian cabbage white	Pieris canidia	DD	Sch-I	-	+
2.	Plain tiger	Danaus chrysippus	LC	Sch-I	+	+
3.	Common emigrant	Catopsilia Pomona	NE	-	-	+
4.	Lemon pansy	Junonia lemonias	LC	-	+	+
5.	Grey pansy	Junonia atlites	LC	-	-	-
6.	Angled Castor	Ariadne ariadne	DD	-	-	+
7.	Common grass yellow	Eurema hecabe	LC	-	-	+
8.	Common tiger	Danaus genutia	LC	Sch-I	+	+
9.	Small grass yellow	Eurema brigitta	LC	-	-	+
10.	Common sergeant	Athyma perius	LC	-	-	+
11.	Lesser gull	Cepora nadina	DD	-	-	+

(Source: Primary survey of project area); Symbol + Present; - Absent

### Reptiles:

To establish reptilian habitats in the study area, local farmers, people residing near banks, and forest department were consulted. Based on interactions about, 8 reptilian species were reported from during survey. The species reported were Rat snake, Cobra, Common Green whip snake, Monitor Lizard, Gecko Oriented Garden Lizard and Buff striped Keelback. They are encounter by the farmers in agriculture fields, densely grown shrubs area and enters the houses during flooding. All the reptiles reported in the study area are rated Least Concern by IUCN Red Data Book.

Based on IBAT report eight species of reptile is categorized as Vulnerable, nine species as Endangered and 4 species are Critically Rare. This is as per IUCN Red Data category. Refer Appendix -I

### **Fishes**

To collected the fish distribution in the study area. Fishermen, local fish market were

consulted. During survey fishing activity were also noticed along the Brahmaputra Bank in the project survey area. Village fish fishing points were also visit, to interact with local fishermen and record the fish catch. The location of fishing point is given in table 14A. Based on the overall survey about 15 species

of fishes were reported from the study area from Brahmaputra River, marshy area and ponds. The species reported were Dwarf Tengra (Mystus), Cirrhinus mrigala, Cirrhinus reba, Labeo bata, Labeo calbasu, Labeo rohita, Mystus bleeker, Mystus tengra, L. calbasu, L. gonius, Rita rita, Channa bleeheri, Channa marulius, Channa. punctata, etc. These are sold in local markets. None of the fish species reported falls under IUCN Red list.

Based on IBAT report, 2 species of fishes is rated Endangered and 6 species falls under Vulnerable (VU) Category for proximity report of Tezpur and Morigaon. The species of fishes reported are Wallago attu, Schistura reticulofasciata, Devario assamensis and Bagarius bagarius. All these species are rated Vulnerable.



Cirrhinus mrigala reported at Laharighat (26.411800° 92.253373°)

Table 14A: Location of Village Fishing Point Visit and their Coordinate

S.No	Name of Location	Geographical	Coordinate	Aquatic Habitat
		Latitude	Longitude	
1.	Mikirgaon – Kathani - Tengage	26.421315°	92.301377°	Riverine
2.		26.424176°	92.276056°	
3.	Baliidunga – Kuptimarebh- Baralmari	26.382285°	92.219116°	
4.		26.411800°	92.253373°	

S.No	Name of Location	Geographical	l Coordinate	Aquatic Habitat
		Latitude	Longitude	
5.		26.357843°	92.169786°	
6.		26.358103°	92.173655°	
7.	Mikitgaon – Kathani - Tengage			No fishing reported – sandy silt bank and high cutting. People avoid.
8.	Silghat	26.617486°	92.937444°	Riverine
9.	Zahaz Ghat	26.617163°	92.785426°	
10.	Kalibari	26.614339°	92.813445°	



## **Amphibians**

The species of amphibian reported form the study area are Duttaphrynus melanostictus, Polypedates teraiensis, Philautu ssp., Hoplobatrachus tigerinus, Euphlyctis cyanophlyctis, Hylarana nigrovittata, etc. None of the Amphibian species reported falls under IUCN Red List.

### **Protected Area:**

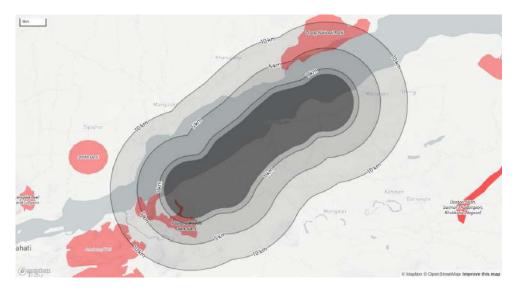
*Ecologically Sensitive Area:* No Ecologically Sensitive Area declared under Environmental (Protection), Act -1986 is located within 1 km study zone.

Forest Area: Based on Primary survey and interaction with forest Range office Nagaon, The nearest forest is Kamakhya Reserve Forest, Nagaon. This reserve forest is in close proximity to Silghat river protection work. It is within 30m from proposed river protection work at Silghat. The geographical Coordinate of this forest - 26.617983°, 92.941563°

Wildlife Sanctuary and National Park: As per intercalation with Forest Office Morigaon, no wildlife protected area is located within 1 km radius which are declared protected under the Wildlife (Protection), Act, 1972.

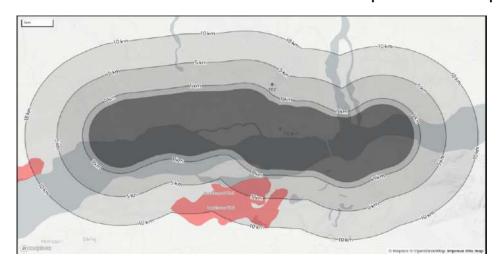
Based on secondary source Pobitora Wildlife Sanctuary<sup>62</sup> and Burachapor Wildlife Sanctuary<sup>63</sup> is located within 1 km form the neared bank protection work. The 1 km study area map for protection work showing locations of Sanctuary Boundary is given **figure 11.00** and **Figure 12.00** 

Figure 11.00: Location of Protected Area Within I km radius for Proposed work in Morigoan District



Source: Integrated Biodiversity Assessment Tool Proximity Report Morigaon

Figure 12.00: Location of Protected Area Within I km radius for Proposed work in Tezpur District



Source: Integrated Biodiversity Assessment Tool Proximity Report Tezpur

<sup>62</sup> Integrated Biodiversity Assessment Tool PROXIMITY REPORT MORIGAON (B)

<sup>&</sup>lt;sup>63</sup> Integrated Biodiversity Assessment Tool Proximity Report Tezpur (B)

## **Appendix 8: Environmental Monitoring Records**

## **Photographs**

## **Ambient Noise Monitoring Result**



Pavkati Village; Morigaon; Zone -B

## Surface water samplings



Pavkati Mayong, Morigaon

## **Ground Water Monitoring**



Pavkati Mayong; Morigaon - Zone -B



Kasarigaon Village; Morigaon Zone -B

### LABORATORY NABL CERTIFICATE





National Accreditation Board for Testing and Calibration Laboratories

NABL

## CERTIFICATE OF ACCREDITATION

## SHRI OM TESTING & RESEARCH LABORATORY

has been assessed and accredited in accordance with the standard

ISO/IEC 17025:2017

"General Requirements for the Competence of Testing & Calibration Laboratories"

for its facilities at

PLOT NO. 296, GHARI CHAUKHANDI, SECTOR 121, GAUTAM BUDDHA NAGAR, NOIDA, UTTAR PRADESH, INDIA

in the field of

TESTING

Certificate Number:

TC-6376

Issue Date:

09/06/2022

Valid Until:

08/06/2024

This certificate remains valid for the Scope of Accreditation as specified in the annexure subject to continued satisfactory compliance to the above standard & the relevant requirements of NABL.

(To see the scope of accreditation of this laboratory, you may also visit NABL website www.nabl-india.org)

Name of Legal Entity: SHRI OM TESTING & RESEARCH LABORATORY

Signed for and on behalf of NABL



Kellitism

N. Venkateswaran Chief Executive Officer

## **Ambient Noise Monitoring Result – Morigaon**



## SHRI OM TESTING & RESEARCH LABORATORY

Plot No. 296, 1st FNG Road, Sector-121, Ghari Chaukhandi, Noida - 201301 Mob.: 9821154906, 8076937396, 9971980045, 9990934633 E-mail.: shriomlab@gmail.com, Web.: www.shriomlab.com, www.shriomlab.in

## N.A.B.L. Accredited, ISO 9001, ISO 14001 & ISO 45001 Certified Laboratory.

## **TEST REPORT**

Issued

LEA Associate South Asia Pacific Pvt. Ltd.

To:

Report /Sample No: Measurement Started :

ENVN2023040308

29.03.2023

Test Started:

03.04.2023

Test Completed:

08.04.2023

Project

Environmental Baseline data collection for "Climate Resilient Brahmputra Integrated Flood and River bank Erosion Risk Management Project (CRBIFERMP) in state of ASSAM

### **Ambient Noise Quality**

SAMPLE IDENTIFICATION

Sampling Details:

Type of Monitoring

Location of Sampling Point

Measurement Started on Measurement Completed on

Environmental Conditions

: Ambient Noise Quality

: Vill- Pavkati Mayong, Div- Morigaon

: (29.03.2023)

: (30.03.2023)

: Clear Sunny

### Ambient Noise Monitoring Result at Project Site

5.No	Date	Equivalent Noise Level, Leq (Day*) dB (A)	Equivalent Noise Level, Leq (Night**) dB (A)	Test Method
1	29.03.2023	46.3	40.4	
Per the	r Residential Zone As NOISE POLLUTION ATION AND DL) RULES, 2000	55	50	IS 9989 : 1981 (RA 2008)

Note: -'Day time means from 6.00 a.m. to 10.00 p.m.

\*\*End of Report\*\*

For Shri Om Testing & Research 1 - house.

(Name, Designation & Signature with Seal)

STRL/LAB/QF/058

Rev.:00

Note: 1. The results indicated only refer to the tested samples and listed parameters and do not endorse any product. The customer asked for the above tests only.

This certificate shall not be reproduced wholly or in part without prior written consent of the laboratory.

3. This certificate shall not be used in any advertising media or as evidence in the court of Law without prior written consent of the laboratory

4 The samples received shall be destroyed after 30 days from the date of issue of the certificate unless specified otherwise and sample for

<sup>&</sup>quot;Night time means from 10.00 p.m. to 6.00 a.m.



Plot No. 296, 1st FNG Road, Sector-121, Ghari Chaukhandi, Noida - 201301 Mob.: 9821154906, 8076937396, 9971980045, 9990934633 E-mail.: shriomlab@gmail.com, Web.: www.shriomlab.com, www.shriomlab.in

A.B.L. Accredited, ISO 9001.

## **TEST REPORT**

Issued

LEA Associate South Asia Pacific Pvt. Ltd.

Report /Sample No:

ENVN2023040309

To:

Measurement Started:

30.03.2023

Test Started:

03.04.2023

Project

08.04.2023 Test Completed:

Environmental Baseline data collection for "Climate Resilient Brahmputra Integrated Flood and River

bank Erosion Risk Management Project (CRBIFERMP) in state of ASSAM

**Ambient Noise Quality** 

SAMPLE IDENTIFICATION

Sampling Details:

Type of Monitoring

Location of Sampling Point

Measurement Started on

Measurement Completed on **Environmental Conditions** 

: Ambient Noise Quality

: Vill- Kasarigaon, Div- Morigaon

: (30.03.2023)

: (31.03.2023)

: Clear Sunny

### Ambient Noise Monitoring Result at Project Site

S.No	Date	Equivalent Noise Level, Leq (Day*) dB (A)	Equivalent Noise Level, Leq (Night**) dB (A)	Test Method
1	30.03.2023	45.9	41.3	
Per the	r Residential Zone As NOISE POLLUTION ATION AND OL) RULES, 2000	55	50	IS 9989 : 1981 (RA 2008)

Note: - Day time means from 6.00 a.m. to 10.00 p.m.

\*\*End of Report\*\*

For Shri Om Testing & Research Laboration

ISHWAR EHARDWAJ Technical Manager **Authorised Signatory** 

(Name, Designation & Signature with Seal)

STRULAB/QF/058

Rev.:00

Note: 1. The results indicated only refer to the tested samples and listed parameters and do not endorse any product. The customer asked for the above tests only.

This certificate shall not be reproduced wholly or in part without prior written consent of the laboratory.

3. This certificate shall not be used in any advertising media or as evidence in the court of Law without prior written consent of the laboratory

olor mentions about he deciroused after 30 days from the date of issue of the certificate unless specified otherwise and sample for

<sup>&</sup>quot;Night time means from 10.00 p.m. to 6.00 a.m.

## **Ambient Air Quality - Morigaon**



Plot No. 296, 1st FNG Road, Sector-121, Ghari Chaukhandi, Noida - 201301 Mob.: 9821154906, 8076937396, 9971980045, 9990934633 E-mail.: shriomlab@gmail.com, Web.: www.shriomlab.com, www.shriomlab.in

N.A.B.L. Accredited, ISO 9001, ISO 14001 & ISO 45001 Certified Laboratory.

## **TEST REPORT**

Issued To :	M/s LEA Associate South Asia Pacific Pvt. Ltd.	Report /Sample No	140	ENVA2023040310
	1 The better	Date Of Monitoring	7	29.03.2023
Project:	Environmental Baseline data collection for "Climate Resilient Brahmputra Integrated Flood and River bank Erosion Risk Management Project (CRBIFERMP) in state of ASSAM	Date of Issue	14	03.04.2023
Nature of the Sample	: Ambient Air Quality	Test Started On	ě	03.04.2023
Customer Ref. No	: NS	Test Completed on	#	08.04.2023

Monitoring Details:

Monitoring Location : Vill-Pavkati Mayong, Div-Morigaon

Monitoring Done by

: Clear Sky

: Monitoring Boy

Weather Condition Monitoring Period

: 29/03/2023 to 30/03/2023

## **Ambient Air Quality Reports**

S.No	Parameters	Unit	Project site	Requirement permissible limits as per NAAQS/CPCB	Test Method
1	Particulate Matter, PM 10	µg/m3	61.8	100	IS:5182 (P-23 ) : 2006
2	Particulate Matter, PM 2.5	μg/m3	40.6	60	SOP1/STRL/Ambient Air/Gravimetric Method
3	Sulphur Dioxide ( as SO2)	µg/m3	10.2	80	IS:5182 (P-2 ): 2006
4	Carbon Monoxide (as CO)	mg/m3	1,17	04(1hourly)	IS:5182 (P-10 ): 199,RA- 2003
5	Oxide of Nitrogen ( as NO2)	µg/m3	9,1	80	IS:5182 (P-6 ) : 2006

\*\*End of Report\*\*

For Shri Om Testing & Research Laboratory

4. Court ISHWAR BHARDWAJ Authorised Signatory

(Name, Designation & Signature with Seal)

STRL/LAB/QF/058

Rev.:00

Note: 1. The results indicated only refer to the tested samples and listed parameters and do not endorse any product. The customer asked for the above tests only.

2. This certificate shall not be reproduced wholly or in part without prior written consent of the laboratory.

3. This certificate shall not be used in any advertising media or as evidence in the court of Law without prior written consent of the laboratory.



Plot No. 296, 1st FNG Road, Sector-121, Ghari Chaukhandi, Noida - 201301 Meb.: 9821154906, 8076937396, 9971980045, 9990934633 E-mail.: shriomlab@gmail.com, Web.: www.shriomlab.com, www.shriomlab.in

## N.A.B.L. Accredited, ISO 9001, ISO 14001 & ISO 45001 Certified Laboratory.

## **TEST REPORT**

Issued To :	M/s LEA Associate South Asia Pacific Pvt. Ltd,	Report /Sample No  Date Of Monitoring	1	ENVA2023040311
Project:	Environmental Baseline data collection for "Climate Resilient Brahmputra Integrated Flood and River bank Erosion Risk Management Project (CRBIFERMP) in state of ASSAM	Date of Issue		03.04.2023
Nature of the Sample	: Ambient Air Quality	Test Started On	Ŧ	03.04.2023
Customer Ref. No	: NS	Test Completed on	4	08.04.2023

Monitoring Details:

Monitoring Location : Vill-Kasarigaon, Div-Morigaon

Monitoring Done by : Monitoring Boy

Weather Condition : Clear Sky

Monitoring Period : 30/03/2023 to 31/03/2023

### Ambient Air Quality Reports

S.No	Parameters ,	Unit	Project site	Requirement permissible limits as per NAAQS/CPCB	Test Method
1	Particulate Matter, PM 10	μg/m3	62.1	100	IS:5182 (P-23 ): 2006
2	Particulate Matter, PM 2.5	µg/m3	41.6	60	SOP1/STRL/Ambient Air/Gravimetric Method
3	Sulphur Dioxide ( as 502)	μg/m3	10.4	80	IS:5182 (P-2 ) : 2006
4	Carbon Monoxide (as CO)	mg/m3	1.12	04(1hourly)	IS:5182 (P-10 ): 199,RA- 2003
5	Oxide of Nitrogen ( as NO2)	µg/m3	8.4	80	IS:5182 (P-6 ) : 2006

\*\*End of Report\*\*

For Shri Om Testing & Research Laboratory

ISHWAR BHARDWAJ Technical Manager Authorised Signatory

(Name, Designation & Signature with Seal)

STRL/LAB/QF/058

Rev.:00

Note: 1. The results indicated only refer to the tested samples and listed parameters and do not endorse any product. The customer asked for the above tests only.

2. This certificate shall not be reproduced wholly or in part without prior written consent of the laboratory.

3. This certificate shall not be used in any advertising media or as evidence in the court of Law without prior written consent of the laboratory

## **Surface Water Monitoring - Morigaon**



Plot No. 296, 1st FNG Road, Sector-121, Ghari Cheukhandi, Noida - 201301 Mob.: 9821154906, 8076937396, 9971980045, 9990934633 E-mail.: shriomlab@gmail.com, Web.: www.shriomlab.com, www.shriomlab.in

## N.A.B.L. Accredited, ISO 9001, ISO 14001 & ISO 45001 Certified Laboratory.

## TEST REPORT

Issued To: LEA Associates South Asia

Pecific Pvt. Ltd.,

Report/Sample No.:

ENVSW2023040607

Date of Sampling : Date of Issue in lab :

29.03.2023 06.04.2023

Project Name: Environmental Baseline data collection for

"Climate Resilient Brahmputra Integrated Flood and River

bank Erosion Risk Management Project (CRBIFERMP)in state of ASSAM

Nature of Sample : Surface Water

Customer Ref: No.: NS

Test Started Test Completed : 06,04,2023 12.04.2023

### SAMPLING DETAILS:

Sampling Location

: Vill-Pavkati Mayong, Div-Morigaon : Lab Boy

Sampling Done by Weather Condition

Clear Sky

Sample Packing & Marking Sampling Protocol

: Plastic Bottle & Glass Bottle, PD/SW-7

Sample Quantity

: 45: 3025(P-1)-1987, Reef: 2003& 15: 1622-1981 (Reaff. 2003) 15 E+500 ml

. 480	ST PUE	\$65013
_	_	
1992	Clato	51
-		

T			Hest Report		
S. No.	Parameters	Unit	IS: 2296 -1992 [Oats C] Telerance Limit	Results	Textmethod
1:	986		0.5-0.5	7.20	25c 3625(P5-11)(1983, RA, 2002
1	Temperature	- c	1	27.6	APHA 23 <sup>rd</sup> Edn. 2017-2550 B
3	0.0	ng/l	Minimum-4	8.20	15 9025(Part-20); 2006.
4.	800	tight.	30	2,70	15 3025(Part 44) 1993, RA 2009
5	Color	Elazen	300	- 3	IS: 3025 [Pt-II] 1983; RA 2017
4	Odour	0.55	THE PARTY OF THE P	Agreeable	IS: 3025(Pt-5)
7	TDS	mg/t	1500	294.6	75 3025(Part-16): 1984, RA 2006
1	TSS	reg/f		18.0	15 3025(Part-17)
9	TKN	mg/i		2.8	8% 3025(Pt-34)1988, HA. 2003
10	Ammunical Nitrogen	mg/l		0.41	PSi 3025(Ps-34)1988, RA, 2003
11	Nitrate (as NO3)	ingil	50	2.1	PS: 3025(Pt-34)(1988, RA, 2083
17	Free Ammonia	mg/I		50.1	18: 3025(Pt-34)(988, RA, 2003
33	Chlorides (as Cl)	Poper.	600	15.7	15 3025(Port-32): 1988
16	Sulphones (so 8O4)	mag/V	400	10.2	IS 3025(Part 74) 1986, NA 2003
15	Fluoride (as F)	1/00	1.5	0.39	APRIA 21° Ed., 45000 (D)
16	Olf & Greate	7,00g/I	0.1	<0.1	IS 3025(Part-39):1991, RA 2009

For Shri Ora Tenting & Research Laboratory

Authorised Signatory

(Name, Designation & Signature with Seal)

STRULABIOF/058

Rev::00

Note: 1. The results indicated only refur to the tested samples and listed parameters and do not endorse any product. The customer asked for the above tests only.

2. This certificate shall not be reproduced wholly or in part without prior written consent of the laboratory.

3. This certificate shall not be used in any advertising media or as evidence in the court of Law without prior written-consent of the laboratory

4. The samples received shall be destroyed after 30 days from the date of issue of the certificate unless specified atherwise and sample for biological testing will be destroyed after 7 days of testing.



Plot No. 296, 1st FNS Road, Sector-121, Ghari Chaukhandi, Noida - 201301 Mob.: 9821154906, 8076937396, 9971980045, 9990934633 E-mail.: shriomis/s@gmail.com, Web.; www.shriomish.com, www.shriomish.com

N.A.B.L. Accredited. ISO 9001. ISO 14001 & ISO 45001 Certified Laboratory.

## TEST REPORT

Report/Sample No.:

ENVSW2023640607.

17	Physolic Compound (as CARSOR)	(1gh	0.005	-0.001	5530-0, CRE, APHA 23nd 2017
in	Arwale	mp1	0.2	-9.1	3110-9, APHA 23nd Ed. 2017 (AAS)
19	Mercury (as Hg)	mgit	- 5	<0.041	3110-B, APHA 23nd Ed.2017
20	Leaf (as Pb)	1500	0.1	0.64	3110-8, APHA 23nd Ed. 2017 (AAS)
ŭ.	Cadmium ( my Cal)	eig/t	0.01.	0.002	3110-6, APHA 23rd Ed. 2017 (AA5)
221	Chromium (sp. Ce+6)	mg/L	0,05	0.01	IS 3025(Part-52); 200
23	Copper ( as Cu)	ring/l	1.5	9.31	III 10-9, APHA 23nd Ed. 2017 (AAS)
24	Ziac ( as Zu)	well	13	9.25	3110-8, APHA 23nd Cd. 2017 (AAS)
н	Selenium (as Se)	mg/l		<0,1	15: 3025 (P- 56)
76	Anionic detergents (as MBAS)	- ingd	10	50.1	Antenne K Ol IS 13428
ir.	Iron (as Fe)	mp/t	50	4.45	3500-Fe- B, APHA 23HH Ed, 2017
9.	Sulphide(as H <sub>2</sub> S)	mpl	14	0.25	IS-3025 (P-29)
5	Phosphate (as PO4)	mg/I	11.0	7.20	APHA 22™ Edn.2012-4500-P C
0.	Cysrede (as CN)	ings	0.05	<0.1	4500-CN-B,C & E, APHA 23nd Ed 2017
1.	Manganese (xx Min)	, wept		Rate	3110-8, APHA 23nd Ed.2017
7:	600	mg/l.		17.1	IS 3025(Part-58): 2006

Microbiological Parameters

33. Total Crit form MPN/100ml 5000 Krs 15:1622-1981

\*\*End of Report\*\*

For Shin Om Testing & Remarch Laboratory

Technical Manager Authorised Signatory

(Name, Designation & Signature with Seal)

STRULAB/QF/068

Rev. 00

Note: 1. The results indicated only refer to the tested samples and listed parameters and do not endorse any product. The customer asked for the above tests only.

2 This certificate shall not be reproduced wholly or in part without prior written consent of the laboratory.

3. This pertificate shall not be used in any advertising media or as evidence in the court of Law without prior written consent of the laboratory

4. The samples received shall be destroyed after 30 days from the date of issue of the certificate unless specified otherwise and sample for biological testing will be destroyed after 7 days of testing.



Plot No. 296, 1st FNS Road, Sector-121, Ghari Chaokhandi, Noida - 201301 Molt.: 3821154906, 8076937396, 9971980045, 9990934633 E-mail.: shriomlab@gmail.com, Web.: www.shriomlab.com, www.shriomlab.in

## N.A.B.L. Accredited, ISO 9001, ISO 14001 & ISO 45001 Certified Laboratory.

## TEST REPORT

bisued To: LEA A

LEA Associates South Asia

Pecific Pet. Ltd.,

Report/Sample No.:

ENVSW2023040608

Date of Sampling : Date of Issue in lab :

30.03.2023 06.04.2023

Project Name: Environmental Baseline data collection for

"Climate Resilient Brahmputra Integrated Flood and River

bank Erosion Risk Management Project (CRBIFERMP) in state of ASSAM

Nature of Sample : Surface Water

Customer Ref: No.: N5

Test Started

06.04,2023

Test Completed :

12.04.2023

SAMPLING DETAILS:

Sampling Location

Vill-Kasarigaon, Div-Morigaon

Sampling Done by Weather Condition

Lab Boy Clear Sky

Sample Packing & Marking : Plantic Bottle & Glass Bottle, PD/SW-8

Sompling Protocol Somple Quantity

: IS: 3025(P-1)-1987, Real: 2003& IS: 1622-1981 (Realt. 2003)

15 L+500 ml

STATE OF THE PARTY	TOTAL STREET, CO.	State of the last	Test Report			
S. No.	Parameters	Unit	(5: 2296 - 1992 (Class C)	Results	Test method	
			Telirance Limit			
10.	pti		6,5-8,5	7,38	TS1 3025(PS-11)(PSK3, RA. 2002	
E	Temperature	* C		27.5	APHA 23 <sup>rd</sup> Edn.2017-2550 B	
1	0.0	1991	Minimum 4	8.00	(5-3025[Part-38]); 2006.	
6	HOD	mg/l	30	2.70	75 3025[Part-44]: 1991, RA 2009	
5	Cotor	Haten	300	- 5	15: 3025 (Pt-4) 1983, NA 2017	
B	Odour		(4)	Agreeable	15: 3025(Pt-5)	
7	108	100/1	1500	326,2	15 3025(Part-16): 1984, RA 2006	
1	TSS	mg/l		24.0	IS 3025(Part-17)	
9	TKN	mg/l		3,2	IS: 3025(Pt-34)1988, RA, 2011	
10	Amononical Nitrogen	mg/l		6.48	IN: 3025(Pt-34)1988, R.A. 2003	
11	Nitrate to NO3s	100.0	50	2.3	ES: 3025(P1-34)(1988, RA, 2003	
12	Free Assessmin	mg/l	1.101	-0.1	DS: 302S(PS-34)1968, RA. 2003	
13	Chlorides (as Cl)	mp1	600	18.2	15 3025(Part-32): 1508	
34	Sulphates (a) SO4)	mg/l	600	12.6	IS 3025(Part-24)-1986, RA 2063	
15	Fluoride (as F)	091	1,5	0.54	APRA 21° Ed. 4500F(D)	
36	Oll & Grosse	Mg/F	0.1	<0.1	IS 3025(Part-10):1991, RA 2009	

For Shri Om Testing & Research Laboratory

ISHWAR GHARDWAJ

(Name, Designation & Signature with Seal)

### STRL/LAB/QF/058

Rev::00

Note: 1. The results indicated only refer to the tested samples and listed parameters and do not endorse any product. The customer asked for the above tests only.

- 2. This certificate shall not be reproduced wholly or in part without prior written consent of the laboratory.
- 3. This certificate shall not be used in any advertising media or as evidence in the court of Law without prior written consent of the laboratory
- 4. The samples received shall be destroyed after 30 days from the date of issue of the partiticate unless specified otherwise and sample for hiological testing will be destroyed after 7 days of testing.



Plut No. 296, 1st FNG Road, Sector 121, Ghari Chaukhandi, Neide - 201301 Mob.: 982154906, 9078937396, 9971980045, 9990934633 E-mail.: striorsle@gmail.com, Web.: www.striomlab.com, www.striomlab.in

N.A.B.L. Accredited, ISO 9001, ISO 14001 & ISO 45001 Certified Laboratory.

## TEST REPORT

Report/Sample No.:

ENVSW2023040608

47	Phonde Compound on C6H5OH)	1000	0.005	-0.901	3510-8, C&E,APHA 23nd 2017
18.	Ariente	mg/t	93	41	3110- 8, APHA 23nd Ed. 2017 (AAS)
15	Mercury ( as rig)	mg/l	(4)	10,001	3110-B, APHA 23nd Ed.2017
20	Little ( 25 Ph)	ngt	0.1	8,65	3110-8, APRIA 23nd Eq. 2017 (AAS)
ii:	Cadminus (2s, Cd)	sig1	0.01	0.004	3110-8, APHA 23nd Ed. 2017 [AA5]
22.	Okumian (so Cros)	ing/L	0.05	0.03	15 3025(Part-52): 200
24:	Copper ( to Cap	reg/f	1,5	0.43	3310-8, APHA 23nd Ed. 2017 (AAS)
24.	Zinc ( m Zu)	Name of	15	0.33	3110-8, APHA 23nd Ed. 2017 (AAS)
25	Selenium (as Se)	mg/l		<0.1	(5: 3025 (P-56)
26.	Anionic detergents (as MBAS)	mg/l/	1.0	40.1	Atmesure K Of IS 13428
37.	Jean (as Fe)	mp1	OM WESTIN	8.65	3500-Fe- II, APHA 23nd Ed. 2017
28.	Sulphide(as HuS)	ing t	The state of the s	0.41	IS-3025 (P-29)
29	Phosphate (m PO4).	ngt	1	A,10	APHA 22 <sup>-4</sup> Edn 2012-4500-9 C
10.	Cyanide (as CNI	rigit	0.05	80,1	4500-CN-8,C & E, APHA 23nd Ed. 2017
11.	Mangarese (as Me)	mg/L		0.04	3110- B, APHA 23nd Ed.2017
12)	CDO	- mg/l	The same	16.3	IS 3025(Part-S8): 2006

Microbiological	Parameters	

Al. Total Cell form MPN/190ml 5000 740 (5) 1622-1981

\*\*End of Report\*\*

For Shel Om Teeting & Ramourch Laboratory

Technical Manager

Authorised Signatory

(Name, Designation & Signature with Seal)

STRULAB/OF/058

Rev.:00

Note: 1. The results indicated only refer to the tested samples and listed parameters and do not endorse any product. The customer asked for the above tests only.

2 This certificate shall not be reproduced wholly or in part without prior written consent of the laboratory.

3. This certificate shall not be used in any advertising media or as evidence in the court of Law without prior written consent of the laboratory

4.The samples received shall be destroyed after 30 days from the date of issue of the certificate unless specified otherwise and sample for biological testing will be destroyed after 7 days of testing.

## **Groundwater Monitoring - Morigaon**



# SHRI OM TESTING & RESEARCH LABORATORY

Plot No. 286, 1st FNG Road, Sector-121, Ghari Chaukhandi, Noida - 201301 Mob.: 982T154906, 8076937396, 9971980045, 9990934633 E-mail, : shriomlab@gmail.com, Web. ; www.shriomlab.com, www.shriomlab.in

## N.A.B.L. Accredited, ISO 9001, ISO 14001 & ISO 45001 Certified Laboratory.

### **TEST REPORT**

Issued To: LEA Associates South Asia

Pecific Pvt. Ltd.,

Report/Sample No. Date of Sampling Date of Issued in lab : ENVW2023040304

29.03.2023 03.04.2023

Project Name: Environmental Baseline data collection for "Climate Resilient Brahmputra Integrated Flood and River bank Erosion Risk Management Project (CRBIFERMP)in state of ASSAM

Nature of Sample : Ground Water Customer Ref: No.: NS

Test Started

03.04.2023

Test Completed :

10.04.2023

SAMPLING DETAILS:

Sampling Location

: Vill- Pavkati Mayong, Div- Morigaon

Sampling Done by

: Lab Boy Weather Condition : Clear Sky

Sample Packing & Marking

: Plastic Bottle & Glass Bottle, PD/GW-4 : IS: 3025(P-1) & IS: 1622-1981 (Reaff.2003)

Sampling Protocol Sample Quantity

. No.	Parameters L		Limit (IS-10500:2012)		Results-GW4	Test method
		Desirable Permissible Limit Limit				
1	Color	Hazen	5	15	- 5	IS: 3025(Pt-4)
2	Odour		Agreeable	Agreeable	Agreeable	IS: 3025(Pt-5)
3	Taste	12	Agreeable	Agreeable	Agreeable	IS: 3025(Pt-8)
4	Turbidity	NTU	1	5	<1	IS 3025(Part-10)
5	pH	-	6.5-8.5	No Relaxation	7.30	(5: 3025(Pt-11)
6	Total Hardness (as CaCO3)	mg/L	200	600	125.2	IS 3025(Part-21)
7	Iron (as Fe)	mg/l	1.0	No Relaxation	0.41	3500-Fe- B, APHA 23nd Ed.2017
8	Chlorides (as CI)	mg/l	250	1000	26.3	IS 3025(Part-32)
9	Fluoride (as F )	mg/l	1	1.5	0.41	4500-F-(D),APHA 23" Ed2017
10	TDS	mg/l	500	2000	312.4	IS 3025(Part-16)
11	Calcium(as Ca <sup>2+</sup> )	mg/l	75	200	41.3	IS 3025(Part-40)
12	Magnesium (as Mg <sup>2+</sup> )	mg/l	30	100	17.8	3500- Mg B, APHA 23nd Ed2017
13	Sulphate (as 5O4)	mg/l	200	400	22.6	IS 3025(Part-24)
14	Nitrate(as NO3)	mg/I	45	No Relaxation	11.8	IS: 3025(Pt-34)

Page No (01 of 02)

For Shri Om Testing & Research Laboratory

ISHWAR BHARDWAJ Authorized Signatory (Name, Designation & Signature with Seal)

Rev.: 00

Note: 1 The results indicated only refer to the tested samples and lated parameters and do not undoese any product. The pushtner asked for the above tests only.

2. This curtificate that not an expredicted wholly or in part without prior written consent of the laboratory.

2 this curtificate shall not be used in any advertising media or as evidence in the count of Law without prior written consent of the laboratory.

4 this purples increased shall be distribuyed after 30 days from the date of leave of the conflictate unless specified otherwise and sample for biological testing will be destroyed after 7 days.



Plot No. 296, 1st FNG Road, Sector-121, Ghari Chaukhandi, Noida - 201301 Mob.: 9821154906, 8076937396, 9971980045, 9990934633 E-mail.: shriomlab@gmail.com, Web.: www.shriomlab.com, www.shriomlab.in

N.A.B.L. Accredited, ISO 9001, ISO 14001 & ISO 45001 Certified Laboratory.

## **TEST REPORT**

Report/Sample No.

ENVW2023040304

15	Total Chromium (as Cr)	mg/l	0.05	No Relaxation	<0.01	3110- B, APHA 23nd Ed.2017
16	Alkalinity as CaCO3	mg/l	2,00	600	134.2	IS 3025(Part-23)
17	Aluminum (as Al)	mg/l	0.03	0.2	<0.01	IS 3025(Part-55)
18	Total Arsenic(as As)	mg/l	0.01	No Relaxation	<0.01	3110- B, APHA 23nd Ed2017
19	Copper ( as Cu)	mg/l	0.05	1.5	<0.05	3110- B, APHA 23nd Ed2017
20	Manganese ( as Mn)	mg/l	0.1	0.3	<0.01	3110-B, APHA 23nd Ed2017
21	Zinc ( as Zn)	mg/l	5	15	0.14	3110- B, APHA 23nd Ed2017
22	Ammonia (as NH3-N)	mg/l	0.5	No Relaxation	<0.1	4500-NH <sub>1</sub> -8 &C, APHA 23 <sup>rd</sup> ED2017
23	Anionic Detergents(as MBA	(S) mg/l	0.2	1	<0.1	Annexure K of IS-13428.
24	Boron(as B)	mg/l	0.5	1	<0.5(BDL)	IS: 3025(Pt-57)
25	Mineral Oil	mg/I	0.5	No Relaxation	<0.1	IS 3025(Part-39)
26	Phenolic Compound ( as C6H5OH)	mg/l	0.001	0.002	<0.001	IS 3025(Part-44)
27	Cadmium ( as Cd)	mg/I	0.003	No Relaxation	<0.002	3110- B, APHA 23nd Ed2017
28	Cyanide( as CN)	mg/I	0.05	No Relaxation	<0.1	4500- CN-B,C &E, APHA 23nd Ed2017
29	Lead	mg/l	0.01	No Relaxation	<0.01	3110-8, APHA 23nd Ed2017
30	Mercury( as Hg)	mg/I	0.001	No Relaxation	<0.001	3110- 8, APNA 23nd Ed 2017
31.	Nickel (as Ni)	mg/i	0.02	No Relaxation	<0.02	3110- B, APHA 23nd Ed.2017
32.	Residual Free Chlorine	mg/l	0.2	1:0	<0.2	4500-CI-B, APHA 23nd Ed2017
33.	Molybdenum (Mo)	.mg/t	<0.05	0.07	No	3110- B, APHA 23nd Ed.2017
34.	Polynuclear Aromatic Hydi Carbons	mg/I	<0.0001	0,0001	No Relaxation	APHA 6440,23nd Ed.2017
35.	Poly chlorinated biphenyl	mg/l	<0.0001	0.0005	No	APHA 6430,23nd Ed.2017
	- 111		Microbiologic	al Parameters		
86.	Total Coli form	MPN/100ml	E TOTAL STATE OF THE STATE OF T	detectable in any of sample	<1	15 : 1622-1981
	Li Controlle		Physical Co.	detectable in any		

\*\*End of Report\*\* For Shri Om Testing & Rese

ISHWAR BHARDWAJ

Technical Manager Authorized Signatory

(Name, Designation & Signature with Seal)

STRL/LAB/QF/058

Rev.:00.

Worse: (The results indicated only refer to the ceiped samples and issue parameters and do not impose any product. The customer asked for the above tests only

3. This contributes shall not be reproduced whatly or in part without your written consent of the Taboratory.

3. This contributes shall not be used in any adventising media or as evidence in the court of law without prior written connect of the laboratory.

4. This complete received shall be destroyed after 10 days from the date of issue of the cartificate unless openfield otherwise and sample for biological testing will be destroyed after 7 days.



Plot No. 296, 1st FNG Road, Sector-121, Ghari Chaukhandi, Noida - 201301 Mob.: 9821154906, 8076937396, 9971980045, 9990934633 E-mail.: shriomlab@gmail.com, Web.: www.shriomlab.com, www.shriomlab.in

N.A.B.L. Accredited, ISO 9001, ISO 14001 & ISO 45001 Certified Laboratory.

## TEST REPORT

Issued To: LEA Associates South Asia

Pecific Pvt. Ltd.,

Report/Sample No. Date of Sampling ENVW2023040305

Date of Issued in lab :

30.03.2023 03.04.2023

Project Name: Environmental Baseline data collection for "Climate Resilient Brahmputra Integrated Flood and River bank Erosion Risk Management Project (CRBIFERMP)in state of ASSAM

Nature of Sample : Ground Water Customer Ref: No.; NS

Test Started

03.04.2023

Test Completed :

10.04.2023

SAMPLING DETAILS:

Sampling Location

: Vill-Kasarigaon, Div-Morigaon

Sampling Done by Weather Condition : Lab Boy : Clear 5ky

Sample Packing & Marking

Plastic Bottle & Glass Bottle, PD/GW-5 : IS: 3025(P-1) & IS: 1622-1981 (Reaff.2003)

Sampling Protocol Sample Quantity

: 2 L+500 ml

S. No.	Parameters	Unit	Limit (15	-10500:2012)	Results-GW5	Test method
		0 8	Desirable Limit	Permissible Limit	HY .	
(1)	Color	Haten	5	15	<5	IS: 3025(Pt-4)
2	Odour	10	Agreeable	Agreeable	Agreeable	IS: 3025(Pt-5)
3	Taste	100	Agreeable	Agreeable	Agreeable	15: 3025(Pt-8)
4	Turbidity	NTU	1	5	4	IS 3025(Part-10)
5	φH	- 4.	6.5-8.5	No Relaxation	7.20	IS: 3025(Pt-11)
6	Total Hardness (as CaCO3)	mg/I	200	600	134.6	IS 3025(Part-21)
7	Iron (as Fe)	mg/l	1.0	No Relaxation	0.51	3500-Fe- B, APHA 23nd Ed.2017
8	Chlorides (as CI)	mg/l	250	1000	31.2	IS 3025(Part-32)
9	Fluoride (as F )	mg/l	1	1.5	0.39	4500-F-(D),APHA 23" Ed2017
10	TDS	mg/l	500	2000	298.2	IS 3025(Part-16)
11	Calcium(as Ca <sup>2+</sup> )	mg/l	75	200	31.4	IS 3025(Part-40)
3.2	Magnesium (as Mg <sup>2</sup> )	mg/l	30	100	14.2	3500- Mg 8, APHA 23nd Ed2017
13	Sulphate (as SO4)	mg/l	200	400	18.3	IS 3025(Part-24)
14	Nitrate(as NO3)	mg/l	45	No Relaxation	10.4	IS: 3025(Pt-34)
7.00						A STATE OF THE PARTY OF THE PAR

Page No (01 of 02)

For Shri Om Testing & Research Laboratory

Authoritied Steamon (Name, Designation & Signature with Seal)

STRUMAR/GE/058

F#Y.100

Note: 1 The results indicated only refer to the tested samples and duted parameters and to not endurine any product. The customer asked for the above tests only.

2. This certificate shall not be reproduced wholly or as part without prior written consent of the laboratory.

I Principrofituate shall not be used in any advertising moda or as exidence in the court of Law without grior written consent of the laboratory

4. The tumples received shall be destroyed after 10 days from the cisco of issue of the certificate unless specified otherwise and sample for biological tenting will be destroyed after 7 days.



Plot No. 296, 1st FNG Road, Sector-121, Ghari Chaukhandi, Noida - 201301 Moh.: 9821154906, 8076937396, 9971980045, 9990934633 E-mail.: shriomlab@gmail.com, Web.: www.shriomlab.com, www.shriomlab.in

N.A.B.L. Accredited. ISO 9001. ISO 14001 & ISO 45001 Certified Laboratory.

## **TEST REPORT**

Report/Sample No. :

ENVW2023040305

90	Total Chromium (as Cr)	mg/l	0.05	No Park and	<0.01	3110- B, APHA 23nd Ed.2017
15		7.01	- XX	777		
16	Alkalinity as CaCO3	mg/l	200 600		127.4	IS 3025(Part-23)
17	Aluminum (as Al)	mg/l	0.03	0.2	<0.01	IS 3025(Part-55)
18	Total Arsenic(as As)	mg/l	0.01	No Relaxation	<0.01	3110- B, APHA 23nd Ed2017
19	Copper ( as Cu)	mg/l	0.05	1.5	<0.05	3110- B, APHA 23nd Ed2017
20	Manganese ( as Mn)	mg/l	0.1	0.3	<0.01	3110- B, APHA 23nd Ed2017
21	Zinc ( as Zn)	mg/l	- 5	15	0.16	3110- 8, APHA 23nd Ed2017
22	Ammonia (as NH3-N)	mg/l	0.5	No Relaxation	<0,1	4500-NH <sub>2</sub> -B &C, APHA 23 <sup>-4</sup> ED2017
23	Anionic Detergents(as MB	AS) mg/l	0.2	1	<0.1	Annexure K of IS-13428.
24	Boron(as B)	mg/l	0.5	1	<0.5(BDL)	IS: 3025(Pt-57)
25	Mineral Oil	mg/l	0.5	No Relaxation	<0.1	IS 3025(Part-39)
26	Phenolic Compound ( as C6H5OH)	mg/t	0.001	0.002	<0.001	15 3025(Part-44)
27	Cadmium ( as Cd)	mg/I	0.003	No Relexation	<0.002	3110-8, APHA 23nd Ed2017
28	Cyanide( as CN)	mg/l	0.05	No Relaxation	<0.1	4500- CN-B,C &E, APHA 23nd Ed2017
29	Lead	mg/l	0.01	No Relaxation	<0.01	3110- 8, APHA 23nd Ed2017
30	Mercury( as Hg)	mg/l	0.001	No Relaxation	<0.001	3110- B, APHA 23nd Ed. 2017
31.	Nickel (as NI)	mg/i	0.02	No Relaxation	<0.02	3110-B, APHA 23nd Ed.2017
32.	Residual Free Chlorine	mg/l	9.2	1.0	<0.2	4500-CI-B, APHA 23nd Ed2017
33.	Molybdenum (Mo)	mg/l	< 0.05	0.07	No	3110- B, APHA 23nd Ed.2017
林	Polynuclear Aromatic Hyd Carbons	fro mg/l	<0.0001	0.0001	No Relaxation	APHA 6440,23nd Ed.2017
35.	Poly chlorinated biphenyl	mg/I	<0.0001	0.0005	No	APHA 6430,23nd Ed.2017
- Lan			Microbiologic	al Parameters		
36.	Total Coli form	MPN/100ml		detectable in any I of sample	d	15 : 1622-1981
37.	E.Coli	E.coli/100ml		detectable in any i of sample	Absent	15:1622-1981

\*\*End of Report\*\*

For Shri Om Testing & Research 1 Page No. (02 of 02)

WHWAR BHARDWAJ Authorized Signatory

(Name, Designation & Signature with Seal)

STRL/LAR/CIF/USB

Rev. 100

Note: 1 The results indicated only refer to the tested samples and hated parameters and do not endorse any product. The customer raked for the above tests only.

2. This committee that not be reproduced whichly or in part without prior writtee consent of the laboratory.

3. This committee that not be reproduced whichly or in part without prior writtee consent of the laboratory of the laboratory.

3. This committee that not be used in any advirousing media to as embedies in the court of law without prior written consent of the laboratory.

4. The samples received shall be destroyed after 30 days from the date of issue of the constitute unless specified otherwise and sample for biological feeling will be destroyed after 7 days.

## Soil Test Report - Morigaon



## I OM TESTING & RESEARCH LABORATORY

Ptot No. 295, 1st FNG Road, Sector-121, Ghari Chaukbandi, Noida - 201301 Mab.: 9821154906, 8076937396, 9971980045, 9990934633 E-mail.; shriomlab@gmail.com, Web.: www.shriomlab.com, www.shriomlab.in

N.A.B.L. Accredited, ISO 9001, ISO 14001 & ISO 45001 Certified Laboratory.

## TEST REPORT

Issued To	LEA Associate South Asia Pacific Pvt. Ltd.	Report No	ENVS2023040304	
		Date Of Sampling	30,03.2023	
		Date of Issue in lab	03.04.2023	
Project Name	Environmental Baseline data collection for "Climate Resilient Brahmputra Integrated Flood and River bank Erosion Risk Management Project (CRBIFERMP)in state of ASSAM	Test Started On	03,04,2023	
Nature of the Sample	Soil	Testing Completed on	10.04,2023	

Sampling Details:

Sampling Method

Type of Sample

Location of Sampling Point **Environmental Conditions** 

Average Temperature Degree Celsius

Sampling Done by

SOP/SOIL/001

Soil

VILL-Kasarigaon, Div-Morigaon

Normal 1 28.2

: Lab Boy

TEST REPORT

S. No.	Parameters +	Units	Results	Test Method
	Physical Characteristics			
1.	Culour		Brownish Grey	STRL/STP/SOIL/01
2	Textural class		Clay Loam	IS27720 (P-4), 1985 (Reaff: 2015)
3.	Bulk Density	gm/cm3	1.24	IS 14765; 2000, RA 2010
4.	Water Holding Capacity	1/6	29.2	STRE/STP/SOIL/01
	Particle Size Distribution			
7:	Sand	96	46.3	1527720 (P-4), 1985 (Reaff: 2015)
8	Sili	%	19.2	(\$27720 (P-4), 1985 (Reaff: 2015)
9.	Chy	56	34.5	1527720 (P-4), 1985 (Reaff: 2015)

For Shri Om Testing & Research Laboratory

Authorised Signatory (Name, Designation & Signature with Seal)

STRL/LAB/QF/058

Rev.:00

Note: 1. The results indicated only refer to the tested samples and listed parameters and do not endorse any product. The customer asked for

2. This certificate shall not be reproduced wholly or in part without prior written consent of the laboratory.

3. This certificate shall not be used in any advertising media or as evidence in the court of Law without prior written consent of the laboratory

4. The samples received shall be destroyed after 30 days from the date of issue of the certificate unless specified otherwise and sample for biological testing will be destroyed after 7 days of testing.



Plot No. 296, 1st FN6 Road, Sector-121, Ghari Chaukhandi, Noida - 201301 Mob.; 9821154906, 8078937396; 9971980045, 9990934633 E-mail.; shriomlab@gmail.com, Web.; www.shriomlab.com, www.shriomlab.in

N.A.B.L. Accredited, ISO 9001, ISO 14001 & ISO 45001 Certified Laboratory.

## TEST REPORT

	Chemical Characteristics			Chemical Characteristics
10.	pH (1:2 Suspension)	200	6.20	IS: 2720 (part-26),1987 (Reaff:2011
11	Electrical Conductivity (1:2)	jumbos/cm	438.1	IS: 14767(2000), RA 2016
12.	Organic Matter	56W/W	3.62	STRL/STP/SOIL/01
13;	Exchangeable Calcium	mg/kg	2168.4	15 2720 (Part 24): 1976, RA 2010
14.	Exchangeable Magnesium	mg/kg	764,2	IS 2720 (Part 24): 1976, RA 2010
15	Copper	nrg/kg	12.1	IS 2720(Part-27): 1977,
16	Nickel	mg/kg	9.3	IS 2720(Part-27): 1977,
17	Chromium	mg/kg	18.3	IS 2720(Part-27): 1977,
18:	Iron	mg/kg	162.6	15 2720(Part-27): 1977,
19	Lead	mg/kg	1,6	1S 2720(Part-27): 1977,
20.	Sulphate	mg/kg	12.7	IS 2720(Part-27): 1977,
	Available Nutrients (Kg/Ha)	FEBRUARY 7		
21.	Nitrogen (as N)	Kg/Ha	316,6	18:10158:1982, RA 2009
22,	Phosphorous	Kg/Ha	128.3	IS:10158:1982, RA 2009
23,	Exchangeable Potassium	Kg/IIa	88.2	STRL/STP/SOIL/01

""End of Report"

For Shri Om Testing & Research Laboratory

ISHWAR BHARDWAJ Technical Manager

Authorised Signatory

(Name, Designation & Signature with Seal)

STRULAB/OF/058

Rev::00

Note: 1. The results indicated only refer to the tested samples and listed parameters and do not endorse any product. The customer asked for the above tests only.

2. This certificate shall not be reproduced wholly or in part without prior written consent of the laboratory.

3. This certificate shall not be used in any advertising media or as evidence in the court of Law without prior written consent of the laboratory

4. The samples received shall be destroyed after 30 days from the date of issue of the certificate unless specified otherwise and sample for biological testing will be destroyed after 7 days of testing.

Appendix 9: Summary of Stakeholder Consultations including Attendance Sheets


SI. No.	Name of Subproject	Date	Place	Group Type	No of	Female	Male	Topic of Discussion		Outcome
1		11 <sup>th</sup> April, 2023	Khatani	Local Women Group	17	12	5		0	They welcome the project. They express that the work is necessary. It should be done urgently as they have loss their
2			Borhollaw kanda	Local Community	12		12		0	agriculture land every year because of erosion.  According to the participants there is no wild animal movement in the area.
3			Borhollaw kanda	Young People, Female	13	13		<ul> <li>Brief introduction about the Project.</li> <li>Possible environmental Impact due to the project</li> <li>Wild Animal Movement</li> <li>Challenges during flooding season</li> </ul>	0	During flood they have to face many difficulties as during flood their house get effected (Sometimes 50% of the
4	Morigaon,		Mohmari Pathar	Adult Women	13	13				temporary camp with children and livestock Because of continuous erosion by the Brahmaputra River their agricultural
5	Subproject	18 <sup>th</sup> April, 2023	Tangaguri Kachari Basti	Young People, Male	11		11		0	
6			Tangaguri Kachari Basti	Adult Women	11	11			0	land has eroded and some family become landless. Because of that they have to change their profession from agriculture to daily wage labor. Many youth and men from the village migrated to city (within the state or in other state) in the search of work. Dolphins are reported in river on during flooding/Monsoon season

Source: LASA, 2023

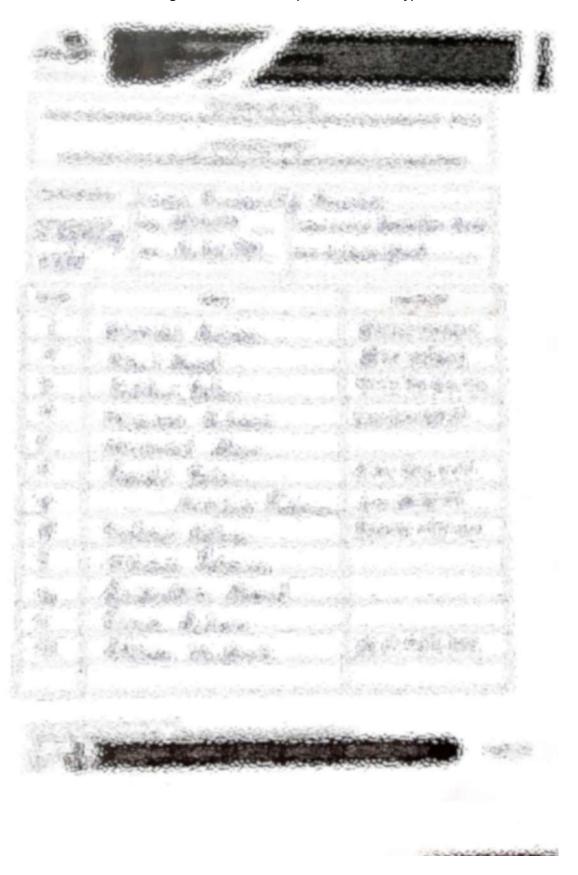
## **CONSULTATION ATTENDANCE**

(attendance sheets are intentionally reduced with resolution quality to hide personal details)


## Village Khatani (Local Community)




## Village Borhollawkanda (Local Community)




Villaage Borhollawkanda (Young People, Female)




Village Mohmari Pathar (Adult Women)



Village Tangaguri Kachari Basti (Young People, Male)



Village Tangaguri Kachari Basti (Adult Women)



## **Consultation Photographs**







**Informal Consultations with Locals** 





## **INSTITUTIONAL CONSULTATION PHOTOGRAPHS**



Consultation with Mr. Biren Baishya, GIS Expert, Assam State Disaster Management Authority.



Consultation with Dr. Kuladip Sarma (assistant professor) Depertment of Zoology, Gauhati University.



Consultation with Dr. Niraj Agarwala (Assistant Professor) Department of Botany Gauhati University



Consultation with Sri Sandeep Kumar, IFS (Principal Chief Conservator of Forest (Biodiversity), Assam)



**Consultation with Range Officer, Morigaon Forest Division** 



Consultation with M. D Adhikary, Sr. Env. Scientist, Head Water Section, Pollution Control Board Assam



Consultation with Shri Ajim Ahmed, Pest Surveillance Officer, Department Of Agriculture & Horticulture, Directorate Of Agriculture, Government Of Assam



Consultation with Shri Apurba Kumar Das, Joint Director of Fisheries, FFDA, Directorate of Fisheries,

## **Appendix 10: Annual Environmental Monitoring Report Format**

## I. INTRODUCTION

- Overall project description and objectives
- Environmental category as per ADB Safeguard Policy Statement, 2009
- Environmental category of each subproject as per national laws and regulations
- Project Safeguards Team

Name	Designation / Office	Email Address	Contact Number
1. PMU			
2. PIUs			
3. Consultants			
		·	

- Overall project and sub-project progress and status
- Description of subprojects (package-wise) and status of implementation (preliminary, detailed design, on-going construction, completed, and/or O&M stage)

Package Number	Components/ List of Works	<u> </u>	Contract Status (specify if under bidding or contract awarded)	Expected Completion Date
		O&M) <sup>a</sup>		
	· · · · · · · · · · · · · · · · · · ·			

a- If on-going construction, include %physical progress and expected date of completion.

## II. COMPLIANCE STATUS WITH NATIONAL, STATE OR LOCAL STATUTORY ENVIRONMENTAL REQUIREMENTS

Package No.	Subproject Name	Environmental Requirements <sup>a</sup>	Status of Compliance <sup>b</sup>	Validity if obtained <sup>c</sup>	Action Required	Specific Conditions that will require environmental monitoring as per Environment Clearance, Consent / Permit to Established

a- All statutory clearance/s, no-objection certificates, permit/s, etc. should be obtained prior to award of contract/s. Attach as appendix all clearance obtained during the reporting period.

- c- Specify if obtained, submitted and awaiting approval, application not yet submitted.
- d- Example: Environmental Clearance requires ambient air quality monitoring, Forest Clearance/Tree-cutting Permit requires 2 trees for every tree, etc.

b- Specify status of compliance (e.g. nvironmental clearance? Permit/consent to establish? Forest clearance? etc.)

#### III. COMPLIANCE STATUS WITH ENVIRONMENTAL LOAN COVENANTS

No. (List schedule and paragraph number of Loan Agreement)	Covenant	Status of Compliance	Action Required

# IV. COMPLIANCE STATUS WITH THE ENVIRONMENTAL MANAGEMENT PLAN (REFER TO EMP TABLES IN APPROVED IEE/s)

- Confirm if IEE/s require contractors to submit site-specific EMP/construction EMPs. If not, describe the methodology of monitoring each package under implementation.
- Identify the role/s of Safeguards Team including schedule of on-site verification of reports submitted by consultants and contractors.
- For each package, provide name/s and contact details of contractor/s' nodal person/s for environmental safeguards.
- Include as appendix all supporting documents including <u>signed</u> monthly environmental site inspection reports prepared by consultants and/or contractors.
- With reference to approved EMP/site-specific EMP/construction EMP, complete the table below

## **Package-wise Implementation Status**

			Final IEE based on Detailed Design					
Package Number	Component	Design Status (Preliminary Design Stage/ Detailed Design Completed)	Not yet due (detailed design not yet completed)	Submitted to ADB (Provide Date of Submission)	Disclose d on project website (Provide Link)	Final IEE provided to Contractor/ s (Yes/No)	Site-specific EMP (or Construction EMP) Approved by Project Director? (Yes/No)	Remarks

- Provide the monitoring results as per the parameters outlined in the approved EMP (or site-specific EMP/construction EMP when applicable).
- In addition to the table on EMP implementation, the main text of the report should discuss in details the following items(but not limited to):
  - a. Confirm if any dust was noted to escape the site boundaries and identify dust suppression techniques followed for site/s.
  - b. Identify muddy water was escaping site boundaries or muddy tracks were seen on adjacent roads.
  - c. Identify type of erosion and sediment control measures installed on site/s, condition of erosion and sediment control measures including if these were intact following heavy rain;
  - d. Identify designated areas for concrete works, chemical storage, construction materials, and refuelling. Attach photographs of each area.
  - e. Confirm spill kits on site and site procedure for handling emergencies.
  - f. Identify any chemical stored on site and provide information on storage condition. Attach photograph.
  - g. Describe management of stockpiles (construction materials, excavated soils, spoils, etc.).

Provide photographs.

- h. Describe management of solid and liquid wastes on-site (quantity generated, transport, storage and disposal). Provide photographs.
- i. Provide information on barricades, signages, and on-site boards. Provide photographs.
- j. Provide information on checking if there are any activities being under taken out of working hours and how that is being managed.

## **Overall Compliance with CEMP/EMP**

No.	Sub-Project Name	EMP/ CEMP Part of Contract Documents (Y/N)	CEMP/ EMP Being Implemented (Y/N)	Status of Implementation (Excellent/ Satisfactory/ Partially Satisfactory/ Below Satisfactory)	Action Proposed and Additional Measures Required

## V. APPROACH AND METHODOLOGY FOR ENVIRONMENTAL MONITORING OF THE PROJECT

Brief description on the approach and methodology used for environmental monitoring	of	each
subproject		

# VI. MONITORING OF ENVIRONMENTAL IMPACTS ON PROJECT SURROUNDINGS (ambient air, water quality and noise levels)

Brief discussion on the basis for monitoring	
Indicate type and location of environmental parameters to be monitored	
Indicate the method of monitoring and equipment to be used	
Provide monitoring results and an analysis of results in relation to baseline data statutory requirements	and

As a minimum the results should be presented as per the tables below.

## **Air Quality Results**

Site No.	Date of Testing	Site Location	Parameters (Governr Standards)		
			PM10 µg/m₃	SO2 µg/m₃	NO2 µg/m₃

## **Water Quality Results**

				Parameters (Government Standards)					
S	Site No.	Date of Sampling	Site Location	рН	Conductivity µS/cm	BOD mg/L	TSS mg/L	TN mg/L	TP mg/L

## **Noise Quality Results**

Site No.	Date of Testing	Site Location	LA <sub>eq</sub> (dBA) (Government Standard)		
			Day Time	Night Time	

<sup>\*</sup>Note: add more tables to show results of other monitoring activigties.

# Summary of Environmental Monitoring Activities (for the Reporting Period)<sup>a</sup>

Impacts (List from IEE)	Mitigation Measures (List from IEE)	Parameters Monitored (As a minimum those identified in the IEE should be monitored)	Method of Monitoring	Location of Monitoring	Date of Monitoring Conducted	Name of Person Who Conducted the Monitoring
Design Phase						
Pre-Construction F	Phase	,				
Construction Phas	e					
Operational Phase						

<sup>&</sup>lt;sup>a</sup> Attach Laboratory Results and Sampling Map/Locations

#### VII. GRIEVANCE REDRESS MECHANISM

Provide information on establishment of grievance redress mechanism and capacity of grievance redress committee to address project-related issues/complaints. Include as appendix Notification of the GRM (town-wise if applicable).

Complaints Received during the Reporting Period. Provide information on number, nature, and resolution of complaints received during reporting period. Attach records as per GRM in the approved IEE. Identify safeguards team member/s involved in the GRM process. Attach minutes of meetings (ensure English translation is provided).

## VIII. SUMMARY OF KEY ISSUES AND REMEDIAL ACTIONS

Summary of follow up time-bound actions to be taken within a set timeframe.

#### **APPENDIXES**

- Photos
- Summary of consultations
- Copies of environmental clearances and permits
- Sample of environmental site inspection report
- Other

## **Appendix 11: Contractor's Monthly Environmental Monitoring Report Format**

Project Name:
Contract Agreement No:
{Project Name, Contract Package / Lot}
Reporting Period {Month Year}
Submission Date: {Day Month Year}
Executing Agency:
Submitted by: Contractor's Name
Red text serves as guide for report preparation, please delete it when the report is finalized}

**TABLE OF CONTENTS** 

**LIST OF FIGURES** 

**LIST OF TABLES** 

**LIST OF ANNEXURES** 

## **ABBREVIATIONS**

Abbreviations Full Form Abbreviations Full Form

#### 1. Introduction

{Please provide a brief in 2-3 paragraphs.}

{Succinctly convey the details of the contract package, details of construction camps and other temporary facilities}

{Highlight any unanticipated impacts in relation to change in the project scope, locations or alignments of components no matter how minor the contractor considers they may be, construction methods, and/or implementation schedule during the reporting period, if none confirm this.}

{Describe the implementation stage reached (design, pre-construction, construction, commissioning) and the % progress, main project activities and milestones achieved during the reporting period. Report on updates to IEE/EMP that were required during the reporting period, status of delivery of documents, permissions received, required amendments, consultation and disclosure undertaken etc.}

{Include table and/or organogram of environmental safeguards staffing at contractors/subcontractors and relationships between subcontractors, etc. Highlight any changes in the project organization and environmental safeguards staffing during the reporting period, if none confirm this}

**Table X-1: Details of Contract** 

SI. No.	Contract	Details of Work	District	Contract Amount	Appointed Date	Expected Date of Completion
1						

Source: Contract Agreement

Figure X-1: Location Map

Table X-2: Proposed Interventions / Summary of Construction Work Package X

Particulars	Details	Progress Status
		-
		-
		-
		-
		-
		-

#### Source:

## 2. Project Progress

The contract for was signed on xxx & the xx% physical progress achieved. Details of current progress of works are presented in table below:

Table X-3: Progress of Work Up to Month Year

SI. No.	Description	Contract Package xxxx			
1	Financial progress				
а	Mobilization Advance	Rs. xxx Crores up to date payment Certified			
b	Mobilization Advance Recovery  Up to date recovered till end of xxx is xxx, as it is a stage payment of xx%				
С	Stage Payment	Up to date Amount certified up to xxx is Rs. xxx Crores out of xxx Crores (xxx %)			
2	Pre-Construction Activities				
а	Tree Cutting (if required)				

SI. No.	Description	Contract Package xxxx				
b	Electric Pole Erection / Shifting (if involved)					
С	Applicable Insurances	<ul> <li>Submitted by as per provision of contract</li> <li>Employee Compensation Insurance valid till xxx</li> <li>Contractor's All Risk Insurance Policy (CAR) valid till xxx</li> <li>Professional Indemnity Insurance policy valid till xxx</li> </ul>				
3	Design Review					
а	Plan & Profile drawings for xxx	<ul> <li>Submitted by vide letter no. xxx dated xxx</li> <li>Finalized for: xxx</li> <li>Approved vide letter no. xxx dated xxx</li> </ul>				
b	Plan & Profile drawings for xxx	<ul> <li>Submitted by vide letter no. xxx dated xxx</li> <li>Finalized for: xxx</li> <li>Approved vide letter no. xxx dated xxx</li> </ul>				
С	Plan & Profile drawings for xxx	<ul> <li>Submitted by vide letter no. xxx dated xxx</li> <li>Finalized for: xxx</li> <li>Approved vide letter no. xxx dated xxx</li> </ul>				
5	ЕМР	<ul> <li>Site specific EMP submitted vide letter no. xxx dated xxx</li> <li>Approved vide letter no. xxx dated xxx</li> </ul>				
6	QAP & Work Programme	<ul> <li>QAP submitted by vide letter no. xxx dated xxx</li> <li>Reviewed and approved vide letter no. xxx dated xxx</li> </ul>				
7	Plant Status					
а	xxx Plant (Hot mix, batching, crusher etc.)	<ul> <li>Intimation of plant submitted vide letter no. xxx dated xxx</li> <li>Installation and calibration completed and production started on xxx</li> </ul>				
b	xxx Plant (Hot mix, batching, crusher etc.)	<ul> <li>Intimation of plant submitted vide letter no. xxx dated xxx</li> <li>Installation and calibration completed and production started on xxx</li> </ul>				
8	Civil work					
Α	Survey Work					
а	NGL	xxx % completed				
b	OGL	xxx % completed				
С	TBM Fixing	• xxx % completed				
9	Milestone I	<ul><li>Milestone date is to be achieved on xxx</li><li>xxx Works xxx% Completed</li></ul>				
10	Milestone II	<ul><li>Milestone date is to be achieved on xxx</li><li>xxx Works xxx % Completed</li></ul>				
11	Milestone III	<ul><li>Milestone date is to be achieved on xxx</li><li>xxx % Completed</li></ul>				
12	Milestone IV	Milestone date is to be achieved on xxx				
13	Milestone xxx	Milestone date is to be achieved on xxx				
14	Physical Progress (%)	• xxx %				

## Source:

## 3. Site Visits & Review Meetings by Client

{Please provide a brief in one – two paragraphs}

## 4. EHS Setup / Organization Chart

{Please provide a brief in one – two paragraphs}

Figure X-2: Organization Chart of EHS Team

Table X-4: Environmental, Health & Safety Staff

Nam e	Designatio n	Locatio n	Mobil e	Email addres s	Mobilizatio n Date	Demobilizatio n Date	Total Days Absen t in last month	Total present (Months
·								
·								
·								

### 5. Compliance on Environment, Health & Safety Safeguards

## 5.1 Camp Details

{xxx camps, xxx separate labor / operator's camps besides xxx temporary labor camps for the project have been established. The details of the plants in the camps are given below:}

Table X-5: Details of Camps Established as on Month & Year

SI. No.			Plants	Unit	Capacity	Clearance	Remarks
1							
2							

#### Source:

Table X-6: Details of Labor Camps Established as on Month Year

SI. No.	Camp No.	Camp Location	Occupant (No.)	Grade	Facilities
1					<ul><li>Toilets: XX No.</li><li>Lodging: XX No.</li></ul>
					<ul><li>Kitchen XX No.</li><li>Toilets: XX No.</li></ul>
2					<ul><li>Lodging: XX No.</li><li>Kitchen XX No.</li></ul>
3					<ul><li>Toilets: XX No.</li><li>Lodging: XX No.</li></ul>
					Kitchen XX No.     Toilets: XX No.
4					<ul><li>Lodging: XX No.</li><li>Kitchen XX No.</li></ul>
5					Toilets: XX No.
					<ul><li>Lodging: XX No.</li><li>Kitc`hen XX No.</li></ul>

#### Source:

#### 5.2 Compliance to Environmental Management Plan

{With reference to the EMP of the project, include a table following sample table below with the compliance status during the reporting period, with sufficient details (evidence) to show how compliance was achieved, or corrective action to be taken if there was non-compliance including timeline and budget}

{Flag if previous environmental monitoring report(s) included corrective action plan, if it did details of that corrective action plan should be incorporated into the EMP table and compliance status reported}

{Provide explanations of any instances where performance standards were temporarily exceeded during the reporting period, along with details of any response taken to rectify the exceedance once identified, even if at the end of the reporting period the project is deemed as being compliant}

{Copies of clearances, CEMP, construction method statements, and other documentation produced in accordance with EMP during the reporting period should be included as an appendix}

Table X-7: Status of EMP as of Month Year

ce) to show apliance was d; or explain ective action ken if there accompliance and timeline budget}

## 5.3 Status of National / State/ Local Statutory Environmental Requirements

{Status of compliance and further action to ensure ongoing compliance; if there is partial or no compliance recommendations for corrective action are required. Provide explanations of any instances where the requirements of regulations or agreements were breached along with details of responses taken to rectify the breach once identified. Include all the applicable National Regulations and International Agreements following the sample table below attaching copy of the consents/license in the period they were obtained}

Table X-8: Status of Legal Compliance as of Month Year

SI. No.	Activities	Statutory Authority		Yes, No or al only)	Expiry Date	Remarks	
NO.		Authority	Applied	Applied Obtained			
1	Camp Layout Plan	Engineer			-		
2	NOC letter	District Commissioner			1		
3	Storage, Handling, and Transport of Hazardous Materials	State Pollution Control Board				Consent No. xxx dated xxx	
4	Labor License	Labor Commissioner				Consent No. xxx dated xxx	
5	Withdrawal of Ground Water for Construction	Ground Water Board				Consent No. xxx dated xxx	
6	Registration of Vehicles & PUC	Motor Vehicle Department				-	
7	Debris Disposal Sites	Gram Panchayat				Consent No. xxx dated xxx	
8	Any other clearances / permits / NOCs						

Source: EPC Contractor

#### 5.4 Spoil Disposal Sites & Utilization of Construction Wastes

{Please provide a brief in 2-3 paragraphs. Provide not more than 4 photographs showing before & after scenario}

Figure X-3: Some Photographs of Spoil Disposal Sites

## 5.5 Environmental Supervision and Monitoring Results

{With reference to the contract budget earmarked for EMP (if any) summarize details of budget allocated and the current spend profile}

Table X-9: Status of Budget allocated for EMP and spent as of Month Year

Activity	Allocated Budget (INR)	Budget Spent (INR	% Spent	Remarks
Total				

## 5.6 Environmental Pollution Monitoring

{Please provide a brief in one – two paragraphs. Provide not more than 1 photograph at each site for each activity}

{Environmental monitoring results – summarize in a table the reporting period's quantitative monitoring activities and data obtained in accordance with the Environmental Monitoring Plan (EMoP) of the project. Provide explanations of any instances where performance standards were exceeded along with details of responses taken to rectify the exceedance once identified. Attach survey reports}

Typically, this section will include the results of:

- Flora and fauna surveys
- Air quality surveys
- Noise and vibration surveys
- Water quality surveys

{Indicate monitoring locations using a map or plan with grid coordinates, dates, times, duration of samples as applicable, weather conditions as applicable, parameters measured, equipment used, standards, tests, and limits used etc.}

{Corrective actions with timeline and budget are required to ensure any exceedances will be prevented in the future}

{Calibration and QA certifications of monitoring equipment and laboratories analyzing samples should be included as an appendix}

Figure X-4: Photographs Environmental Monitoring

**Table X-10: Ambient Air Quality Monitoring Results** 

Name of compling site	Geo-		Parameters					
Name of sampling site	Coordinates	PM <sub>10</sub>	PM <sub>2.5</sub>	SO <sub>2</sub>	NO <sub>2</sub>	СО	Lead	
Location xx								
Location xx								
Location xx								
Location xx								

Name of compling site	Geo-	Parameters						
Name of sampling site	Coordinates	PM <sub>10</sub>	PM <sub>2.5</sub>	SO <sub>2</sub>	NO <sub>2</sub>	СО	Lead	
Stack emission of DG Location xx (xx KVA)								
Stack emission of DG Location xx (xx KVA)								
National Ambient Air Quality Standards <sup>64</sup>		100	60	80	80	4	1	
Emission Limits for Diesel generator set up to 800 kW <sup>65</sup>		0.2		•	4	3.5	•	

## Source:

**Table X-11: Ambient Noise Quality Monitoring Results** 

Name of sampling	Geo Coordinates	Parameters			ional dards	Domosko
site		Leq (Day)	Leq (Night)	Day time	Night time	Remarks
Location xx						
Location xx						
Location xx						
Location xx						
DG at Location xx						
DG at Location xx			•		•	

## Source:

**Table X-12: Drinking Water Quality Monitoring Results** 

Parameters			Location				andards (IS :2012)
Parameters	Location xx	Acceptable Limit	Permissible Limit				
Color						5 max.	15 max.
Odor						Agreeable	Agreeable
Turbidity						1 max.	5 max.
рН						6.5 – 8.5	No Relaxation
Total Dissolved Solids						500 max.	2000 max.
Total Hardness (CaCO <sub>3</sub> )						200 max.	600 max.
Total Alkalinity (CaCO <sub>3</sub> )						200 max.	600 max.
Chloride (CI)						250 max.	1000 max.
Fluoride (F)						1.0 max.	1.5 max.
Sulphate (SO <sub>4</sub> )						200 max.	400 max.
Nitrate (NO <sub>3</sub> )						45 max.	No Relaxation
Iron (Fe)						0.3 max.	No Relaxation
Lead (Pb)						0.01 max.	No Relaxation
Zinc (Zn)						5 max.	15 max.

National Ambient Air Quality Standards, Notification dated 16<sup>th</sup> November 2009
 Environment (Protection) (Third Amendment) Rules, 2013 dated 11<sup>th</sup> December 2013, G.S.R. 771(E)

Parameters			Location			National Standards (IS 10500:2012)		
r arameters	Location xx	Acceptable Limit	Permissible Limit					
Total Chromium (Cr)						0.05 max.	No Relaxation	
Copper (Cu)						0.05 max.	1.5 max.	
Calcium (Ca)						75 max.	200 max.	
Magnesium (Mg)						30 max.	100 max.	
Manganese (Mn)						0.1 max.	0.3 max.	
Total Arsenic (As)						0.01 max.	0.05 max.	
Total Coliform						Should be absent	No Relaxation	
E. Coli						Should be absent	No Relaxation	

Source:

## 5.7 Supply & Status of PPE

The details of the PPEs are given in table below:

Table X-13: Status of PPEs on Month Year

SI. No	PPE	Opening Stock	Distributed	Closing Stock	Ordered
	Helmets – Laborers (Yellow)				
	Helmets – Supervisors (color)				
	Helmets – Engineers (color)				
	Helmets – EHS (Green)				
	Helmets – Visitors (color)				
	Helmets – Others (color)				
	Gloves				
	Masks				
	Goggles				
	Safety Shoes				
	Gum boots				
	Safety Tackles				
	Safety Jacket – Laborers (color)				
	Safety Jacket - Engineers (color)				
	Safety Jacket – Others (color)				
	Others, please specify				

Source:

## 5.8 Medical Facilities

Please provide details of the medical facilities including first aid and hospitals in one – two paragraphs.

Table X-14: Details of First Aid / Medical Room on Month Year

SI. No	Camp	Size (m²)	No. of First Aider	No. of Beds	Capacity to Treat (No. of Laborers that can be treated)	Compliant with Labor laws
						Yes/No

Table X-15: Details of First Aider as on Month Year

SI. No	Camp	Name	Qualification	Years of Experience	Deployment Date	Employment Status

## Table X-16: Details of Hospitals & Doctors tied up with as on Month Year

	SI. No	Name	Location	Distance from Site	MoU Number	Date of MoU	Facilities offered	Expiry Date
ſ								

#### Table X-17: Details of First Aid Boxes in Project Site as on Month Year

SI. No	Location	Size of Box	Date of last Inspection	Inspected by (Name & Designation)	Status of Inspection

## Table X-18: Details of Ambulances in Project Site as on Month Year

SI. No	Location	Vehicle Type	Vehicle Number	Date of last Inspection	Inspected by (Name & Designation)	Status of Inspection	Fitness Certificate Status
		•			_	·	

Figure X-5: Photographs of Medical Facilities in camp sites

Not more than 6 photographs

Figure X-6: Photographs of Ambulances in Camp Sites

Not more than 4 photographs

## 5.9 EHS Trainings

Please provide a table/para showing the details of the trainings that are to be conducted as per EPC contract. Details shall include name of training and frequency. The list of attendees to be provided in the annex.

The following programs were conducted during the reporting period:

Table X-19: Training Programs Conducted during Reporting Period

SI. No	Date	Program Name	Type of Program	Location	No. of Attendees	Faculty/Trainer

Figure X-7: Some Photographs of EHS Training Programs

## 5.10 AIDS & COVID 19 Awareness Camps

The following programs on COVID, 19 HIV/AIDS were conducted during the reporting period:

### Table X-20: AIDS & COVID 19 Awareness Programs Conducted during Reporting Period

SI. No	Date	<b>Program Name</b>	Type of Program	Location	No. of Attendees	Faculty/Trainer

Figure X-8: Some Photographs of Awareness Programs

## 5.11 COVID 19 Response & Mitigation (if Relevant during reporting period)

Single Paragraph on steps taken, Any Cases of COVID amongst workers etc.

#### 6. Compliance on Labor

The details on the compliance of labor are given in sections below

#### 6.1 Labor Details

Table X-21: Labor Details as on Month Year

SI.	Time	Number			Camp	Employment Type		
No	Туре	Local	Outsider	Total	Location	Casual	Outsourced	Permanent
	Unskilled							
	Semi-							
	skilled							
	Skilled							
	Total							

#### 6.2 Accident Record

{If there was any near-miss or accident, illness, or other occupational or community health and safety related incident during the reporting period (or a previously reported incident with ongoing rectification) report following the sample table below. Include as appendices work safety checklists, incident reports, and other relevant supporting documents. If no incidents, please confirm}

- Total Man hours preceding month: xx
- Total Man hours in reporting month: xx
- Total Man hours in project till the end of present month: xx
- Total Safe Man hours preceding month: xx
- Total Safe Man hours in reporting month: xx
- Total Safe Man hours in project till the end of present month: xx
- No. of accidents in reporting month: xx
- Total Accidents in project: xx
- No. of incidents in reporting month: xx
- Total Accidents in project: xx
- Total near misses in reporting month: xx
- Total near misses in Project: xx
- Any other points: xx

Table X-22: Safety Details on Month Year

Frequency	Severity	Risk	Risk Index	Accident	Incident	Frequency of First Aid Case
Rate	Rate	Index	Factor	Rate	Potential Rate	

Table X-23: Accident Details as on Month Year

First Aid Cases	Accidents	Fatality	Incidents	Near Miss	Dangerou s Occurrenc	Unsafe Acts Observed	Complian ce %	Man- hours worked	Man- day Iost	Safe Man hours

Table X-24: Safety Details on Month Year

Frequency Rate	Severity Rate	Risk Index	Risk Index Factor	Accident Rate	Incident Potential Rate	Frequency of First Aid Case

Table X-25: Accident Details as on Month Year

|--|

## 7. Meaningful Consultation

{Meaningful consultation – report on any ongoing consultation undertaken, and main issues raised by consultees; detailed consultation records should be included as an appendix. If no ongoing consultation, please confirm}

Table X-26: Consultations in Month Year

Date	Format/Venue	Participants (Occupation, M/F)	Main Issues Raised	

#### 8. Grievance Redressal

{If there was any grievance or complaint, regardless informal or minor, during the reporting period (or previously reported complaint with ongoing rectification) provide the corrective action taken following the sample table below. Detailed grievance records and response reports should be included as an appendix}

#### {A paragraph on:

- · Procedure for redressal
- No. of grievances received and type
- Status of grievances}

Table X-27: Grievances details as on Month Year

Grievances Received		Grievances Sta	atus of last Month	Total till Date Grievances Status		
Last Month Total till Date		Open Closed		Open	Closed	

Table X-28: Status of Grievances on Month Year

Complainant/s or Affected Persons	Location/s and Date/s of Complaint	Description of Grievance/Complaint	Timeline*	Time-bound Corrective Action

<sup>\*</sup> To be solved within 2 weeks

## 9. Follow up Actions & Conclusions

{Summarize the contract's environmental performance during the reporting period based on the previous sections and, if any non-compliance identified, provide detailed recommendations including responsibilities, timeliness and budget for the preparation and completion of corrective action}

{If non-compliance is major or not readily addressed then a separate corrective action plan may need to be prepared. For minor and readily addressed non-compliances the corrective action plan can be incorporated into this final section of the environmental monitoring report following the sample table below}

Table X-29: Follow up actions as on Month Year

Non- compliance	Corrective Action to be Taken	Responsibility	Timeline	Budget

## **APPENDICES**

**Photographs** {Include relevant photographs of the project site and project area of influence taken during the reporting period to provide evidence of compliance and/or non-compliance. For each photo, provide a caption with description of what it illustrates, accurate location, and date taken}

## Supporting Documents (E.g.,

- Maps and plans
- Checklists and reports
- Permits/Clearances/NOCs obtained in Last Month and documentation
- Training records
- Detailed monitoring data, laboratory results etc.
- Calibration and QA certificates
- Consultation records
- Meeting agendas and attendance records
- Grievance records
- Environment, health and safety reports
- EHS Correspondences in Last Month

## **Appendix 12: Sample Chance find Protocol**

#### Introduction

There are possibility of any chance finds (artefacts) recovery during excavations. Contractors working must take additional care not to destroy or damage historic features during excavations. There may be many buried historic features in heritage towns such as – idols, toys, wells, ancient drains, remains of buildings, other walls, grain pits, etc. Every care must be made not to destroy these during excavations.

Excavator drivers need to be instructed to be aware of hitting buried features and that they must be investigated before continuing work. When features are encountered during mechanical excavation, work should stop and the PIU/Consultants engineers must be informed immediately so that they can be inspected at the first opportunity.

When historic features such as walls, brick constructions and other features are encountered during excavation the excavation must be stopped immediately and the PIU/Consultants must be informed immediately.

**Contractors' instruction**: As soon as contractor recovers any chance find during any excavation works for pipe laying, they should immediately inform PIU/Consultant present in town about the chance find recovery. Immediately stop the excavation activity near point of recovery. After PIU / consultants engineers come at site, contractor should follow cleaning and photography in supervision of PIU/Consultant engineers.

**Cleaning** - When a feature/chance find is discovered it must be defined by careful cleaning. Roots must be removed and dirt must be carefully cleaned away. The section or trench base should also be cleaned back for a little distance around the feature.

**Record photography** – When the feature is clean good photography should be taken – vertical and face-on shots and a few general shots of the feature, also showing its position in relation to surrounding features, buildings, etc. The photographed should be catalogued (date, location, direction of shot)

**Drawn record** - When features/chance finds are revealed a drawn record should also be made.

- a. General location record measuring its position and orientation within the protected site / in relation to surrounding structures
- b. Record drawings detail drawings made in plan and section/profile. The extent (edges) of the feature should be drawn and the level of the existing ground surface and the top and base of the feature should be recorded. These levels should be marked on the drawings. The drawings should include detail of the construction of the feature. Perspective sketches could also be made if necessary. Explanatory notes can also be put on the drawings.

**Reporting finds -** When finds are made these should be reported to PIU/Consultants. Photographs and record drawings should be sent.

**Discovery of historic objects -** When clearance and excavation takes place artifacts and historic objects are sometimes found. These should be recovered and kept in a safe place. The place of discovery should be recorded and each find given a number and tag tied to the find with the same number on it. A list of the finds should be kept (with the find No. And place of discovery and date of discovery recorded).

**PIU / Consultants responsibility-** PIU/Consultants should inform in written to the State Archaeological Department at the earliest with photographs and request to Archaeology Department to visit the site and hand over the chance finds to them.

#### Appendix 13: Environmental & Social risk analysis

- 1. The process of environmental and social Impact Assessment was accomplished through the review of available documents viz. Detailed Project Reports (DPR), literatures available related project site, site selections etc. Detailed Site visits and field surveys were carried out engaging key experts. The expert during visit interacted with key stakeholders and consultations with host communities.
- 2. The finding of site was used to identify and assess the anticipated environmental and social impacts associated with the proposed project.
- 3. Environmental risk is a function 1- Magnitude of potential consequences (i.e. levels of magnitudes) and likelihood of these consequences to occur (i.e. levels of probability of occurrence). To quantify the environmental risks, the formula is:

## Likelihood x Consequence

4. First, ratings have been assigned for different levels of likelihood and consequence to determine the level of environmental risks. Each risk has been given as ratings for likelihood and consequence. Examples of ratings are presented below, however they can be modified by the executive agency as appropriate.

Table X-30: Likelihood or level of probability

Likelihood		Rating
Likely	Potential to occur more than twice during construction and/or operations	3
Unlikely	May occur once or twice during construction and/or operations	2
Rare	Highly unlikely to occur during construction and/or operations	1

Table X-31: Consequence or level of magnitude

Consequences	Consequence or levels of magnitude Consequence	Rating
Major	Significant damage or impact on the natural environment or communities.	3
Moderate	Limited adverse impact on natural environment or communities	2
Minor	No or minimal adverse impact on natural environment or communities.	1

5. When all environmental risks are assigned with likelihood and consequence ratings, then the formula is to be applied and results stated. The E&S ratings show the quantifiable environmental risks. These risks are then to be classified based on the levels of risk. The table below shows the categories of environmental risk based on the formula above.

Table X-32: Quantifiable Environmental risk matrix

	Likely	3	3	6	9	
Likelihood	Unlikely	2	2	4	6	
	Rare	1	1	2	3	
Hig	her 6 and above	)	1	2	3	
	Medium 3-5		Minor	Moderate	major	
	Low 0-2		consequences			

6. Definition of Environmental Risk level pertains to High, medium and moderate has been presented below.

Table X-33: Definition of Environmental Risk level

High  High  Example:  ✓ Major loss of soil, water resources & water quality due to storm varunoff  ✓ Significant pollution of soil &water resources including recontamination from hazardous materials  ✓ Significant effects on eco systems with isolated deaths of vulnerable fauna  ✓ Major nuisance or annoyance to communities  ✓ Major damage to archaeological or historical sites.  Limited adverse impact on the natural environment or communities		
	High	<ul> <li>Major loss of soil, water resources &amp; water quality due to storm water runoff</li> <li>Significant pollution of soil &amp;water resources including major contamination from hazardous materials</li> <li>Significant effects on eco systems with isolated deaths of non-vulnerable fauna</li> <li>Major nuisance or annoyance to communities</li> </ul>
Medium  Localized short-term notice able changes in storm water quality	Medium	,
example;  ✓ No measurable or noticeable change in storm water runoff quality remains within tolerable limits	Low	<ul> <li>✓ No measurable or noticeable change in storm water runoff and quality remains within tolerable limits</li> <li>✓ Undetectable effects on soil resources from material storage Minimal effects on modified habitat</li> <li>✓ No or only isolated few complaints from the community</li> </ul>

7. Based on the above criteria, the level of risk and their respective rating has been estimated. The level of risk on ambient air, water, soil, noise, land range between minor to moderate level. The risk would mainly during construction stage, though the construction activity area majorly manual in nature. The embankment protection at reach is stacking of sand bags/ geo bags with no machinery interference. Excavator/ Digger machines shall be used for the preparation of site would be major construction equipment in the project. The carriage of material is majorly through boat/ local vendors, vehicles. Based on the Table 1-5 criteria following table shows the analysis of level of environmental risk and rating.

Table X-34: Computation of Environmental risk

Environmental Risks	Likelihood	Consequence	Rating
Air & Noise Environment			
Increase of dust generation at construction sites	1	1	2
Disruption of livelihood activities along affected reaches	2	2	4
Effect on Noise& vibrations during construction activity	1	2	2
Effect on Air quality due to construction and operation phases- emission	1	1	2
Impact on land			
Acquisition of private land on some patches	2	2	4

Environmental Risks	Likelihood	Consequence	Rating
Land Use Change due to Project Activities and, material Sourcing	1	1	2
Borrow Areas	2	2	4
Loss to Top Soil	2	2	4
Soil Compaction and Contamination	1	1	4
Wastes from construction activity	2	2	4
Impact on Water			
Effects on River Morphology - Upstream and Downstream Effect	1	1	2
Impact on Silt Deposition and Bed Level Change	1	1	4
Impact on surface/ river water quality	2	2	4
Effect on Drainage System	2	1	2
Effect on Wetlands/ Beels	2	1	2
Accidental spillage of fuel and hazardous chemicals	2	1	2
Ecology & biodiversity			
Damage on wildlife habitats due to removal of natural riverbanks	1	2	2
Effect on ecology and habitat on long run	1	1	2
Impact on Forest Land	1	1	2
Impact on Dolphins Habitats	1	1	2
Effect on fishing activity /productivity	2	2	4
Impact on Tree felling	2	2	4
Community /occupational health and safety			
Occupational health and hazard to worker/Labour camp	2	2	4
Impact on flood and local community	1	1	1
Socio Economic impact / sourcing of labour-construction & operation stage	2	1	2
Socio Economic impact on livelihood and agriculture on flood plains in long run	2	1	2

#### 1.1 Impact during Design Stage/Construction stage & operation stages

8. Type of activity involve in Morigaon district 27.85 km of bank revetment work, (i) Gagalmari-Garubandha (7,000 m), (ii) Baliidunga-Kuptimare-Bhuragaon-Baralmari (12,850 m), (iii) Mikirgaon-Kathani-Tengage(8,000m) with (a) Silt filled Geo-bag (Type-A, 400gsm) at apron for a width of 29m in 6 layers, (b) 3 m wide 0.9 m thick toe key using wire netting boxes filled with geo-bags (Type-A, 400gsm) over 300gsm geo-textile filter sheet. (c) 3 layers silt filled geo-bags (Type-A, 400gsm) in bank pitching over 300 gsm geo-textile filter sheets. In addition to revetment there are provisions for pro-silting measures in channel mouth using PSC porcupine. These activities will involve procurement of sand bags, geo bags, carraige of material like porcupine, PVC copated cage, and silt. Majorly the stacking of geo bags and porcupines and wire net shall be done by manual labours. No equipment, machinery will be involved in the project activity. Thus contamination due to carraige of material, leakage of chemical, exposure to machineries is insignificant in the project area.

The analysis of impact has been focused on

- Core Zone: protection, embankment work area (Right of Way) of the project.
- Inner Buffer Zone: Boundary of Right of Way of Project up to 500 meters of study area
- Outer Buffer Zone: area delignated between 500 meters to 1000 meters (1 km area).
- 9. The risk associated to the project interventions has been analysed based on the following stage of the project activity:
- ▶ During Designing & During the construction phase which would be temporary and short term;
- During the operation phase which would have long term effects

#### 1.1.1 Impact on Land

## **Construction Stage**

- 10. The project activity involves provision of revetment for a reach length of 27.85 km to prevent bank migration in this reach. The major land use of the project site is agriculture, riverine flood plains. The extent of project' ROW is 25-30m. The change in land use is assessed as under medium impact category. The changes in the land would be temporary and confined to the project site and its inner 500 m buffer zones. The effective mitigation measures throughout the construction and operation phase will significantly reduce the negative impact.
  - Temporary Change in land use: Based on satellite imagery and GIS interpretations/ land use analysis of the project, the project area has majority land use under agricultural land followed by River sand. The total area cover within the 1 km buffer is 7000.06 ha. Out of the total study area 3871.10 ha (55.30%) were covered under agricultural land, area under river sand 1791.86 ha, water body 951.53 ha (13.59%) and Buildup area 385.56 ha (5.05%). The total area impacted under bank protection and embankment work is 83.55 Ha. This area is 1.2% of the covered area under 1km radius and 0.2% of the area covered under 5 km radius. This protection work would protect the river bank from erosion. Annual there is huge loss of agricultural loss due to cutting and bank erosion.
  - Loss of topsoil: Top 25 cm of the new borrow area and proposed ROW of Embankment need to be removed and preserve. These top soils are rich productive soil and need preservation. During mining closure. It can be spread in borrow area and plantation done accordingly. It can be also given to the nearby farm.
  - Soil erosion potential of an area depends on its topography, geological structure, rainfall, soil type, and land use/ land cover. The district's plains are dominated by the flood plains of the Brahmaputra River. Since the last four decades, 94 revenue villages have been affected by erosion caused by the River Brahmaputra, with many being fully wiped out or partially eroded. Every year long term destruction is being made by severe flood and bank erosion in Morigaon district. The district from May to August experience large-scale bank erosion annually during the rainy seasons under the influence of the southwest monsoon. It is evident that the river Brahmaputra has been

shifting slowly southward and became a perennial problem for people living near the bank line of the river in Morigaon district. Erosion has been a regular occurrence in the subdivision of Bhuragaon, Laharighat and Mayong under Morigaon district. The erosion is especially attributed to extreme sediment charge to the braided river and the formation of sand bars within the midst of the river.<sup>66</sup> During construction stage, soil cutting, embankment protection work will create soil erosion if the compaction not done properly. The agricultural activity along the river bank and encroachment also causes soil erosion.

- **Disruption in the access to the revetment** construction site is mostly through the single lane rural roads (paved and unpaved both). These roads would require strengthening to sustain the heavy trucking load. Carriage of material may disrupt the existing condition of the roads
- Location of Construction Camp: for project implementation construction of 2-3 shelter/ Rest camps will be constructed. This would be make shift type and can be shifted as and when required. For skilled labours, labour camp can made in the rented house.
- Contamination of soil: Soil around construction site, haulage road, construction camp, and material storage area, may be compacted and contaminated due to transportation of material machine and vehicle. Since majority of land in the closed vicinity of riverbank is under agricultural land. Any soil contamination would have negatively impact on the agriculture and soil fertility. Contamination of soil may also occur due to unregulated/ un -managed waste from construction site. Haulage of material, waste from labour camp/construction camp etc.
- Location of the project: The project location Mikirgaon at Morigaon district is about 10 km from the Orang National park situated North bank of the river. Amchang WLS situated about 15 km from the project location Garubandha Area. The project site is not situated close to Notified Protected areas.
- Impact from carriage of Borrow Earth: Substantial quantity of the earth will be required for construction of the river embankment of crest width of the embankment of 7.5 m and a side slope 2H:1V and 3H:1V at the river side which is designed for 100-year flood return period. The quantity of borrow earth required for project implementation is 37,298.50 cum. This is huge amount. It is proposed that the demand for earth will be fulfilled by excavating borrow pits in the vicinity of the river embankment. Prior permission need to be taken for regional mining office.
- Impact on River Bed due to Sand Extraction: About 24,94,650 cum of river bed sand/silt would be required. The sand extracted from the river bed for Geo bags filling need to have approval from regional office of mines. The WRD should get mining plan prepared and get it approved through RQPs and mining office. The extraction of sand should not be near to river bank. This would lead to damage in bank by cutting of underline sand. No excess sand should be extracted. The extent of extraction should be as per the approved mining plan.
- Disposal of Excavated Material during construction: The Used or teared geo bag emanated during rehabilitation work will be an issue if not managed properly in reusing or dumping in embankment work properly. However geo-bags are made up of biodegradable material with PVC coated. This would be a temporary impact if suitable mitigation measure is not adopted.
- These impacts will be minor and limited to the construction phase only. No major impact on soil quality is anticipated.
- 11. Due to river bank protection work, the land use of about 50 m buffer around the revetment work is likely to be affected or changed. As per the satellite imagery and GIS interpretations, of 1 km radius from the project sites, generally major land use is 55% Agriculture land, 25% River sand in Marigaon District (Refer- Table: 6 Land use area within 1 km Buffer Zone on either side of the Project locations of Morigaon District.).

-

<sup>&</sup>lt;sup>66</sup> Manash J Nath, Himanshu Medhi, River Bank Line Shift Caused by Brahmaputra in Morigaon District, Assam (1996-2021), International Journal of Lakes and Rivers. ISSN 0973-4570 Volume 14, Number 2 (2021), pp. 237-249

#### **Operation Phase**

- 12. During post construction phase, fresh encroachment near the revetment for habitation, cultivation, cattle grazing purpose may affect revetment stability. Since the villagers residing along the river bank are majorly flood impacted victims, after flood revetment work, their day-to-day activity may get boost and gradually if proper maintenance not taken or awareness of villagers not taken seriously, this activity may degrade the quality of revetment.
- 13. Many a times, villagers/local residents also cut the riverbank to create approach to river side for their movement for toileting, cattle grazing, fish farming, navigation approach, agricultural activities etc.
- 14. **Reduction in soil erosion**: In post construction phase of revetment rehabilitation work will stabilize bank cutting and erosion annually. Through this process huge amount of soil are added to river, resulting in soil erosion. Thus proposed project would reduce further erosion of soil alongside the river bank. This will stabilize the river side area and indirectly elevate the socio economic productivity of the region..

#### 1.1.2 Impact on Water environment

## **During design stage:**

- 15. **Regulatory Approvals**: No as such major negative impact has been anticipated however, if prior permission/ approval is not taken under the project at various stretches for water usage and extraction.
- 16. **Design**: if HFL level, LHFL level, bed level of river and other hydrological characteristics, soil characteristics of the area has not been taken, or missed in the design stage the proposed construction work will not be feasible in the long run.
- 17. **Alteration of surface water quality:** The project's construction is anticipated to take 3 Years to complete. The majority of the workers would be locals or from the immediate area. About 50 fifty unskilled and semi-skilled labours will be engaged (day labour). No labour camps for local contractor. The contractor will provide drinking water and 15 LPCD for flushing (MoEF construction manual). No labour should be allowed to do open defecate on river. This would result in increase in total coliform and faecal coliform in river water. There should be provision of mobile toilets at all construction site. Make shift rest area should be provided at each bank protection and embankment area. No material storage camps labours camps, borrow earth be allowed within 500 meters from river bed and 1 km from the forest and Eco-sensitive Zone. If labour camp is required for skilled labours rented houses can be used. There should be provision of septic tanks and soke pits in all labour camps. There should be 1 toilet among 15 female and 1 toilet for 10 males. If construction camps is provided for skilled labour, I individual would require 6m². Therefore, labours camps should be designed accordingly.
- 18. Surface Water pollution is expected if not managed properly during bank protection and adoption work. During trimming work about 12,04,521.75 cum of earth/ muck will be generated. Care should be taken that; soil does not reach the flowing water. if required, temporary cofferdam should be installed and undertake soil work. Location for dumping of soil/muck needs to be identified prior to start of work. It should be outside the river bank line and away from flood zone. The extraction of sand from river bed for geo-bag filling should be from sand bars where there is no water flow. If not taken care suspended silt in water flow will increase. Monsoon season should be avoided. The boat which are driven by diesel engine should be not spill fuel in water. The old engines in boats, where water from the river are taken in the diesel engine for cooling were common source of river water pollution. There should be checking mechanism adopted by FREEMA, in selecting boats for bank protection work. The old boat should be avoided. Over loading on boats should be avoided
- 19. **Alteration of Ground water Quality**: The proposed project is bank protection work. The quantity of ground water requirement would be very less (only of drinking water supply and flushing) at work site and at labour camps for skilled labours. Mostly local labour will be engaged. Drinking water will be provided at work station through water tankers. Therefore, anticipated impact on ground water is minimum.
- 20. **Location of Construction camp**: Negative impact can be anticipated, if the location of proposed construction camp is not selected appropriately, like appropriate buffer from nearest water body, fishing pond, beels etc. this would be temporary till the construction period runs but can be a major unhygienic

environment if proper sanitation facility is not provided in the camp and it is located close to the water body, settlement areas etc. The buffer area of the site i.e. 500 either side has lot of small ponds, beels etc.

- Water pollution due to construction activity: construction activity with respect to riverbank protection cutting, sloping of the river bank and thus soil runoff, silt, sedimentation loading in the river is expected. Since the project activity would be majorly manual at the river bank side, no use of DG is anticipated and similarly other machineries. In compaction / earth filling will use excavator which may cause leakage of some oil if not properly managed in the parking areas. Otherwise no major impact in terms of adding of chemical, contamination from the construction site is anticipated.
- During dumping of geo bag turbidity of water increases and that might affect the habitat quality. Geo-bag using technology has some impacts on aquatic flora like floating and submergible plants due to covering the limonitic zone. Dumped Geo bags completely cover the benthic zone of the river bank slope that might impact on benthic habitats. However, it has been come out from the study that the impacts on benthic zone are local, short term, and reversible. The high siltation rate over the geobags covers the dumped geobag within a year and restores the benthic habitat. During dumping, the fish habitat might be disturbed and some damage of benthonic and planktonic community. In addition, the covering of river bed with geobag in limnetic zone may have some effects on some small fish species by limiting their feeding opportunity. Study on work of similar nature found that the regeneration of algae and benthos community over the dumped geobags were found, that indicates the restoration of food sources for fish. The covering of the river bed of the limonitic zone by geo bag may affect the bottom fishes. After placing of geo-bags, the fishes those live in holes may migrate from protective areas. 67

#### **Operation Phase:**

- 23. Impact on river morphology: Since the proposed flood protection measures along the Brahmaputra are mostly focused on strengthening existing embankments. The current bank line will be confirmed and stabilised by the proposed bank protection measures, while the pro-siltation actions will have no appreciable impact on overall bed levels. In conclusion, it is anticipated that the proposed improvements won't have any negative consequences on the river's dynamic shape.
- 24. The revetments and anti-erosion methods that are suggested minimise the sediment. This results from flow concentration and/or a decrease in the entrainment of silt from eroding banks. It is generally accepted that excessive sediment transport plays a significant role in the Brahmaputra instability. Compared to spurs, which actively divert the currents and so minimise detrimental effects, both measures further reduce turbulence and the influence of currents. Without impacting the opposing bank or the upstream region, the lower sediment entrainment along the protected reach tends to encourage more pronounced and stable channels. The project places aims to prevent downstream riverbank erosion.
- External Impacts on Flood and Drainage: The envisaged river protection work will largely confirm the current flooding patterns and improve protection from widespread flooding for flood-prone communities behind embankments. The proposed anti-erosion and pro-siltation measures won't have a substantial impact on river morphology, flood behaviour, or general cross-sectional sediment behaviour. All the work is anticipated 30 meters from existing river bank. Hence no change in river cross section. The total flow area for the river would remain same after protection work.
- Changes in Water Levels: The conveyance capacity of the Brahmaputra opposite the project reaches at various locations of the district Kamrup, reach is massive - and will remain unchanged by the proposed works on the southern bank. Accordingly, the proposed works will have no noticeable effect on river water levels. The risk of abrupt, catastrophic flooding will be reduced by an enhanced embankment network. This would result in more predictable and stable water levels on the flood plains (particularly from temporary local inundation throughout the flood season).
- Impact on Silt Deposition and Bed Level Change: the Brahmaputra River carries the secondhighest amount of silt in the world. The significant sediment content is predominantly mobilised during the

<sup>67</sup> Md. Sarfaraz Wahed, Md. Shibly Sadik\* and Syeda Mohsina Muhit, environmental Impacts Of Using Sand Filled Geo-Bag Technology Under Water In River Erosion Protection of Major Rivers In BANGLADESH, International Conference on Environmental Technology and Construction Engineering for Sustainable Development ICETCESD-2011, March 10-12, 2011, SUST, Sylhet, Bangladesh.

heavy flood season flows, which frequently results in dramatic changes to the platform (river appearance on maps). While the finer silts and clay make up the floodplains, the coarser sediments, such as sand and more upstream gravel, generally create the riverbed. They are transported through the channels to the sea without being settled and make up the wash load in the river. The finer sediments don't settle until after flooding and in places where there is no discernible flow. Embankments protection work will not have impact on silt deposition and bed level changes work in long run.

- 28. **Effect on Subproject Drainage System**: The embankment acts as a barrier for the drainage of accumulating countryside water into the Brahmaputra during the wet season. The proposed works will have no additional adverse impacts on drainage.
- 29. **Impact on Wetlands/ Beels within the Subproject:** The district is drained by several perennial rivers flowing from south to north. Rivers Kalong and Kopili are two major rivers. The district is drained by Kapili, Kalang, Kiling and Sonai rivers. The Kapili and Sonai rivers are tributaries to Brahmaputra River. There are a number of Beels which are remnants of old channels of these rivers. They are Arum, Kiling, Sikhora and Bar Jalah Beels in the vicinity of Kiling river; Sholmari, Dandua, Marakalang, Sara, Sarumanaha, Dekhal, Baral, Habari, NakaraMaudubi, Goranga, Taranga, Donga, Jan, Khar, Udmari Bils along the Kapili river and Garajan Khanagharia-Srikanda, Chilpi-Bhangamur-Goroimari-Goranga Bils adjacent to Sonai river. These are the indications of tectonic disturbances the area has undergone. The Kiling river joins Kapili, west of Dharamtul and which in turn joins Kalang NNE of Jagiroad. The Kapili drains the southern part of the district and the Kiling, Mikir Hills. The northern part of the district is drained by Sonai river. 68

#### 1.1.3 Impact on climate:

30. The planned project is not expected to have a direct effect on the climate of the research region. Climate change can have a significant impact on the planned project because of what it means for inland/freshwater wetlands, water supplies, and water availability. India's Initial National Communication (Natcom 1) Project investigated the effects of climate change on the nation's water supplies. The study found that the effects of climate change on inland wetlands would be complicated and dependent on a number of factors, such as temperature rise, rate of evaporation, changes in catchment precipitation, changes in nutrient cycling, and responses of various aquatic species. Despite the fact that tropical lakes are less susceptible to the effects of climate changes. Marshes and swamps with shallow water would be significantly more sensitive to rising temperatures and less precipitation. The Brahmaputra basin may experience more flooding as a result of this. Since there are conflicting opinions regarding the aforementioned findings, they cannot currently be taken into account for any design changes until more detailed and reliable information regarding the impact of climate change on river hydrology in this area is available.

#### 1.1.4 Air & Noise environment

- 31. The level of PM 10, PM2.5, NOx, SO2, CO, is much lower at the locations monitored (at Pavkati Mayong and Kasarigaon in Morigaon) below the prescribed National Ambient Air Quality Standards for rural areas (Refer Environmental Monitoring data report). The monitoring result for Particulate Matter of size  $10\mu$  (PM10) level at Morigaon district are within the National Ambient Air Quality Standard ( $100\mu$ g/m³). The highest value of PM  $10\mu$ g/m³ is reported 62.2  $\mu$ g/m³ at Kasarigaon, Morigon. The Riverbank protection work will not have significant affect on the air quality of the area and the level is likely to remain within the prescribed standards.
- 32. There will be two main types of air emissions throughout the project construction phase i.e. mobile sources and stationary sources. Construction-related vehicle emissions and fugitive dust come from mobile sources like haulage of construction material on paved /unpaved roads. whereas stationary sources include excavation and grading equipment, and other equipment if in use. In addition to this, dust emissions from the storage and handling of trimming earth sand materials will account for a sizable share of air pollution in the form of particulate matter. The emission of particulate matter during the construction phase will be

-

<sup>68</sup> http://cgwb.gov.in/AQM/NAQUIM REPORT/Assam/Morigaon%20Assam.pdf

generated from the activities like receipt, transfer and screening of aggregate, crushing activity, dust emissions from roads.

33. The impact would be localized and site specific. During construction phase moderate impact will be envisaged. It would be for shorted duration. No cumulative impact has been envisaged due to current project activity.

#### Operation stage:

34. During the operation phase, bank revetment will not have any significant impact on the existing air quality level.

#### **Noise**

- 35. As per baseline monitoring record of the project locations in each zone, it is perceived that ambient noise level of the project region is below the permissible limit and mostly addressing the Noise level standard of residential area. During construction phase, noise will be generated from various activities such as site clearing, excavation, erection, finishing etc. The general noise levels during construction phase such as due to working of heavy earth moving equipment and machineries installation may sometimes go up to 100 dB(A) or more at the work sites. As per the proposed plan, manual labor is likely to be preferred with limited use of machinery. Only excavator / grader will be used which will have some noise level (at 85 dBA).
- 36. Equipment Typical Noise Level (dBA) 50 ft from Source -Concrete Mixer 85, Generator 81, Grader 85, Impact Wrench 85, Jack Hammer 88, Loader 85, Paver 89, Truck 88<sup>69</sup>.
- 37. The primary impact of noise level would be mainly on workers operating high noise generating machines, if appropriate control measures are not adopted. Schools and educational institutes, temples may suffer temporarily due to the elevated noise levels. Increase of noise level at night may produce disturbances, causing sleeplessness in people in the vicinity of the site in case construction activity is extended into the night hours. However, these impacts are of temporary in nature, lasting only during the construction period. The sensitive receptors identified at project locations are

Table 1-7: Sensitive receptors pertains to Noise

Name of project area	No of sensitive location within 1000 m vicinity
Morigaon	30

#### Operation stage:

38. During operation stage, no noise generating activity will take place. The expected source of noise pollution during operation phase will be the vehicular movement for embankment protection maintenance and surveillance. This would be for short duration.

## 1.1.5 Biological environment

- 39. **Impact on vegetation, tree:** There are no protected forests, reserved forests, sanctuaries, etc. There would be no significant effects on the terrestrial flora other than tree cutting during project involvement.
- 40. The tree felling survey is yet to be completed in all 27.85 km project reach, but assuming site situation and major land use approximately 200-250 trees will be impacted under the project (the verification of the tree impact is under process with Executive agency and actual).
- 41. **Habitat Fragmentation:** project is planned over existing devastated flood plain of the river Brahmaputra which is vulnerable to flood in every year, thus no habitat segmentation current project activity has been perceived. No riverbank protection work is falling within protected area, spawning ground. The tree felling, bush cleaning work may have negative impact but that would be temporary in nature because of heavy flood havoc in every year causes stabilization of the embankments.

<sup>69</sup> FTA Noise, https://www.nrc.gov/docs/ML1805/ML18059A141.pdf

42. **Animal Distribution/Migratory Route**: Dolphin is sensitive to polluted water and any obstruction of the channels at this stage may disturb the breeding activities (June to August).

Table 1-8: Distribution of Dolphins in Study Area Sub Project Zone -B

S.No.	Project	LAC	District	Dolphins D	Distribution
				Within 100	Beyond 100 to 1 km
1.	Gagalmari – Garubandha	Jagiroad (Mayong)	Morigain	-	+
2.	Baralmari	Laharighat	Morigaon	-	-
3.	Mikirgaon	Laharighat	Morigaon	-	©

Symbol: - Not Reported; + Reported; ©Reported during monsoon

## **Endangered Species:**

- 43. Nine species of mammalian species are reported during survey, out of which one species is categorized as Endangered (Elephant). Two aquatic mammalian species are reported one is listed under Vulnerable (Otter) and other endangered (Ganga River Dolphins) in the study area. species of avifauna are reported tow belong to Vulnerable (Turtle Dove) and Endangered (Greater Adjacent). 11 species of butterfly are reported out of which 3 species are listed under Schedule -I of WPA -1972.
- 44. Aquatic Ecology: Effect on Fishing Activities/productivity: The reach contains numbers of sporadic small fish landing spots. During the construction of the bank line protection measures, minor impact is anticipated due to availability of similar habitat nearby. The species of fishes reported does not have territorial behaviours. During lean periods, the bank line are mostly dry. If water available, they have shallow depth, not suitable for fish habitation. 15 species of fishes are reported during survey. Non of the species are listed under RET IUCN Red Data Book. Based on IBAT report 5 km study area about 2 species of fishes is rated Endangered and 6 species falls under Vulnerable (VU) Category as per IUCN Red List.
- 45. **Migratory Routes:** In Brahmaputra, the migratory fish species like Hilsa (*Tenualosa ilisha*<sup>70</sup>) and Anguilla<sup>71</sup> (eel fish) migrate through the main channel of the river i.e. through the deeper zones of the river to sea. Therefore, project will not have any impact on the migratory route of these fishes. Other fish species like *Tor tor* show only local migration from upper to lower reaches of the river. But these also migrate in the deeper zone of the river. The construction of the embankment protection measures will not have any effect on the migratory routes.
- 46. **Impact on Spawning and Breeding Grounds**: Spawning in fishes' species mainly occurs during monsoon season. No breeding ground have been reported in stretches where project have been proposed. All fish species do not appear to breed in the same location. Most riverine fish species, including *Baralius, Salmostoma, Danio, Gara,* and others, have been found to prefer the shallow parts of rivers for breeding and spawning where current of water is high, D.O is high, low silt load and turbidity. For reproducing, Channa, Labeo, and similar fish prefer beel. During monsoon season fish spawn also differ from fish to fish. About 80% of fish species breeds between April to August (i.e., during the pre-monsoon and monsoon seasons).
- 47. Effect on Pond Fisheries: Along the present embankment, there are no pond fisheries activities.

## **Operation Phase**

48. **Impacts.** No direct impact is anticipated during operation stage except accidental damages. Inappropriate opening of the sluice gate may have substantial damage to theca system.

<sup>&</sup>lt;sup>70</sup> Migratory Behavior of Hilsa, Tenualosa Ilisha In The Tributaries of Brahmaputra River System, Assam, India, International journal of Multidisciplinary educational research.

<sup>&</sup>lt;sup>71</sup> Breeds in sea. After the larva stages the adult fishes migrates to the fresh water bodies and spend their life in paddy fields, lakes and lagoons.

#### **Socio Economic**

#### 1.1.5.1 Social Conflict

#### **Design and Construction Phase**

## **Impacts**

- 49. A number of reasons might cause social conflict during the planning and implementation stages of riverbank protection work. Some of the most common causes of conflict are-
- 50. Stakeholders may feel excluded or neglected if they are not kept informed of project intentions and progress. This might result in animosity and mistrust, which can lead to conflict. Concerns about the project's impact on the environment and its residents may cause conflict between various interest groups. The project may necessitate the purchase of land or the utilisation of already existent government land. Conflicts between landowners, contractor, and other parties with stake in the property may result as a result. Projects may be delayed or scaled back due to funding issues. This can cause frustration and conflict between stakeholders who have different priorities for the project. Construction work can be hazardous and safety concerns can lead to tension among employees, project managers, and local residents.
- 51. During the construction phase of the project, there will be establishment of construction camps that will add to the population of the project locations. Migrant workers will have the potential impacts of conflicting culture and lifestyle competes with local labourers over job opportunities, and potential health issues such as HIV/AIDS. This shall also exert pressure on the natural resources in the project area. However, this will only be a temporary phase lasting only during the construction period.

#### 1.1.5.2 Establishments

#### **Design and Construction Phase**

#### **Impacts**

- 52. Good number of houses and establishments are located close to the proposed riverbank protection and embankment work, which will be affected and need to be shift during construction phase (Survey pertains to Actual No. of affected HH is under process with Executive agency).
- During construction phase, here are some of the common factors that can lead to establishment's loss: (i) Construction activities may obstruct or restrict access to a business, education, health facility resulting in a decline in customer numbers, affect the education and health of the locality. (ii) Construction activities can generate considerable amounts of noise and dust, which can be unpleasant for nearby educational, health and businesses establishment. Customers may be less likely to visit a business that is affected by noise and dust. (iii) Construction work could lead to changes in traffic patterns, which may impact the movement of the local community and local businesses. This may result in revenue loss for businesses. (iv) Construction activities can cause unintentional harm to surrounding structures, including businesses. This damage could require repairs, leading to a decline of income for the business as a whole. (v) In some cases, construction activities may require the temporary closure of a educational and business for a period of time. This can lead to a significant loss of revenue and affect the education of the students.
- 54. Various Educational, business structure is located near to the riverbank protection work.
- 55. Seujia pather LP school, Bhuragaon ME School and Tengatoli L.P School are located within 50 m from the Balidunga-Kuptimari-Bhuragaon-Baralmari and Gagalmari-Garubandha proposed location of riverbank protection work of Morigaon district.

#### 1.1.5.3 Archaeological Sites to be Impacted

56. No monuments listed under the ancient monuments and archaeological sites and remains act, 1958 is located within 1 km radius. The nearest one reported is Rock Inscription, Burha Mayong which is 8 km from nearest embankments work. The list of Archaeological Sites and Monuments in Morigaon district along with nearest distance from the proposed project locations area presented in below Table.

table: List of Protected Archaeological Sites and Monuments in Morigaon District.

SI. No.	Name	Distance from Project Location
1.	Rock Inscription, Burha Mayong	8 km from Garubandha Area
2.	Silchang Archaeological Site, Silchang	30 km from Gagalmari

## 1.1.5.4 Places of common and cultural property resources and Tourism to be impacted

- 57. Places of common & cultural property and tourism may be impacted in a number of ways throughout the planning and construction phases of the projects. The following are a few typical impacts:
- 58. Access to tourist and common and cultural property may be restricted or blocked by construction works, which will inconvenience and interrupt tourists. Religious rituals may be interrupted if places of cultural property are affected by construction. Construction activities can produce high levels of noise and dust, which can be disruptive to nearby places of common & cultural property and tourism. This can lead to a decrease in the number of visitors to these sites. The list of establishment, common and cultural property resources and Tourism places within 1 km buffer from the project locations which may be affected during the construction phase are listed in the Table 1-11.

Table 1-11: Name of Establishments, common and cultural property resources within 1 km buffer from the project locations.

SI. No.	Name of Establishments, Pilgrimage	Type of Establishment	Distance from proposed Project locations.
1.	Polasguri Namghar	Religious	60 m from Mikirgaon-Kathani-Tengagurin row
2.	Garubadha jame mosjid		450 m Gagalmari-Garubandha Area
3.	Tengatoli I.p school	Educational	35 m Gagalmari-Garubandha Area
4.	Garakhia dhap maa sitala mandir	Religious	1 km from Gagalmari-Garubandha Area
5.	Gagalmari jatiya vidyalaya	Educational	900 m from Gagalmari-Garubandha Area
6.	Borbori milan secondary school	Educational	950 m from Gagalmari-Garubandha Area
7.	Rupahigaon lp school	Educational	850 m from Balidunga-Kuptimari-Bhuragaon- Baralmari RoW
8.	Japari high school	Educational	800 m from Balidunga-Kuptimari-Bhuragaon- Baralmari RoW
9.	Betoni gaon jame masjid	Religious	150 m from Balidunga-Kuptimari-Bhuragaon- Baralmari RoW
10.	Phaliamari ami madarsa	Educational	100 m BALIDUNGA-KUPTIMARI- BHURAGAON-BARALMARI row
11.	Sutirpar school	Educational	650 from Balidunga-Kuptimari-Bhuragaon- Baralmari RoW
12.	Baralimari kali mandir	Religious	200 from Balidunga-Kuptimari-Bhuragaon- Baralmari RoW
13.	No.2 durabandhi lp – school	Educational	450 m from Balidunga-Kuptimari-Bhuragaon- Baralmari RoW
14.	Borduba tup I.p school	Educational	950 m from Balidunga-Kuptimari-Bhuragaon- Baralmari RoW
15.	Rathkhula durga mandir	Religious	400 m from Balidunga-Kuptimari-Bhuragaon- Baralmari RoW
16.	Bhuragaon college	Educational	320 m from Balidunga-Kuptimari-Bhuragaon- Baralmari RoW
17.	Bhuragaon mv school	Educational	250 m from Balidunga-Kuptimari-Bhuragaon- Baralmari RoW

SI. No.	Name of Establishments, Pilgrimage	Type of Establishment	Distance from proposed Project locations.
18.	Pub baruating lp school	Educational	220 m from Balidunga-Kuptimari-Bhuragaon-Baralmari RoW
19.	Shankardev shishu vidya niketan	Educational	350 m m from Balidunga-Kuptimari-Bhuragaon-Baralmari RoW
20.	Bhuragaon haricharan sarkar hs school	Educational	450 m m from Balidunga-Kuptimari-Bhuragaon-Baralmari RoW
21.	Balidunga high school	Educational	200 m from Balidunga-Kuptimari-Bhuragaon-Baralmari RoW
22.	Pub balidunga lp school	Educational	500 m Mikirgaon-Kathani-Tengagurin RoW
23.	Tinsukia I.p. School	Educational	600 m Mikirgaon-Kathani-Tengagurin RoW
24.	Tinisukia high school	Educational	650 m Mikirgaon-Kathani-Tengagurin RoW
25.	Primary health sub center, uttar mikirgaon	Health Center	300 m m Mikirgaon-Kathani-Tengagurin RoW
26.	Gorom Bazar	Commercial	500 m Mikirgaon-Kathani-Tengagurin RoW
27.	Tinsukia Daily Market		650 M Mikirgaon-Kathani-Tengagurin RoW
28.	Bhuragaon Market	Commercial	400 m from Balidunga-Kuptimari-Bhuragaon-Baralmari RoW
29.	Baralimari Bazar	Commercial	900 m from Balidunga-Kuptimari-Bhuragaon- Baralmari RoW

#### 1.1.5.5 Water Supply and Sanitation

#### **Design and Construction Phase**

#### **Impacts**

- 59. In Morigaon district out of the total 2,181 rural habitation, 1,110 habitation area fully covered with Drinking Water Supply and 865 habitations are partially covered. 72 Under jal jeevan Mission- Har Ghar Jal only 62,101 (27.58%) household connected with tap water out of 2,25,196 HH in rural Morigaon.73 Apart from the water supply from government department riverine population also dependent on ground water and river water for their daily need.
- 60. As the project component in Morigaon district is only revetment and pro-silting measures in channel mouth using PSC porcupine the project activity will be limited to the riverbank only and will not affect the water supply of the area. Although during construction phase the population who use river water for their daily need may have problem to access the river water.
- 61. In rural areas, sanitation facilities are insufficient. Residents go to the riverbank for their daily needs. Many places along the bank have been damaged to create access to the river. Drinking water and sanitation becomes one of the major problems during floods.

#### 1.1.5.6 Accidents and Safety

#### **Design and Construction Phase**

#### **Impacts**

62. The worker working during the construction face would be subjected to injuries and health hazard if precaution at work place is not taken. Riverbank protection work can involve various safety issues, both for the workers carrying out the work and for the general public. Here are some potential safety issues to consider.

<sup>&</sup>lt;sup>72</sup> Public Health Engineering Department (PHED), Government Of Assam

<sup>73</sup> https://ejalshakti.gov.in/jjmreport/JJMVillage.aspx

- 63. Slips, trips, and falls: Workers may be at risk of slips, trips, and falls, particularly when working on sloping riverbanks, elevated work platforms.
- 64. Machinery accidents: Riverbank protection work often involves the use of heavy machinery, such as excavators, which can pose a risk of accidents if not operated safely.
- 65. Workers and members of the public may be at risk of drowning if they fall into the river during the construction phase.
- 66. Construction vehicles and equipment may cause traffic congestion and accidents if not properly managed, particularly if the riverbank is located close to a road or other busy area.

## 1.1.5.7 Navigation

#### **Design and Construction Phase**

#### **Impacts**

- 67. Navigation can be impacted during the construction phase of the project. Here are some of the potential impacts:
- 68. Restricted access: During the construction phase, access to the river may be restricted, making it difficult or impossible for boats to navigate through the area.
- 69. People use this river section as a means of transportation to travel from one riverbank location to another and to char land areas for agriculture and fishing. For these movements, they use small motorboats, temporary fish landings, or boat ghats. There are small ghat/ temporary ghat at most of project location. They are used by the local people for transportation of goods and people from one place to another. This may be temporarily affected affected during the construction phase.

#### **Conclusion:**

- 70. In view of above, it is culminated that the project interventions such as rehabilitation of embankment, flood protection measure on reach etc. may cause minor to moderate impact during construction phase. These are temporarily in nature, and confined to the particular project locations. All the identified environment and social risk are temporary in nature no permanent impact as such noticed.
- 71. In fact, the project will cause positive benefit on the locals of the project region in terms of flood protection measure stabilization on their day-to-day activity and uplifting of their socio economics situations which will go very good positive impact on the long time. More than 2,00,000 lakhs population will be directly benefited. This protection work will prevent cutting and erosion of 40,178 ha productive agricultural land during it life periods.

## **Scope of Works**

1. All the project components are along banks of the Brahmaputra River. The works are spread across 5 districts – Goalpara (Goalpara Subproject), Kamrup Rural (Palasbari–Gumi (PGP)/Guwahati West Subproject), Morigaon (Morigaon Subproject), Dibrugarh and Tinsukia (Dibrugarh Subproject). Golapara Subproject is located at the western-most among the target areas, while Dibrugarh Subproject is at the extreme eastern part. PGP and Morigaon is in the middle. See below map to see locations. There is around 500 kilometers distance between the Goalpara and Dibrugrah subprojects, where proposed structural flood protection measures will be implemented at strategic sites and local levels.

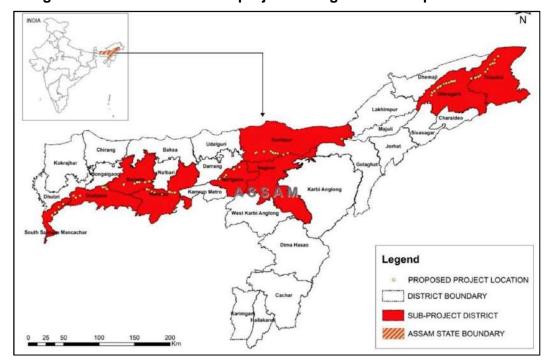


Figure 1. Locations of the subprojects along the Brahmaputra River

- 2. The proposed activities in Goalpara involve construction of apron, bank protection/antierosion (AE) and embankment works in between Baladmari Char to Pahartali area (2.35 km), Goalpara town protection tie bund/spur to Natunbasti (3 km), end of Goalpara town protection tie bund to Hurkakuchl near Karbala area (2.8 km) and Chunari to Jaleswar area (6 km), construction of 3 new sluice gates and launching of porcupine screens at 6 locations for a length of 4.5 km.
- 3. In PGP/Guwahati West, there will be construction of apron, bank protection/AE at 8 locations for a total length of 11.54 km, adaptation works/emergency contingency works for total of 8.75 km and launching of 8 porcupine screens in 3 layers covering 2.7 km. Additionally, construction of pumphouse is also proposed at Kalbhog sluice gate in Palasbari, which includes installation of 4 numbers of pump sets, construction of pumphouse and staff quarter.
- 4. Construction activities in Morigaon subproject will include construction of apron, bank protection/AE works in between Mikirgaon Kathani Tengaguri area (7.5 km), Kupatimari Balidunga area (1.9 km), Upstream of Panchali Spur (0.25 km), Down strean of Panchali Spur to Baralimari (2 km) and Gagolmari Garubandha (4 km), embankment upgrading works, and

launching of 7 porcupine screens in 3 layers for 1 km.

5. For Dibrugarh Subproject, activities involve construction of apron, bank protection/AE for a total length of 26.26 km, adaptation works/emergency contingency works for total of 4.65 km is proposed to be undertaken at 4 locations and launching of 173 porcupine screens in 3 layers in 7 locations. Additionally, construction of 1.2 km (new) close gap in embankment at Maijan Beel in Dibrugarh is also proposed besides A RCC triple shutter sluice gate in Maijan Beel embankment with regulator and fish pass. Adaption works of 4.65 km at 3 locations of Dibrugarh with geo-bags is also proposed.

#### **Protected Areas**

- 6. There are no notified eco-sensitive zone (ESZ) or protected areas (PA) in the Goalpara and PGP subproject areas. Thus, no concerns with the protected areas are foreseen.
- 7. In Morigaon subproject, the nearest PA is Pobitora Wildlife Sanctuary (WLS) which is around 3.22 km from the subproject intervention areas. The subproject sites are also 12.83 km from the ESZ of Amchang WLS and within 5-10 km of Orang NP, which is on the northern bank of the Brahmaputra River. The ESZ of Pobitora WLS and Orang NP are yet to be notified and thus a 10 km radius from the boundary of the PAs shall be taken as ESZ.
- 8. In Dibrugarh subproject, There are 2 notified protected areas (Dibru Saikhowa NP within 1 km of the project intervention areas and Bherjan Borajan Podumoni WLS within 5 km of the project intervention areas. The ESZ of Dibru Saikhowa NP has been notified and all the proposed bank protection sites are adjacent to or within the notified area of the ESZ. The ESZ of Bherjan Borajan Podumoni WLS is yet to be notified and thus a 10km radius from the boundary of the WLS shall be taken as ESZ.

## **Cumulative Impacts during Construction and Operation Phases**

#### Soil Environment

- 9. Soil erosion potential of an area depends on its topography, geological structure, rainfall, soil type and land use/land cover. In Goalpara subproject reach, the topography of the terrain covering the alluvial plain is nearly flat with a gentle gradient towards south-west. There is a presence of occasional hillocks like near the Goalpara town where the AE stretch of Baladmari ends. The soils in the subproject area are easily eroded during heavy rainfall.
- 10. In PGP subproject area, the topography of the terrain covering the alluvial plain is mostly flat plain except a few forested hills with elevation between 40 to 50 meters. The area also includes a large number of riverine tracts and sandy river island in the Brahmaputra River.
- 11. In Morigaon subproject reach, the topography of the terrain covering the alluvial plain is nearly flat with a gentle gradient. The soils in the subproject area are easily eroded during heavy rainfall.
- 12. In Dibrugarh subproject area, the topography of the terrain covering the alluvial plain is mostly flat plain except a few forested hills with elevation between 40 to 50 meters. The area also includes a large number of riverine tracts and sandy river island in the Brahmaputra River.
- 13. Possibility of occurrence of gully and rill erosion is expected in the uncovered side slopes of embankments and other freshly cut or deposited areas in all the 4 subprojects.
- 14. During operation phase, all the 4 subprojects will have net benefits in terms of reducing soil erosion and preventing progression of land loss. It is estimated that 10,300 Ha. of land shall

benefit in Goalpara, while in PGP 75,558.4 ha of land shall be benefited from the subproject interventions. In Morigaon subproject, It is estimated that 40,178 Ha of land shall be benefited while approximately, 26819 hectares and 40000 hectares of valuable land in Dibrugarh and Tinsukia districts respectively will be benefited in Dibrugarh subproject

## **External Impacts on Flood and Drainage**

15. The proposed anti-erosion, pro-siltation works, and flood protection works will not significantly change flood behavior, gross cross-section-wide sediment behavior of river morphology, however, the adverse impacts of the floods will be addressed considerably at the local level. In Goalpara Subproject, the new embankment shall have a length of 2.075 km and is an extension of the existing embankment near the Goalpara town. The embankment varies from a distance of 600m to 1km from the river front and shall protect the Goalpara Town that gets inundated and eroded during the monsoon season. In Morigaon Subproject, the upgradation of the embankment for a length of 1.15km shall protect the project area from getting inundated and eroded during the monsoon season. In Dibrugarh Subproject, the new embankment near Maijan Beel in Dibrugarh shall have a length of 1.2km and is an extension of the existing embankment near the Dibrugarh Town. The proposed bank protection measures will stabilize the banks and no discernible change in downstream flood levels is envisaged due to the embankments in the subprojects. Sluice gate with regulator and fish passes in Maijan Beel embankment and in Goalpara shall help to mitigate drainage congestion within the proposed flood protected areas.

## **Changes in Water Levels**

- 16. The conveyance capacity of the Brahmaputra River at all subproject areas is enormous, and will remain unchanged by the proposed works. Accordingly, the proposed works will have no discernable effect on river water levels. Changes in channel conveyance brought about by the natural processes of riverbank erosion, accretion and channel avulsion will play a much greater role in any future change in water levels. An improved embankment network will reduce the risk of sudden devastating flooding and as such provide more predictable and stable water levels on the flood plains, especially from temporary local inundation during the flood season.
- 17. During operations, changes in cross-section will be monitored at regular intervals to detect any changes and initiate corrective measures. The project concept allows later rectification within the concept of adaptive approach. To this end, the project has substantial contingencies. Under the project, the numerical hydraulic model of the subproject area will be used to identify low lying areas with a potential risk of deep inundation when major floods occur.

#### **Effect on Flow Velocity/Discharge Intensities**

- 18. The proposed interventions are not expected to have any significant effect on the overall velocity profile of the river. Works are limited to the bank or near shore areas of the river and a combination of largely passive river training and flow regulating measures will be taken up to provide an optimum flow velocity in the section. Recognizing instability and unpredictability of the Brahmaputra River, clearly two different scales need to be distinguished for studying effects of flow velocity and discharge changes: (i) the total river cross section, many kilometers in width, and (ii) the cross section of the near bank channel, typically below one kilometer in width.
- 19. Limited interventions along the bank do not change the cross section average flow velocities in alluvial rivers. Areas of faster flow are compensated through areas of slower flow and lower discharges, which on average even out. The average flow velocity and discharge is affected

by different river stages with increasing discharges resulting in increasing flow velocities. The lack of systematic measurements limits the present ability of quantifying this satisfactorily.

- 20. The magnitude and variation of discharge in the Brahmaputra River undergoes drastic changes on seasonal as well as annual basis due to the unique hydro-meteorological and geophysical characteristics of its basin. The potential increase of these natural perturbations in the river hydrograph in the wake of unfolding climate change scenario appears to be more significant compared to any minor change that may be introduced as a result of the proposed activities on or near the riverbank. The river being very wide with appreciable channel roughness due the presence of multitudes of sandbars and bed forms, transmission of any minor disturbance in the flow close to the bank to areas midstream or across the channel to the other bank appears quite unlikely. Only major proactive river training interventions like spurs protruding into the river may have direct impact on the flow pattern and channel configuration affecting it significantly.
- 21. Flow velocity changes along the bankline will be systematically monitored as part of the near-bank surveys. This includes establishing systematic records of discharges and flow velocities during the hydrological cycle. It is expected that this monitoring will contribute to a better understanding and a gradual optimization of the layout of structural flood and erosion countermeasures.

## Impact on Silt Deposition and Bed Level Change

- 22. The Brahmaputra River carries the second highest sediment load of all major rivers in the world. The high amount of sediment is largely mobilized during the high flood season flows and often leads to dramatic changes of the platform (river appearance on maps). While the riverbed is largely formed by the coarser sediments especially sand and more upstream gravel, the floodplains are built from finer silts and clay. The latter constitute the wash load in the river, which means they are transported within the channels to the sea without settlement. Only after inundation and in areas without noticeable flow do the finer sediments settle.
- 23. Problematic at this moment are breaches in the embankments, which result in high velocities in the breach area allowing the flowing water to transport coarser, infertile sand through the breached section. This sand gets deposited downstream where the area widens, and the flow velocities drop. The resulting sand carpets are disastrous for the overwhelmingly small and marginal farmers as they render the fertile floodplain land unusable and can only be removed at great cost
- 24. The bank stabilization and retirement of the embankment system in the subproject area will reduce the risk of embankment breaches with associated deposition of infertile land in the breach. This will help in supporting agriculture and livelihood of the dominant small and marginal farmers.

#### **Effect on Project Drainage System**

25. The proposed works will have no additional adverse impacts on drainage. In fact, the installation of sluice gate on Kalbogh channel at Palasbari under previous ADB project AIFRERMIP has helped in resolving drainage problem and resultant inundation during heavy rainfall in the subproject area. The construction of pumphouse and installation of the pumps under

this subproject will further enhance the capacity to dispose the excess water.

## **Effect on Wetlands/Beels within the Project**

26. In Goalpara subproject, Hasila Beel is the only wetland which has direct connection with the Brahmaputra River and a sluice gate shall be provided at the mouth where it meets the proposed embankment. In PGP, Deepor Beel is the only wetland which has direct connection with the Brahmaputra River and a sluice gate has been provided under previous ADB project AIFRERMIP at the mouth where it meets the embankment at Kalbhog in Palasbari. There is no wetland which has direct connection with the Brahmaputra River along the Morigaon Subproject area. In Dibrugarh subproject, Maijan Beel is the only wetland which has direct connection with the Brahmaputra River along the Dibrugarh reach. A RCC triple shuttle sluice gate with regulator and fish passes is proposed to be provided under the project at the mouth where it meets the proposed embankment at Maijaan in Dibrugarh. The proposed embankments will not impede the functioning of the beels, as it is not impeding the connection between the beels and the Brahmaputra River. The other wetlands in the subproject areas are Urpad Beel (Goalpara subproject), Sonai beel which is a cluster of natural lakes namely Nandini, Mer, Sonai, Raumari, Dobarani, and Patiabandha beel (Morigaon subproject) and Maguri-Motapung Beel (Dibrugarh subproject). These are quite far away from the project interventions and are connected to the Brahmaputra River either upstream or downstream of the project interventions and shall thus not be affected by the proposed project activities.

## **Water Quality**

27. The major source of surface water pollution during project construction phase will be sewage and wastewater generated from labor camps as well as workshop areas. The project implementation period is estimated for a period of 6 years. The contractor will establish a labor camp and it is expected that 100 - 200 laborers shall stay in each construction/labor camps. It can be safely assumed that about 80% of the water supplied will be generated as sewage. Labour camps may pollute land and other nearby water bodies if discharged untreated, especially during the low flow season. Impact on ground water quality is not likely due to the project activities as the wastewater generated from the project will be trapped for treatment before it will discharge/percolate from the project sites.

#### **Animal Distribution/Migratory Route**

- 28. Winter migratory birds are reported at Urpad beel (also a KBA is within 10km of Goalpara town) in Goalpara subproject, while these are are reported at Deepor Beel (PGP subproject) and at Maijan Beel in Dibrugarh District which is within the vicinity of the subproject area. Winter migratory birds are also reported in Maguri-Motapung Beel in Tinsukia District but the beel is at sufficient distance from the proposed subproject area. Winter migratory birds may also use the riverine charland/islands/sand bars and some impacts may be envisaged like poaching by construction laborers.
- 29. Ganges River Dolphins and other aquatic animals use the river for movement from one stretch to other. The Ganges River Dolphins is reportedly found mainly in the main channel of the Brahmaputra River. No impacts are envisaged, even if the Ganges River Dolphins enter the secondary channels close to the riverbanks. The only impacts that are probable are that of accidental hitting by the barges that shall carry materials for the project and dolphins being stuck in the shallow waters. No or minimal impacts on the movement and migration routes of the aquatic

animals and avifauna are envisaged.

## **Effect on Fishing Activities/Productivity**

30. There are no major fish landing sites in the project areas hence fishing activities and productivity will not be disturbed during the project implementation period. The construction work will not affect the fish activity in the river as they move with the river current. The construction activity may increase the turbidity on the bank temporarily, however the impact is temporary and site-specific.

## **Project Benefits**

- 31. After implementation of the project, large areas in all the 4 subprojects will be protected and will give benefit to the people for cultivation etc. Many school buildings, government institutions, rural hospitals, public utility buildings, industrial setups will be safe from the grip of erosion of Brahmaputra River. Hence, it will be great help for maintaining socio-economic development of the people for a vast area. Furthermore, the most important communication to the local people will also be in future after implementation of the project.
- 32. All the project areas are thickly populated and the proposed project will have net benefits in terms of soil erosion and preventing progression of land loss. Besides, a number of government and private buildings, educational institutions, public utilities, vast agricultural land etc. in the vulnerable section are also to be benefited from the implementation of this project.
- 33. It is estimated that 10,300 Ha. as well as approx. 3,00,000 numbers of population will be benefited from the subproject interventions in Goalpara subproject area. A vast area comprising of thickly populated, Goalpara Town, Baladmari Pt-I, Pt-II, Pt-III, Pt-IV, Goaltuli, Bhati Para, Natunbasti and Karbala areas under the Goalpara Township reach and Chunari, Sonalurtol, Baniapara, Modhupur, Natin Thonga, Takimari, Pub-Kathuri, Pachim-Kathuri, Chilarvita, Tarangapur, Tulsibari, Moamari, Jaleswar Beel, Jaleswar Bazar and Satvendi villages under Chunari to Jaleswar reach shall be protected from the annual erosion caused by the Brahmaputra River.
- 34. In PGP subproject, a vast area comprising of thickly populated areas of Palasbari, Mirza, Bijoynagar, Bhagawatipara, Gumi, Tapapathar, Jorsimula, Achalpaara, Boraakhat, Panikhaity, Lotordia N.C. etc., besides several small villages but also several industrial setups in the Palasbari area shall be protected. Approximately 75,558.4 hectares of valuable land as well as 5,00,000 numbers of population will be benefited from the project, as per estimates of WRD.
- 35. The proposed project interventions in Morigaon subproject will also protect a vast area comprising of thickly populated settlements of Pambori, Kathani, Bagalipara, Mohmari Pathar, Tengaguri Kachari Gaon, Borhollow kanda, 2 No Borkur, Balidunga, Kupatimari, Bhuragaon Rev.Town, Dighaliati, Baramari Pam, Baramari Gaon, Pabakhati, Garubandha etc. Approximately 40,178 Ha of valuable land as well as 2,00,000 numbers of population will be benefited from the project.
- 36. In Dibrugarh subproject area, approximately, 26819 hectares and 40000 hectares of valuable land in Dibrugarh and Tinsukia respectively will be benefited from this project. The project will benefit a population of 1800000 in Dibrugarh and 300000 in Tinsukia between Nagaghuli to Chaulkhowa and Tinsukia between Milanpur to Dinjan areas.
- 37. The project is likely to bring positive impact to wetlands, pond fisheries and agricultural

productivity due to protection from flood and reduced sedimentation. The introduction of NbS (as pilot) shall be beneficial in strengthening the flood protection works and embankment besides rejuvenating some wetlands along the Brahmaputra basis.

38. The project activities shall have an incremental impact on the local socio-economics by: (a) reducing impact of annual floods, (b) increase source of livelihood in agriculture, fisheries, etc. thus aiding poverty reduction, (c) creating employment opportunities in this project and else, (d) women involvement and empowerment and (e) reducing the negative impacts of climate change. The project shall have overall positive impact on the life of the inhabitants in the subproject area.

## **Appendix 15. Critical Habitat Assessment**

# INDIA: CLIMATE RESILIENT BRAHMAPUTRA INTEGRATED FLOOD AND RIVERBANK EROSION RISK MANAGEMENT PROJECT IN ASSAM

#### I. Introduction

Critical habitat assessment (CHA) was carried out as part the initial environmental examination of the India: Climate Resilient Brahmaputra Integrated Flood and Riverbank Erosion Risk Management Project (CRBIFRERMP) in Assam. Critical habitat refers to areas of high biodiversity value in which development would be particularly sensitive and require special attention. The purpose of a critical habitat assessment is to identify areas of high biodiversity value that meet certain criteria set in ADB Safeguard Policy Statement (SPS) 2009. Critical habitat and underlying criteria and corresponding thresholds are suggested by the International Finance Corporation (IFC) in its Performance Standard 6 (PS6) on Biodiversity Conservation and Sustainable Management of Living Resources (IFC, 2012a/2019)<sup>74</sup>.

Critical habitat is fundamentally based on the following six criteria:

- a. habitat required for the survival of critically endangered or endangered species
- b. areas having special significance for endemic or restricted-range species
- c. sites that are critical for the survival of migratory species and areas supporting globally significant concentrations or numbers of individuals of congregatory species
- d. areas with unique assemblages of species or that are associated with key evolutionary processes or provide key ecosystem services
- e. areas having biodiversity of significant social, economic, or cultural importance to local communities
- f. areas either legally protected or officially proposed for protection, such as areas that meet the criteria of the World Conservation Union classification, the Ramsar List of Wetlands of International Importance, and the United Nations Educational, Scientific, and Cultural Organization's world natural heritage sites.

#### **Objectives of CHA**

This report specifically prepared to fulfil the following objectives:

- Identify wildlife species potentially triggering the definition of CH
- To assess the potential impact of the proposed project activities on critical habitats and/or priority species
- To prepare biodiversity action plan to ensure that the proposed project achieve a no net loss in biodiversity.

In accordance with the environment safeguard requirement of ADB SPS 2009, the project should

<sup>74</sup> https://www.ifc.org/wps/wcm/connect/topics\_ext\_content/ifc\_external\_corporate\_site/sustainability-at-ifc/policies-standards/performance-standards/ps6

be able to demonstrate that no project activity will be implemented in areas of critical habitat unless the following requirements are met:

- There are no measurable adverse impacts, or likelihood of such, on the critical habitat which could impair its high biodiversity value or the ability to function.
- The project is not anticipated to lead to a reduction in the population of any recognized endangered or critically endangered species or a loss in area of the habitat concerned such that the persistence of a viable and representative host ecosystem be compromised.
- Any lesser impacts are mitigated<sup>75</sup>.

## Steps taken for the CHA

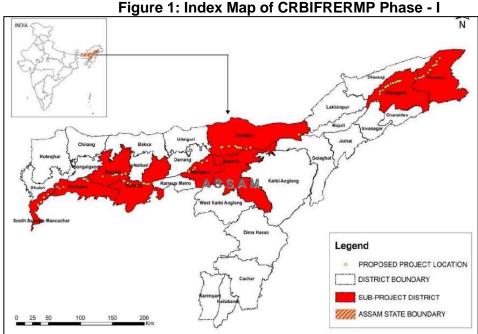
Considering proposed project components and to fulfil the compliance to ADB SPS 2009 requirement, following steps were adopted for the preparation of CHA of CRBIFRERMP:

- 1. Understanding of subproject and scope of works
- 2. Identification of critical species and habitats
- 3. Critical habitat assessment
- 4. Impact assessment
- 5. Biodiversity Action Plan (BAP)

<sup>&</sup>lt;sup>75</sup> Mitigation measures will be designed to achieve at least no net loss of biodiversity. These may include a combination of actions, such as post-project restoration of habitats, offset of losses through the creation or effective conservation of ecologically comparable areas that are managed for biodiversity while respecting the ongoing use of such biodiversity by Indigenous Peoples or traditional communities, and compensation to direct users of biodiversity.

#### II. Scope of CRBIFRERMP

Under CRBIFRERMP four high-priority subprojects characterized by a high risk of riverbank erosion, and valuable assets under threat have been selected. The location of the subproject locations are (i) Dibrugarh, (ii) Morigaon, (iii) Palasbari-Gumi/Guwahati West, and (iv) Goalpara are shown in Figure 1.



Source: FREMAA and WRD

#### **Dibrugarh Subproject**

The proposed Dibrugarh subproject is partly located in Dibrugarh District and partly in Tinsukia District. The subproject areas of Dibrugarh are located from Nagaghuli to Chaulkhowa on the south bank of Brahmaputra (see Appendix 1a). The subproject covers Dibrugarh Town area and its adjoining areas up to Oakland at upstream to Bogibeel areas at downstream. The areas of Tinsukia proposed under this subproject are located in the district of Tinsukia on the south bank of Brahmaputra. The project covers South Bank of Brahmaputra from Saikhowaghat - Milanpur area at upstream to Dinjan army camp areas at downstream.

Project involves; (i) construction of bank revetment and apron works with geo-bag for a total length of 21.26 km of which 11.86 km is in Dibrugarh and 9.4 km is in Tinsukia, (ii) adaption works for 4.65 km in Dibrugarh, (iii) pro-siltation measures by providing 173 numbers of P.S.C porcupine screen over 3 layers are proposed of which 72 screens at 5 locations in Dibrugarh and 101 screens at 2 locations in Tinsukia. Further, construction of a 1.2 km (new) close gap in embankment is proposed at Maijan Beel in Dibrugarh which includes a RCC triple shutter sluice gate with fish passes. The project also proposes revival of Maijan beel with nature-based solutions (NbS).

#### **Morigaon Subproject**

The subproject area falls in Morigaon District of Assam. The subproject sites are situated between Mikirgaon in Laharighat revenue circle and Garubandha area in Mayong revenue circle. The subproject sites are under Laharighat, Bhuragaon and Mayong Revenue Circles respectively in Morigaon District of Assam. It covers thickly populated settlements of Pambori, Kathani, Bagalipara, Mohmari Pathar, Tengaguri Kachari Gaon, Borhollow kanda, 2 No Borkur, Balidunga, Kupatimari, Bhuragaon Rev.Town, Dighaliati, Baramari Pam, Baramari Gaon, Pabakhati, Garubandha etc. See Appendix 1b for reference.

There are four project components under the subproject: (i) construction of riverbank revetment and apron works with geo-bags at 5 locations for a total of 15.65 km (Mikirgaon - Kathani - Tengaguri area for 7.5 km, Kupatimari - Balidunga area for 1.9 km, Upstream of Panchali Spur for 0.25 km, Down strean of Panchali Spur to Baralimari for 2 km and Gagolmari to Garubandha for 4 km), (ii) upgrading embankment works for 1.15 km (iii) adaption works/emergency contingency for 0.25 km and (iv) 7 porcupine screens over 3 layers of pre-stressed concrete covering 1 km.

## Palasbari-Gumi/Guwahati West Subproject

Subproject area in Kamrup District of Assam. The subproject sites are situated between Palasbari to Lotordia N.C area on the south bank of the mighty Brahmaputra River. This is under Palasbari Revenue Circle, Goroimari Revenue Circle and Chamaria Revenue Circles in Kamrup District, Assam. The subproject area covers very thickly populated villages of Kalitapara, Guimara Simina, Makadhuj, Futuri, Gumi, Borkhat, Panikhaity, Lotordia N.C. etc areas.

This subproject is continuation of flood protection works along the Brahmaputra River in Palasbari and Gumi areas. There are four project components under Palasbari reach: (i) bank protection works at Dakhala (Kalipatara) area for a reach of 0.8 km; (ii) bank protection works at Guimara for a reach of 0.2 km; (iii) bank protection works at Simina area for a reach of 0.64 km; and (iv) bank protection works in between Makadhuj spur and land spur no 1 at Futuri for a reach of 1.45 km. There are four components under Gumi reach: (i) bank protection works at Gumi area for a reach of 0.85 km; (ii) bank protection works at Borakhat area over a reach length of 3.9 km; (iii) bank protection works at Panikhaity area over a reach length of 1.1 km; and (iv) bank protection works at Lotordia N.C area for a reach length of 2.6 km. (Appendix 1c)

#### **Goalpara Subproject**

The project area falls in Goalpara District of Assam. The subproject sites are situated between Baladmari Char to Pahartali area, Goalpara Town protection tie bund/spur Natunbasti near and Chunari to Jaleswar area. The first two locations are in the vicinity of Goalpara Town, on the south bank of the Brahmaputra River under Matia, Balijana & Lakhipur Revenue Circles respectively in Goalpara District of Assam.

There are four project components under the subproject: (i) new embankment from end of Goalpara town protection tie bund to Hurkakuchi near Karbala area for 2.08 km (ii) construction of riverbank revetment works and apron works with geo-bags at 3 locations for a total of 11.35 km (Baladmari char to Pahartali area for 2.35 km, Goalpara town protection tie bund – Notunbasti

for 3 km & Chunari to Jaleswar area for 6 km) (iii) adaption works/emergency contingency for 0.25 km and (iv) 6 porcupine screens over 3 layers of pre-stressed concrete covering 4.5 km.

Figure 2: Use of Geo textile bags for anti-erosion works



Source: ADB TA Consultant

Figure 3: Presence of old Porcupine screens in Project Area<sup>76</sup>



#### **Project Benefits**

After implementation of the project, large area will be protected for erosion and floods and will give benefit to the people for cultivation etc. Many school buildings, Government institutions, rural hospitals, public utility buildings, industrial setups will be safe from the grip of erosion of Brahmaputra River. Hence, it will be great help for maintaining socio-economic development of the people for a vast area. Furthermore, the most important communication to the local people will also be in future after implementation of the project. Summary of the scope of works under the project is shown in Appendix 2.

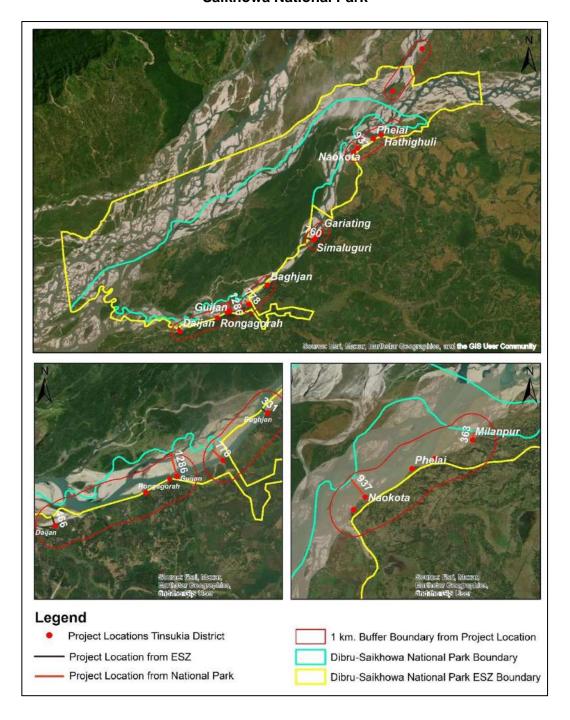
<sup>&</sup>lt;sup>76</sup> Existing works by WRD in Dibrugarh subproject area (Tinsukia District) and in Baladmari char to Pahartali & Chunari to Jaleswar areas of Goalpara subproject area.

## III. Biodiversity Baseline in Subproject Areas

## **Biodiversity in Dibrugarh Subproject**

A 1 km radius map were prepared to highlight protected area and eco – sensitive zone boundary of Dibru-Saikhowa. The detailed map is given in Figure below.

Figure 4: 1 km radius map of Dibrugarh Subproject Locations earmarking Dibru-Saikhowa National Park



## **Existing landscape in Dibrugarh Subproject**

The subproject area is dominated by tea gardens, followed by settlement and less proportion of agriculture area. Few patches of land with no local use were also noticed, particularly in Bogibeel and ADB's trance I and II areas. Plantations are mainly human induced.

## Mammalian Species in Dibrugarh Subproject

Based on secondary information, about 11 mammalian species falls under critically endangered (CR), endangered (EN), and vulnerable (VU) as per International Union for Conservation of Nature (IUCN) Red data List. Due to Dibru-Saikhowa National Park at the opposite bank of Brahmaputra River, there are reported presence of Chinese Pangoline (*Manis pentadactyla*, CR), Wild Water Buffalo (*Bubalus arnee*, CR), Ganges River Dolphins (*Platanista gangetica*, EN), Indian Hog Deer (*Axis porcinus*, EN) Asian Elephants (*Elephas maximus*, EN), Tiger (*Panthera tigris*, EN), Fishing Cat (Prionailurus viverrinus, VU), Asian Small-Clawed Otter (*Aonyx cinereus*, VU), Gaur (*Bos Gaurus*, VU), Sambar (*Rusa unicolor*, VU), and Leopard (*Panthera pardus*, VU). During primary survey at the proposed subproject area, no mammalian species were recorded/sited within construction zone and within 1 km radius.

Brahmaputra river is famous for Ganges River Dolphins (*Platanista gangetica*). During aquatic mammalian survey along the river bed specially where bank protection are proposed, consultation with locals, fishermen are undertaken. During primary survey the river course are far from the bank, except few. There are 12 sites in the Dibrugarh subproject were identified under bank protection works. Dolphin's distribution in the study area (1km radius) is summarized below.

Table 1: Distribution of Dolphins in Dibrugarh Subproject Area

Project	LAC	Revenue Circle	Dolphins D	Distribution
			Within 100	Beyond 100 to 1 km
Chaulkhowa	Moran	Dibrugarh West	ı	+
Milanpur to Hatighuli	Doomdooma	Doomdooma	-	+
Nagaglulit	lathowal	Dibrugarh East	1	-
Maijan Reach2	lathowal	Dibrugarh East	1	+
Nagakhelia	Dibrugarh	Dibrugarh East	1	-
Baghjan to	Chabua/	Tinsukia	-	-
Notungaon	Doomdooma			
Simalugurisara	Doomdooma	Doomdooma	+	+
Mohanaghat	Dibrugarh	Dibrugarh East	-	-
Amoragurd	Dibrugarh	Dibrugarh East	ı	-
ADB T-I-Mothala	Lahowal	Dibrugarh East	-	+
ADB T-II, D-3	Dibrugarh	Dibrugarh East	-	-
Gariating gaon	Doomdooma	Doomdooma	-	-

Source: LASA Primary Survey; Symbol: - Not Reported; + Reported; ©Reported during monsoon

## Avifauna Species in Dibrugarh Subproject

Based on primary survey and secondary findings, 61 species of birds are reported. Two vulnerable (VU) species, particularly *Ortygornis gularis* and *Streptopelia turtur* are noted.

Table 2: Vulnerable species of birds noted from site survey

Common Name	Scientific Name	Reported	Study Method	Sadia	Dibrugarh	Doomdooma	Tinsukia	Study area	Habitat
Swamp francolin	Ortygornis gularis	Secondary Source	-	-	-	-	-	Buffer Zone	-
European Turtle-dove	Streptopelia turtur	Sighted	Walk Through Methods	1	-	-	-	Outer buffer Zone	Orchids

## Reptilian Species in Dibrugarh Subproject

Based on Integrated Biodiversity Assessment Tool (IBAT) report, there are species like Black Softshell Turtle (*Nilssonia nigricans*, CR), Assam Roofed Turtle (*Pangshura sylhetensis*, CR), Spotted Pond Turtle (*Geoclemys hamiltonii*, EN), Indian Softshell Turtle (*Nilssonia gangetica*, EN) and King Cobra (*Ophiophagus hannah*, VU) Category of IUCN Red Data Book. However, only 5 species of reptiles are reported from the buffer zone. These are common Indian Skink, house gecko, garden lizard, rat snake and cobra.

## Fish Species in in Dibrugarh Subproject

To record the distribution of fish species in 1 km study area. All fishing point near settlements were surveyed. Based on primary survey from the study area in Brahmaputra River, species found were Labeo gonius, Bagarius bagarius, Cirrhinus mrigala, Cirrhinus reba, Labeo bata, Labeo calbasu, Labeo rohita, Mystus tengra, Channa marulius, Channa punctata, and Rita rita. Species of fish reported based on secondary source were Mystus bleeker, , Wallago attu, Channa bleeheri These are sold in local markets. Fish like Wallago attu and Bagarius bagarius has been listed under VU Category of IUCN Red Data Book.

## **Biodiversity in Morigaon Subproject**

## Landscape characteristic in Morigaon Subproject Area

The subproject sites fall in lower assam division, which is characterized by moist deciduous forests. These forests are further described as Sal Forests and Mixed Deciduous Forests. Based on land-use distribution map, the project sites falls within agriculture land-use (dominant) distribution followed by settlement area. From edge of river towards land, agriculture production is the main source income of the locals. During primary survey growth of paddy, chillis, mustards, maize, brinjal, cabbage, capsicum, gourd, better gourd, sweet potato, tomato, potatoes, etc are recorded from the subproject sites. Further, it was noted that the surface are barren except at few locations where agriculture practice are noticed.

## **Terrestrial Mammalian Diversity in Morigaon Subproject**

The project area does not harbour rich mammalian habits. The subproject within 1 km study area has dominant agrarian habitats and no forest, wildlife national park, sanctuary nor protected area. This has also been confirmed by forest department.

Based on interaction with farmers and locals, the species reported in the study area are Jungle cat (Felis chaus), Asian Elephant (Elephas maximus), Leopard cat (Felis bengalensis), Wild pig (Sus scrofa), Small Indian civet (Viverricula Indica), Indian Fox (Vulpes bangalensis), Rhesus macaque (Macaca mulatta), Mangoose (Herpestes javanicus) and Indian barking deer (Munitiacus muntjac). All the species are categorized under least concern, except Asian Elephant which is declared endangered as per IUCN Red Data Book. Elephants are reported occasionally in study area in search of food, but no notified corridor reported.

## **Aquatic Mammalian Diversity in Morigaon Subproject**

Based on primary survey and secondary information, aquatic mammalian species reported within 1 km radius are Smooth Indian Otter (*Lutra perspicillata*) is listed as Vulnerable (VU) and Ganges River Dolphin (*Platanista gangetica*) listed endangered under IUCN Red Data Book.

Distributions of Dolphins in project area is highlighted in table below. The finding is mainly based on the secondary survey through interaction with locals and fishermen. In most of the subproject site, river dolphins are not reported due to shallow depth. During monsoon when Brahmaputra River gets flooded, dolphins are reported in some sections. The details of sighting/ reporting is given in table below:

Table 3: Distribution of Ganges River Dolphins in Study Area Sub Project Zone -B

Project	LAC	District	Dolphins Distribution	
			Within 100	Beyond 100
				to 1 km
Silghat	Kaliobar	Nagaon	+	Sighted
Gagalmari –	Jagiroad	Morigain	-	+
Garubandha	(Mayong)			
Baralmari	Laharighat	Morigaon	-	-
Mikirgaon	Laharighat	Morigaon	-	©
Paken	Gohpur	Bisanath	-	-
Kalibari	Tezpur	Sonitpur	-	©
Zahaz Ghat	Tezpur	Sonitpur	-	+
Berachburi	Tezpur	Sonitpur	-	©
Jarani	Tezpur	Sonitpur	-	-
Bharasingri	Tezpur	Sonitur	-	@

Symbol: - Not Reported; + Reported; ©Reported during monsoon

## **Avifauna Diversity in Morigaon Subproject**

The total population avifauna reported are 282 species within 1 km radius according to reports. Based on primary survey and secondary sources about 27 bird's species of avifauna are recorded from the subproject area. The 25 bird species falls as least concern, and Turtle Dove (Streptopelia turtur) is VU and Greater Adjutant (Leptoptilos dubius) is EN as per IUCN Red List.

## **Reptiles in Morigaon Subproject**

Local farmers, people residing near banks and forest department were consulted to establish information of reptilian species and habitats in the Morigaon Subproject area. Based on interactions, 8 reptilian species were noted from during survey. These species were rat snake, cobra, common green whip snake, monitor lizard, gecko, Oriented Garden Lizard and Buff Striped Keelback. They were encounter by the farmers in agriculture fields, densely grown shrubs area and enters the houses during flooding. The reptiles reported in the study area are classified Least Concern by IUCN Red Data Book, except for the cobra (*Ophiophagus hanna* VU).

## Fish Species in Morigaon Subproject

Fishermen and local fish market people were consulted to collect fish distribution in the Morigaon Subproject area. During surveys, fishing activity were also visited to interact with local fishermen and record fish catch. Based on the overall survey about 15 species of fishes were recorded from the study area from Brahmaputra River, marshy area and ponds. The species reported were Dwarf Tengra (Mystus), Cirrhinus mrigala, Cirrhinus reba, Labeo bata, Labeo calbasu, Labeo rohita, Mystus bleeker, Mystus. tengra, L. calbasu, L. gonius, Rita rita, Channa bleeheri, Channa marulius, Channa. punctata, etc. These are sold in local markets. None of the

fish species reported falls under IUCN RED list.

## Biodiversity in Palasbari-Gumi/ West Guwahati Subproject

## Landscape characteristic in Palasbari-Gumi/ West Guwahati Subproject

The subproject sites are mostly dominated by agricultural land. About 70 to 75 % of project area is under agriculture practices. During primary survey, growth of vegetables followed by maize were common. Based on primary survey and interaction with farmers, one crop are harvested annuals. The common vegetable reported in core zone are potato, sweet potatoes, cabbage, cauliflowers, brinjal, tomatoes, mustards, spinaches, Dhania, Gourd, better Gourd, mustard, etc. Under crop, maize are common cash crops. Trees species falling within proposed bank protection works have sparce distribution of trees. This is due to annual flooding of the area resulting in loss of trees.

Brahmaputra river is famous for its riparian habitat. Which keeps on changing due to high current in watter and annual flooding during monsoon. There exists no well-established riparian habitat. This is due to large portion of the bank are cut annually. During primary survey, the locals fears that the existing portion where we are doing survey may not exists due to cutting and erosions of banks. Walk through and transect methods were adopted to record the hydrophytes reported within the core zone. The sandbars formed in the Brahmaputra bank were also survey to study the establishment of grass land and for herbaceous habitats. The species reported during survey were elephant grass (*Pennisetum purpureum*), *Phragmites karkar*, *Ipometa aquatica*, *Ipomea carnea*, *Eichhornia crassipes*, *Sagittaria sagittifolia*, *Colocasia alocasia*, etc.

## Terrestrial Fauna in Palasbari-Gumi/ West Guwahati Subproject

The project area does not harbour rich mammalian habits. This is mainly due to human induced agrarian habitat. There are no forest, wildlife national park, sanctuary nor protected area within 1 km radius. Based on interaction with farmers and locals, the species reported in the study area are Jungle cat (*Felis chaus*), Wild pig (*Sus scrofa*), Small Indian civet (*Viverricula Indica*), Indian Fox (*Vulpes bangalensis*), Rhesus macaque (*Macaca mulatta*), Mangoose (*Herpestes javanicus*), etc. All the species reported from the study area are categorized as Least Concern as per IUCN Red Data Book.

#### Avifauna Diversity in Palasbari-Gumi/ West Guwahati Subproject

Assam is one of the "endemic bird areas" in the world. With 950 bird species, the State is home to 53.5% of the bird species found in the Indian Sub-Continent. To establish the presence of birds in the subproject areas. Various survey methods like spot count, walk through, transect and call detection methods were adopted. Based on the survey (i.e primary and secondary

source), about 27 species of birds are reported. All remaining of these bird species fall as least concern according to IUCN Red List.

## Reptilian Species in Palasbari-Gumi/ West Guwahati Subproject

Reptilian species like lizards and snakes are reported in agricultural field. During flooding, they enters the settlements area and houses. Snake bite is uncommon. The reptilian species reported are common Indian skink, house gecko, garden lizard, rat snake, cobra and common krait. Among the reptiles King Cobra (*Ophiophagus Hannah*) is classified as VU in the IUCN Red List.

## Fishes Species in Palasbari-Gumi/ West Guwahati Subproject

All fishing point near settlements were surveyed to record distribution of fish species in 1 km study area. There were 11 species of fishes were reported from the study area in Brahmaputra River. Based on primary survey, the species reported were *Cirrhinus mrigala*, *Cirrhinus reba*, *Labeo bata*, *Labeo calbasu*, *Labeo rohita*, *Mystus tengra*, *Channa marulius* and *Channa punctata*. Species of fishes reported based on secondary source were *Mystus bleeker*, *Wallago attu*, *and Channa bleeheri*. Fish like *Wallago attu* has been listed under vulnerable Category of IUCN Red Data Book.

#### Aquatic Mammalian Species in Palasbari-Gumi/ West Guwahati Subproject

Brahmaputra river is famous for aquatic mammalian species i.e fresh water dolphins (*Platanista gangetica*). It is reported all over Brahmaputra River were depth of water and counter current for fish hunting exist. This dolphin species is categorized as EN as per IUCN Red Data Book.

Consultation with locals and fishermen were undertaken during aquatic mammalian survey along proposed bank protection. During primary survey, the river course are far from the bank and dried and exposed. At few sites, water course in form of small channels with depth less than meter were noticed. Not suitable for dolphin's habitat. However locals also confirm that during monsoon, dolphins are observed towards the main flow of the river and don't approach the river banks.

Table 4: Ganges River Dolphin distribution in project influence area (1km radius)

Name of Project	LAC	Stretch (m)	Dolphins Distribution	
			Within 100	Beyond 100 to 1 km
Gumi	Goroimari	850	-	+
Borakhat	Goroimari	3900	-	-
Panikhaity	Chamaria	1100	-	+
Lotordia NC	Chamaria	2600	©	+
Dakhala	Palashbari	800	©	+
Guimara	Palashbari	200	-	+
Simina	Palashbari	640	©	+
Makadhu spur	Palashbari	1450	©	+

Symbol: - Not Reported; + Reported; ©Reported during monsoon

## **Biodiversity in Goalpara Subproject**

#### Landscape characteristic in Goalpra Subproject Area

Based on land-use distribution, the Goalpara Subproject sites are falling within agriculture land-use and settlement area. These settlements are surround by orchids, tree plantation on bunds and within agriculture lands. After floods recedes post monsoon, cultivation of vegetable (winter season) are being undertaken such as french beans, tomotoes, potatoes, cabbage, cauliflower, beet root, spinaches, spring onion, etc. During primary survey, growth of paddy, chilis, mustards, maize, brinjal, etc were noted. These vegetables are sold to local vendors, which are later source to main nearby town.

#### Terrestrial Mammalian Diversity in Goalpara Subproject

The subproject area does not harbour abundant mammalian habitats. Based on interaction with farmers and locals, the species reported in the study area are Jungle cat (*Felis chaus*), Wild pig (*Sus scrofa*), Small Indian civet (*Viverricula Indica*), Indian Fox (*Vulpes bengalensis*), Rhesus macaque (*Macaca mulatta*), Mangoose (*Herpestes javanicus*) and Indian barking deer (*Munitiacus muntjak*).

## **Aquatic Mammalian Diversity in Goalpara Subproject**

The aquatic mammalian species reported within 1 km radius are Smooth Indian Otter (*Lutra perspicillata*) is listed as Vulnerable (VU) and Ganges River Dolphin (*Platanista gangetica*) listed endangered under International Union for Conservation of Nature (IUCN) Red Data Book. Distributions of Dolphins in project area is highlighted in table below. The finding is mainly based

on the secondary survey through interaction with locals and fishermen.

Table 5. Distribution of Ganges River Dolphins in Goalpara study area

Project	LAC	Dolphins D	istribution
		Within 100	Beyond 100
			to 1 km
Baladmari to Pahartali	Goalpara East	©	©
Chenimari	Chenga	-	@
Natunbasti	Goalpara East	-	+
Chunari to Joleshwar	Goalpara West and Joleswar	©	©
Goalpara Town	Goalpara East	-	+
Sluice 1	Goalpara East	-	-
Sluice 2	Goalpara East	-	-
Sluice 3	Jaleswar	-	-
Jadavpur to Dongra	Baghbar	+	+
Nosheet to Baghbar	Baghbar	@	+
Sunderpara to Sujyomoni	South Salmara	@	+
Monich to Katdanga	South Salmara	@	+

Symbol: - Not Reported; + Reported; ©Reported during monsoon

Based on Assam Inland Water Transport Project, Dolphin Study Report (AIWTDS) 2019. The Dolphins population in the project area based on AIWTDs report is given in table below.

Table 6: Ganges River Dolphin's population in the subproject area (AIWTDS Report)

Location Name	No.of Dolphins Sighted
Fakirganj to South Salmara	12
Dhubri to Jaleswar	2
Dhubri to Ghat up & Down	7
Total Population	21

Source: AIWTDS Report

#### Avifauna Diversity in Goalpara Subproject

There are 45 species of birds from Assam, which are listed in the Indian Red Data Book. Based on primary survey and secondary source in the project area about 24 bird's species are reported from the study area. All species falls under Least Concern (LC) as per IUCN Red Data Book – 2022-2.

## Reptiles Diversity in Goalpara Subproject

No reptilian species were noticed during primary survey. Based on secondary information and interaction with local farmers, the species reported area rat snake, cobra, Common Green whip snake, Monitor Lizard, Gecko Oriented Garden Lizard and Buff striped Keelback. They are mostly reported from the field and densely grown shrubs. All the reptiles reported in the study area are

rated Least Concern by IUCN Red Data Book. Among the reptiles King Cobra (*Ophiophagus Hannah*) is classified as VU in the IUCN Red List.

## Fish Species in Goalpara Subproject

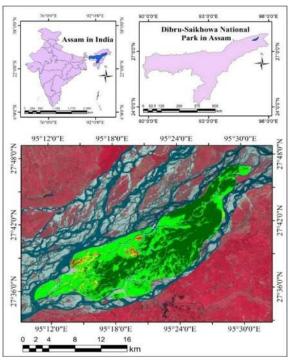
11 species reported from the study area in Brahmaputra River and from marshy area are Cirrhinus mrigala, Cirrhinus reba, Labeo bata, Labeo calbasu, Labeo rohita, Mystus bleeker, Mystus. tengra, Wallago attu, Channa bleeheri, Channa marulius, Channa. punctata, etc. These are sold in local markets. Fish like Wallago attu has been listed under vulnerable Category of IUCN Red Data Book.

#### IV. Protected Areas

Dibru-Saikhowa National Park represents the "North Eastern India-Brahmaputra Valley Biogeographical Province". Having rich flora and fauna being the transition zone of two major biodiversity hot spots, which supports diverse fauna well adopted to life in terrestrial, aquatic and arboreal ecosystems. This National Park supports astonishingly rich flora including 28 tree species, 26 species of shrubs, 2 species of parasitic plants, 17 species of grasses, 16 species of aquatic plants, 3 species of marshy plants, 4 species of climbers and scandens, 5 species of canes, 13 species of orchids, and 6 threatened medicinal plant species.

Dibru-Saikhowa National Park is a habitat for many animals and birds with a total of 36 species of mammals belonging to 10 orders and 19 families and 27 genera are recorded in the core, out of which 12 belonged to Schedule-I. Feral horses are one of the prime mammal species available in the park. The National Park supports 11 species of turtles, 9 species of lizard including two species of monitor Lizards, 18 species of amphibian, 104 species of fish, 23 different species of snakes and 104 species of butterflies besides having a huge number, about 500 species, of avifauna. The area also attracts Migratory birds and is a feeding ground for a variety of aquatic and terrestrial birds.





PUBLIC. This information is being disclosed to the public in accordance with ADB's Access to Information Policy.

<sup>&</sup>lt;sup>77</sup> Source: Shah, R.K., Shah, R.K. Forest Cover Change Detection Using Remote Sensing and GIS in Dibru-Saikhowa National Park, Assam: A Spatio-Temporal Study. *Proc. Natl. Acad. Sci., India, Sect. B Biol. Sci.* (2023). <a href="https://doi.org/10.1007/s40011-023-01449-4">https://doi.org/10.1007/s40011-023-01449-4</a>

## V. Critical Habitat (CH) Assessment

CH Assessment is a process to identify areas with high biodiversity value, which are considered particularly sensitive to impacts and where special attention must be given. The CH Assessment process commences with initial biodiversity screening to identify potential CH trigger habitats or species present within 1 km of the study area (area of analysis or AoA). If such triggers are present the following process should then be followed:

- 1. Define the AoA area of analysis to be used for the assessment. The extent of this area will depend on the biodiversity features of interest and the ecological functions required to maintain them.
- 2. Determine trigger species and habitats for which the analysis is to be undertaken. Undertake desktop review of available data to understand the biodiversity within the landscape.
- 3. Confirm biodiversity triggers likely to meet critical habitat criteria to each biodiversity feature (see detailed information on trigger thresholds below).
- 4. Determine critical habitat based on assessment of all collected data.

Critical habitat is a subset of both natural and modified habitat that deserves particular attention due to high biodiversity value, which includes at least one or more criterion. The critical habitat definition of ADB SPS 2009 uses the different criteria defined in the IFC's Guidance Note 6 Biodiversity Conservation and Sustainable Management of Living Natural Resources (updated on 2019). There is no one criterion more important than any other for critical habitat designations or for determining compliance with SPS 2009. These values are referred to as "critical habitat criteria", where each is described in the subsequent paragraphs and assessment of each species considered in the assessment.

**Criterion 1.** The first criterion is the presence of areas required for the survival of critically endangered or endangered species. The details to allow accurate assessment is as follows:

- Areas that support globally important concentrations of an IUCN Red-listed EN or CR species (≥0.5% of the global population AND ≥ 5 reproductive units GN16 of a CR or EN species)
- Areas that support globally important concentrations of an IUCN Red-listed Vulnerable (VU) species, the loss of which would result in the change of the IUCN Red List status to EN or CR and meet the thresholds in GN72(a)
- c) As appropriate, areas containing important concentrations of a nationally or regionally listed EN or CR species

Table 7: Criterion 1.a or areas that support globally important concentrations of an IUCN **Red-listed EN or CR species** 

Common Name/ Scientific Name/ IUCN RED List category	Subprojects	Comments/ Analysis	Critical Habitat Likelihood
Chinese Pangoline ( <i>Manis pentadactyla</i> ) CR	Dibrugarh	Species is recorded at the Dibru-Saikhowa National Park located in Dibrugarh and Tinsukia Districts, which in the opposite bank of the subproject. See Chapter IV (Protected Area) for details of distance.	Unlikely
Wild Water Buffalo ( <i>Bubalus arnee</i> ) CR	Dibrugarh	Dibru-Saikhowa National Park, which is a complex of wetlands, grasslands, littoral swamps and semi-evergreen forests, an ideal habitat of the species. However, no data to support Criterion 1a.	Unlikely
Ganges River Dolphins ( <i>Platanista</i> <i>gangetica</i> ) EN	All subprojects	There are approximately 2,500-3,000 Ganges river dolphins left living in the wild. 78 No actual number of individual recorded during surveys, however local people accounted sightings of this species at main channel of Bhramaputra River.	Possible
Indian Hog Deer (Axis porcinus) EN	Dibrugarh	Dibru-Saikhowa National Park, which is a complex of wetlands, grasslands, littoral swamps and semi-evergreen forests, an ideal habitat of the species. However, no data to support Criterion 1a.	Unlikely
Asian Elephants ( <i>Elephas maximus</i> ) EN	Dibrugarh Morigaon	Population of this species has become separated from the South Bank due to expansion of Guwahati City, clearing of forest for jhum and increased human habitation along National Highway. By district, this population occurs in Golaghat, Karbi Anglong, Nagaon, North Cachar Hills, Morigaon and Kamrup in Assam. <sup>79</sup>	Unlikely
Tiger ( <i>Panthera tigris</i> ) EN	Dibrugarh	This species is found in Dibru-Saikhowa National Park and not along subpprject sites.	Unlikely

<sup>&</sup>lt;sup>78</sup> https://wwfint.awsassets.panda.org/downloads/ganges river dolphin 2019.pdf
<sup>79</sup> https://www.academia.edu/102148937/Status and conservation of the Asian Elephant Elephas maximus in no rth eastern India

Common Name/ Scientific Name/ IUCN RED List category	Subprojects	Comments/ Analysis	Critical Habitat Likelihood
Greater Adjutant (Leptoptilos dubius) EN	Morigaon Palasbari- Gumi	Kamrup District in Assam is known to be a stronghold for the species, with almost 75% of its population in Assam found in this district. However, no data to support Criterion 1a.	Unlikely

able 8: Criterion 1.b or Areas that support globally important concentrations of an IUCN Red-listed Vulnerable (VU) species

Common Name/ Scientific Name/ IUCN RED List category	Subprojects	Comments/ Analysis	Critical Habitat Likelihood
Fishing Cat ( <i>Prionailurus</i> viverrinus)	Dibrugarh	The Fishing Cat is widely distributed in South and Southeast Asia from Pakistan in the west to Cambodia in the east, and from the Himalayan foothills in the north to Sri Lanka and peninsular Thailand in the south. <sup>80</sup> Potential impact of subproject will not contribute to loss of this species and result in the change of the IUCN Red List status to EN or CR.	Unlikely
Asian Small-Clawed Otter (Aonyx cinereus)	All subprojects	It has a broad distribution range, extending from India in South Asia eastwards through Southeast Asia, including Lao PDR, Malaysia, Myanmar, Cambodia, Bangladesh and Indonesia to Palawan, Philippines (Mason & Macdonald 1986; Wozencraft 1993; Hussain 2000; Hussain et al. 2011). In India it occurs in West Bengal, Assam, and Himachal Pradesh, and in southern Indian hill ranges of Coorg. 1918 Potential impact of subproject will not contribute to loss of this species and result in the change of the IUCN Red List status to EN or CR.	Unlikely
Gaur (Bos Gaurus)	Dibrugarh	Occurs in most of the larger protected areas such as Kaziranga National Park, Manas National Park, Nameri National Park, Dibru-Saikhowa Wildlife Sanctuary and Garampani Wildlife Sanctuary. No subproject site is proposed within its habitat.	Unlikely
Sambar (Rusa unicolor)	Dibrugarh	This species occurs is Dibru-Saikhowa Wildlife Sanctuary. No subproject site is proposed within its habitat.	Unlikely
Leopard (Panthera	Dibrugarh	This species occurs is Dibru-Saikhowa Wildlife	Unlikely

https://www.iucnredlist.org/species/18150/221434864#population
 https://cites.org/sites/default/files/eng/cop/18/prop/020119 d/E-CoP18-Prop draft-Aonyx-cinereus.pdf

pardus)		Sanctuary. No subproject site is proposed within its habitat.	
Swamp Francolin (Ortygornis gularis)	Dibrugarh	Native to the foothills of the Himalayas in Northern India and Nepal. <sup>82</sup> Potential impact of subproject will not contribute to loss of this species and result in the change of the IUCN Red List status to EN or CR.	Unlikely
Helicopter Catfish (Wallago attu)	Dibrugarh Goalpara Palasbari-Gumi	This freshwater species is widespread, occurring all across India, Pakistan, Sri Lanka, Nepal, Bangladesh, Myanmar, Laos, Thailand, Vietnam, Cambodia and Java in Indonesia. Its extent of occurrence is estimated at 10,446,620 sq. km.83	Unlikely
Bagar Fish ( <i>Bagarius</i> bagarius)	Dibrugarh	This species is widespread throughout South and Southeast Asia. Potential impact of subproject will not contribute to loss of this species and result in the change of the IUCN Red List status to EN or CR.	

There is no species identified as under Criterion 1c. Please see table below.

Table 9: Criterion 1c or areas containing important concentrations of a nationally or regionally listed EN or CR species

Common Name/ Scientific Name/ IUCN RED List category	Comments/ Analysis	CH Likelihood
Chinese Pangoline (Manis pentadactyla) CR	This species occurs in the Himalayan foothills of Nepal, southern Bhutan, north and northeastern India, northeast, northwest and southeastern Bangladesh, northern and western Myanmar, to northern and Annamite regions of Lao PDR and northern Viet Nam, and part of northwestern Thailand. <sup>84</sup>	Unlikely
Wild Water Buffalo ( <i>Bubalus arnee</i> ) CR	Wild water buffalos occur in India, Nepal, Bhutan, Thailand, and Cambodia, with an unconfirmed population in Myanmar. They have been extirpated in Pakistan, Bangladesh, Laos, and Vietnam. They are associated with wet grasslands, swamps and densely vegetated river valleys. In India, they are largely restricted to in and around Kaziranga, Manas and Dibru-Saikhowa National Parks, Laokhowa Wildlife Sanctuary and Bura Chapori Wildlife Sanctuary and in a few scattered pockets in Assam; and in and around D'Ering Memorial Wildlife Sanctuary. <sup>85</sup>	Unlikely

BirdLife International (2016). "Francolinus gularis". IUCN Red List of Threatened Species. 2016: e.T22678733A92785771.

https://www.iucnredlist.org/species/pdf/174784999 https://www.iucnredlist.org/species/12764/168392151#geographic-range https://www.thainationalparks.com/species/wild-water-buffalo

Common Name/ Scientific Name/ IUCN RED List category	Comments/ Analysis	CH Likelihood
Ganges River Dolphins ( <i>Platanista gangetica</i> ) EN	This species is found in the muddy river waters of India, Nepal, Bhutan, and Bangledesh in the Ganges, Brahmaputra, Meghna, Karnapuli and Hoogli river systems. This freshwater species may migrate to tidal waters during the rainy season, and during the dry season they migrate away from areas where temperatures and/or salinity rise significantly.86	Unlikely
Indian Hog Deer ( <i>Axis</i> porcinus) EN	Historically occurred from Pakistan, throughout northern and northeastern India, including the Himalayan foothill zone, east across non-Sundaic Southeast Asia and, marginally, southern Yunnan province <sup>87</sup>	Unlikely
Asian Elephants (Elephas maximus) EN	The species occurs in Bangladesh, Bhutan, India, Nepal, and Sri Lanka in South Asia and Cambodia, Indonesia (Kalimantan and Sumatra) Lao PDR, Malaysia (Peninsular Malaysia and Sabah), Myanmar, Thailand, and Viet Nam in South-east Asia. Feral populations occur on some of the Andaman Islands (India).88	Unlikely
Tiger (Panthera tigris) EN	Inhabits parts of India, but it is possible to find some populations in Nepal, Bhutan, and Bangladesh.89	Unlikely
Greater Adjutant (Leptoptilos dubius) EN	The total population is estimated to number 800-1,200 mature individuals, roughly equivalent to 1,200-1,800 individuals in total. This is based on estimates of 650-800 birds in Assam, India, plus 150-200 birds in Cambodia, as well as at least 156 birds in Bihar state, India, which may have dispersed from the Assam population. <sup>90</sup>	Unlikely

**Criterion 2.** This includes restricted-range species or endemic plants and animals, which have limited extent of occurrence (EOO). As an example, terrestrial vertebrates and plants having EOO of less than 50,000 square kilometers (km²) are involved in this criterion. The threshold for Criterion 2 is the following:

Areas that regularly hold  $\geq$ 10% of the global population size AND  $\geq$ 10 reproductive units of a species.

There is no species identified as under Criterion 2. The existing species of plants and animals found within the AOO are widely spread throughout the region and globe.

<sup>86</sup> https://www.marinebio.org/species/south-asian-river-dolphins/platanista-gangetica/

https://www.iucnredlist.org/species/41784/22157664#geographic-range

<sup>88</sup> https://www.iucnredlist.org/species/7140/45818198#geographic-range

<sup>89</sup> https://www.tigers-world.com/tiger-habitat/

<sup>90</sup> http://datazone.birdlife.org/species/factsheet/greater-adjutant-leptoptilos-dubius/details

**Criterion 3.** Habitats or sites that are critical for the survival of migratory<sup>91</sup> and congregatory species<sup>92</sup>. Thresholds for Criterion 3 are the following:

- a) ≥ 1% of the global population of a migratory or congregatory species at any point of the species' lifecycle.
- b) Areas that predictably support ≥10% of the global population of a species during periods of environmental stress.

Along the 4 subproject areas, there is no migratory route of terrestrial wildlife species nor wildlife corridor. Thus, criterion 3 is not true for any terrestrial mammals.

Ganges River Dolphins and other aquatic animals use the river for movement from one stretch to other. The river dolphins are reportedly found mainly in the main channel of the Brahmaputra River. The migratory fish species like Hilsa (*Tenualosa ilisha*)<sup>93</sup> and Anguilla (*Anguila bengalensis*)<sup>94</sup> migrate through the main channel of the river i.e., through the deeper zones of the river. There is no data on the global population for the Ganges River Dolphins, Hilsa and Anguila. Hence, criterion 3 will not be able to be concluded for aquatic species.

The entire State of Assam falls within the Central Asian flyway and East Asian – Australian flyways. There are many migratory bird species that migrates through the subproject areas, and use riverine charland, islands or sand bars. Various types of water birds like Greylag Goose, Ruddy Shelduck, Geese and Swans, Cranes and Rails, Storks, Ibises and Spoonbills, Flamingoes, Gulb, Terns, Skimmers, Pelicans, Pintail Duck, and Indian Spot-Billed duck are seen visiting the river banks of Brahmaputra. However, there is no data that could support the number of individual migratory bird species and their respective global population. Hence, criterion 3 will not be able to be concluded for aquatic species.

**Criterion 4**. Areas with unique assemblages of species or that are associated with key evolutionary processes or provide key ecosystem services. According to IFC Guidance Note 6, the structural attributes of a region, such as its topography, geology, soil, temperature, and vegetation, and combinations of these variables, can influence the evolutionary processes that give rise to regional configurations of species and ecological properties. These are areas with distinct landscape features associated with particular evolutionary processes or populations of species, which are especially distinct and have special conservation concern due to the species' distinct evolutionary history.

There is no unique assemblages of species associated with key evolutionary processes or provide key ecosystem services in the proposed subproject areas, thus do not qualify as critical habitat under this criterion.

**Criterion 5.** areas having biodiversity of significant social, economic, or cultural importance to local communities.

<sup>&</sup>lt;sup>91</sup> Migratory species is defined as any wildlife of which a significant proportion of its members cyclically and predictably move from one geographical area to another (including within the same ecosystem).

<sup>&</sup>lt;sup>92</sup> Congregatory species are defined as species whose individuals gather in large groups on a cyclical or otherwise regular and/or predictable basis.

<sup>93</sup> Anadromous: migration of fish from sea to fresh water for breeding.

<sup>&</sup>lt;sup>94</sup> Catadromous: fish that lives in fresh water and breeds in sea.

<sup>95</sup> Migratory birds in wetlands of Assam - Sentinelassam

The rivers and wetlands serve as fishing grounds and irrigation sources, ensuring food security and agricultural productivity. In view of their importance to local communities, it would appear that only the fishing grounds should be classified as a priority economic importance. Locals were found to be fishing on the bank of the river with bamboo poles and nets and also using boats to lay nets across the smaller channels.

**Criterion 6.** Areas either legally protected or officially proposed for protection.

In Dibrugarh Subproject, no demarcation or any indication of boundary of Dibru-Saikhowa National Park exists. However, all the bank protection sites for Dibrugarh Subproject are adjacent to or within the eco-sensitive zone. Please see location of Dibrugarh Subproject river bank works in the table below.

Table 10: Location of Dibrugarh Subproject with respect to Wildlife Boundary and ESA

Locations of subproject sites	Wildlife Boundary	Eco-Sensitive Zone
Milanpur to Hatighuli	363 meters	Within
Phelai to Naokota	937 meters	Within
Gariating Gaon	-	760 meter Outside
Simaluguri Satra	-	Outside
Baghjan to Notun Gaon	331 meters	Within
Guijan	1286 meters	Within
Rungagorah to Dinjan	466 meters	Within

**Table 11: Summary of CH Assessment** 

Critical Habitat Trigger	Thresholds Adopted	Trigger Present	Applicable Subproject/s
Areas with high biodiversity value, including habitat required for the survival of critically endangered or endangered species	Areas that support globally important concentrations of an IUCN Red-listed EN or CR species (≥ 0.5% of the global population AND ≥ 5 reproductive units).	There are presence in the AOA. Possible critical habitat for 1 species (Ganges River Dolphin - EN).	All subprojects
	Areas that support globally important concentrations of an IUCN Red-listed Vulnerable (VU) species, the loss of which would result in the change of the IUCN Red List status to EN or CR and meet the thresholds in (a).	No	None
	As appropriate, areas containing important concentrations of a nationally or regionally listed EN or CR species	No	None

Critical Habitat Trigger	Thresholds Adopted	Trigger Present	Applicable Subproject/s
Areas having special significance for endemic or restricted-range species	Areas that regularly hold ≥10% of the global population size AND ≥10 reproductive units of a species.	No	None
Sites that are critical for the survival of migratory species  Areas supporting globally significant concentrations or	Areas known to sustain, on a cyclical or otherwise regular basis, ≥ 1 percent of the global population of a migratory or congregatory species at any point of the species' lifecycle.	No sufficient data hence inconclusive	None
numbers of individuals of congregatory species	Areas that predictably support ≥10 percent of the global population of a species during periods of environmental stress.	No sufficient data hence inconclusive	None
Areas with unique assemblages of species or that are associated with key evolutionary processes or provide key ecosystem services		No	None
Areas having biodiversity of significant social, economic, or cultural importance to local communities		Yes, due to fishing activities for local people	All Subprojects
Areas either legally protected or officially proposed for protection.	Such as areas that meet the criteria of the World Conservation Union classification, the Ramsar List of Wetlands of International Importance, and the United Nations Educational, Scientific, and Cultural Organization's world natural heritage sites.	Possible critical habitat due to proximity to Dibru-Saikhowa National park	Dibrugarh

## VI. Impact Assessment

The purpose of this chapter is to determine the subproject-related risks on biodiversity and critical habitat feature. Where there are likely potential impacts, mitigation measures are proposed to maintain the high biodiversity value in the project influence and/or affected areas. Further, to support the conditions necessary to maintain viable populations of species and other priority natural features.

SPS 2009 has provided the following requirements and for the proposed project to meet the necessary conditions, which are:

- (i) There are no measurable adverse impacts, or likelihood of such, on the critical habitat which could impair its high biodiversity value or the ability to function.
- (ii) The project is not anticipated to lead to a reduction in the population of any recognized endangered or critically endangered species or a loss in area of the habitat concerned such that the persistence of a viable and representative host ecosystem be compromised.
- (iii) Any lesser impacts are mitigated<sup>96</sup>

The proposed project will focus on appropriate mitigation and offset actions, to ensure net gain to biodiversity and critical habitat. Through application of the mitigation hierarchy and the implementation of the actions given in the biodiversity action plan (BAP), it will be considered that no measurable adverse or significant residual impacts as a result of flood protection works.

## **Potential Impacts**

Damage to wetlands or beels. Hasila Beel is the only wetland which has direct connection with the Brahmaputra River in Goalpara Subproject. Deepor Beel is the only wetland which has direct connection with the Brahmaputra River in Palasbari-Gumi Subproject. In Dibrugarh subproject, Maijan Beel is the only wetland which has direct connection with the Brahmaputra River. The other wetlands in the subproject areas are Urpad Beel (Goalpara Dubproject), Sonai beel which is a cluster of natural lakes namely Nandini, Mer, Sonai, Raumari, Dobarani, and Patiabandha beel (Morigaon subproject) and Maguri-Motapung Beel (Dibrugarh subproject). These are quite far away from the subproject interventions and are connected to the Brahmaputra River either upstream or downstream of the project interventions and shall thus not be affected by the proposed project activities.

<sup>&</sup>lt;sup>96</sup> Mitigation measures will be designed to achieve at least no net loss of biodiversity. They may include a combination of actions, such as post project restoration of habitats, offset of losses through the creation or effective conservation of ecologically comparable areas that are managed for biodiversity while respecting the ongoing use of such biodiversity by Indigenous Peoples or traditional communities, and compensation to direct users of biodiversity.

**Soil erosion.** Potential of an area to soil erosion depends on its topography, geological structure, rainfall, soil type and land use/land cover. In the subproject area, the topography of the terrain covering the alluvial plain is mostly flat plain except a few forested hills with elevation between 40 to 50 meters. The area also includes a large number of riverine tracts and sandy river island in the Brahmaputra River. Possibility of occurrence of gully and rill erosion is expected in the uncovered side slopes of embankments and other freshly cut or deposited areas. This is a problem that contractors may face when cutting the banks into desired slopes and subject to runoff from general rain. Quarrying of nearby sand bars to fulfill the requirement of construction materials and fill-up geo-bags may lead to erosion as well. During construction stage, soil cutting, embankment protection work will create soil erosion if the compaction not done properly.

**Water Quality.** Major source of surface water pollution during project construction phase will be sewage and wastewater generated from labor camps. For labourers, the contractor will establish a labour camp and produce sewage that may pollute land and other nearby water bodies if discharged untreated. The boat which are driven by diesel engine should be not spill fuel in water. The old engines in boats, where water from the river are taken in the diesel engine for cooling were common source of river water pollution.

**Air Quality.** During the construction phase, there will be two main sources of air emissions, i.e., mobile sources and stationary sources. Mobile sources are mostly vehicles involved in construction activities, whereas emissions from stationary sources include construction equipment and machinery, batching plants, diesel generator sets, excavation/grading activities etc. In addition to these, fugitive emissions will also form a major proportion of air pollution in the form of particulate matter from storage and handling of construction material.

**Noise.** During construction phase, noise will be generated from various activities such as clearing and grubbing, excavation, earthworks, borrow works, etc. There will be significant increase in vehicular movement for transportation of construction material. An increase in noise level is expected. However, the increase in noise levels will be localized, temporary in nature and mostly will be during daytime only.

**Disturbance to Vegetation.** There would be no major impact on terrestrial flora except cutting of trees during project intervention in the subproject area. There is no diversion of forest land. There is 1 notified protected area (Dibru - Saikhowa NP) within 1 km of the project intervention areas in Dibrugarh District and Tinsukia District. The present vegetation is primarily planted by the locals such as Semal (*Bombax ceiba*), Teak (*Tectona grandis*), Jackfruit (Artocarpus heterophyllus), Betel nut (Areca catechu), Date (*Phonix sylvestris*), Banana (*Musa sp.*), Coconut (*Cocos nucifera*), Peepal (*Ficus religiosa*), Cluster Fig (*Ficus glomerata*), Kadamb (*Anthocephalus cadamba*), Arjun (*terminalia arjuna*), *ziziphus mauritiana*, Mango (Mangifera indica), various species of bamboo (*Bambusa balcooa, Bambusa tulda, Melocanna hamiltonii, Dendrocalamus giganteus*) *Plectomia assamica, Plectomia bractealis, Cassia sophera* etc.

**Disruption of migratory animals**. There may be migratory route of mammalian wildlife species in the project stretch and thus some impacts are envisaged like man animal conflict (distruction of standing crops, hutments etc.,). Winter migratory birds may also use the riverine charland, islands, sand bars and some impacts may be envisaged like poaching by construction laborers. Ganges

River Dolphins and other aquatic animals use the river for movement from one stretch to other. The Ganges River Dolphins are reportedly found mainly in the main channel of the Brahmaputra River and the proposed anti-erosion and flood protection works shall be limited within 30m of the riverbanks. The migratory fish species like Hilsa (*Tenualosa ilisha*) and Anguilla (*Anguila bengalensis*) migrate through the main channel of the river i.e., through the deeper zones of the river.

Decline of population of Ganges River Dolphins and other species (EN, CR and VU). Ganges River Dolphin sightings are reportedly found mainly in the main channel of the Brahmaputra River and the proposed anti-erosion and flood protection works shall be limited within 30m of the riverbanks. It may be likely that these dolphins may occasionally near riverbanks during the lean season. The only impacts that are probable are that of accidental hitting by the barges to carry materials and being stuck in the shallow waters. Dolphin is sensitive to polluted water and any obstruction of the channels at this stage may disturb the breeding activities (June to August). Other wildlife may also at risk due to potential damage to their natural habitats and pollution from construction activities.

**Disruption of breeding and spawning section of the river.** Breeding grounds varies from species as well as location. It has been reported in the Assam Integrated Flood and Riverbank Erosion Risk Management Investment Program (AIFRERMIP) that most of the riverine smaller fish species, prefer the shallow courses of river for breeding and spawning. Some fish species refer wetlands and beels for breeding. Fish spawning seasons also vary from fish to fish. However, most normal seasons for almost 80% of fish species starts from April and ends in August (i.e., during pre-monsoon and monsoon seasons). Increase in siltation due to construction activity in the subproject area particularly during the breeding season, may disturb the breeding activities.

**Reduction on local fishing activities.** Locals were found to be fishing on the bank of the river with bamboo poles and nets and also using boats to lay nets across the smaller channels. Temporary flushing of the fish species towards the deeper part of the river may happen during the anti-erosion and flood protection works. The construction activities may increase the turbidity on the bank temporarily.

#### **Risk Analysis**

Environmental risk is a function magnitude of potential <u>consequences</u> (i.e. levels of magnitudes) and <u>likelihood</u> of these consequences to occur (i.e. levels of probability of occurrence). To quantify the environmental risks, the formula is:

### Likelihood x Consequence

To perform the risk analysis, ratings were assigned for different levels of likelihood and consequence to determine the level of environmental risks. The ratings are presented below:

Table 12: Likelihood or level of probability

Likelihood	Definition	Rating
Likely	Potential to occur more than twice during construction and/or operations	3
Unlikely	May occur once or twice during construction and/or operations	2
Rare	Highly unlikely to occur during construction and/or operations	1

Table 13: Consequence or level of magnitude

Consequences	Definition	Rating
Major	Significant damage or impact on the natural environment or communities.	3
Moderate	Limited adverse impact on natural environment or communities	2
Minor	No or minimal adverse impact on natural environment or communities.	1

When all environmental risks are assigned with likelihood and consequence ratings, then the formula is to be applied and results stated. These risks are then to be classified based on the levels of risk. The table below shows the categories of environmental risk based on the formula (i.e. Likelihood x Consequence).

**Table 14: Quantifiable Environmental risk matrix** 

Likelihood	Likely	3	3	6	9
	Unlikely	2	2	4	6
	Rare	1	1	2	3
High	High 6 and above			2	3
Medium 3-5		Minor	Moderate	major	
Low 0-2			С	onsequences	

The computation of level risk for the identified potential impacts are shown below. All environmental risks that have medium (3-5) and high ratings (6 and above) will have corresponding mitigation measures. To manage the potential impacts, biodiversity action plan

will be prepared and form part of the environmental management plan (EMP) of each subproject's initial environmental examination (IEE).

**Table 15: Computation of Environmental risk** 

Environmental Risks	Likelihood	Consequence	Environmental
			Risk Level
Damage to wetlands or beels	1	1	1
Increase in soil erosion	3	2	6
Water quality decline	3	2	6
Air quality decline	3	2	6
Noise level increase	3	2	6
Disturbance to land vegetation	2	1	2
Disruption of migratory animals	2	2	4
Decline of population of Ganges River Dolphins and other species (EN, CR and VU)	2	2	4
Disruption of breeding and spawning section of the river	2	2	4
Reduction on local fishing activities	2	2	4

# VII. Biodiversity Action Plan (BAP)

This section presents the Biodiversity Action Plan (BAP), which outlines the mitigation actions and monitoring activities to ensure that the proposed subprojects has no long-term net loss in biodiversity.

Conservation actions were developed for concerns on biodiversity features as result of the proposed subproject implementation and ensure the application of the mitigation hierarchy (i.e. avoid, minimize, mitigate/remediation and compensate/offset. The concept of the mitigation hierarchy is outlined below. This will allow for the careful management of risk and the best possible outcomes for the subproject without compromising the health, function and integrity of the ecological system and biodiversity features.

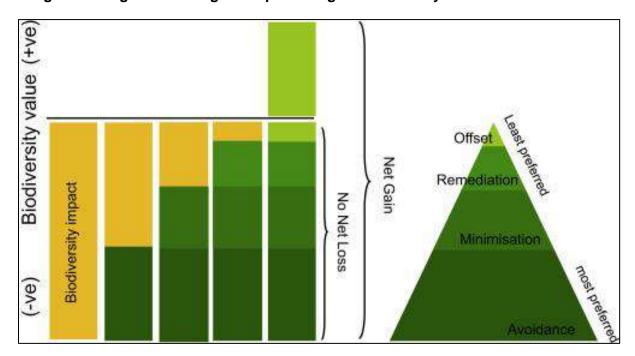


Figure 6: Diagram showing concept of mitigation hierarchy to achieve no net loss<sup>97</sup>

The actions to conserve habitats and wildlife population along the subproject areas aimed of achieving 'no net loss' to biodiversity in accordance with ADB's safeguards requirements. The requirements need evidence that the mitigation hierarchy will be applied, that avoidance is prioritized, and that offsets are only applied as a last resort where residual impacts are unavoidable. This biodiversity action plan will be integrated with the EMPs for each subproject.

<sup>&</sup>lt;sup>97</sup> Figure is sourced from "Net Gain: Seeking Better Outcomes for Local People when Mitigating Biodiversity Loss from Development. One Earth,Volume 1, Issue 2. 195-20" by Jones, J. P. G. and et. al. (2019).

Table 16. Biodiversity Action Plan (BAP)

Construction/ Subproject activity	Environmental Aspect	Anticipated Impact	Mitigation Measures	Responsible for Implementation	Responsible for Supervision
Construction of embankments and sluice gates  Operation of labour camps	Water resources	Water quality decline due to contamination of water flowing in wetlands or beels and Brahmaputra River.	<ul> <li>Avoidance: <ul> <li>No borrow soil should be dumped in streams.</li> <li>No labour should be allowed to do open defecate on river. This would result in increase in total coliform and faecal coliform in wetlands or beels.</li> <li>No material storage camps labours camps, borrow earth be allowed within 500 meters from riverbed and 1 km from the forest and Ecosensitive Zone.</li> </ul> </li> <li>Minimization: <ul> <li>Carry out construction works in non-monsoon season.</li> <li>During Monsoon spawning of fishes take place. The schedule of embankment work should be planned in manner that it is over before arrival of monsoon.</li> <li>As barge to carry construction materials, old boats should not be utilized and over loading the capacity is not allowed.</li> </ul> </li> </ul>	Contractor	PISC, PIU and PMU

Construction/ Subproject activity	Environmental Aspect	Anticipated Impact	Mitigation Measures	Responsible for Implementation	Responsible for Supervision
Sourcing of materials for filling-up geo-bags Earthworks and slope stabilization along river banks Construction of embankments and sluice gates	Soil stability	Increase in soil erosion results from construction works that disrupts bank slopes, sandbars and existing embankments	<ul> <li>Remediation: <ul> <li>Provision of silt traps should be available.</li> <li>Embankment soil should be stabilized regularly.</li> <li>The slopes of embankments should be stabilized adopting bioengineering measures.</li> <li>Grassing, seeding and mulching are biological measures to stabilize river banks.</li> <li>The soil used in embankment should be tested for pollutants like heavy metals.</li> <li>There should be provision of mobile toilets at all construction site.</li> <li>Modern flood embankments will be built and/or rehabilitated and will have openings (ie: sluice gates with fish passes) to enable riverfloodplain interconnectivity and enhance biodiversity</li> </ul> </li> <li>Avoidance: <ul> <li>Construction shall be scheduled during non-monsoon season.</li> </ul> </li> <li>Minimization: <ul> <li>Obtain materials from aggregate and sand quarries/crusher sites which has necessary permissions from the Department of Mines and Geology, Prior EC from SEIAA/MoEF&amp;CC and CTO from PCBA</li> </ul> </li> </ul>	Contractor	PISC, PIU and PMU

Construction/ Subproject activity	Environmental Aspect	Anticipated Impact	Mitigation Measures	Responsible for Implementation	Responsible for Supervision
			<ul> <li>Remediation: <ul> <li>Afforestation shall be undertaken with community participation.</li> </ul> </li> <li>Soil erosion shall be visually checked on potential erosion zones during construction phase.</li> <li>The slopes of embankments should be stabilized adopting bioengineering measures.</li> <li>Grassing, seeding and mulching are biological measures to stabilize river banks.</li> </ul> <li>Exposed surface shall be resurfaced and stabilized as soon as possible and covered by straw or mulch to avoid soil loss in the intervening period.</li>		
Construction of embankment, antierosion works and activities within construction camps	Ambient air quality	Air quality decline results from implementation of subprojects and related construction works.	<ul> <li>Avoidance: <ul> <li>Batching plants shall be located away from high biodiversity areas, and be fitted with the air pollution control devices.</li> <li>No sand mining or any form construction works will be done in Dibru-Saikhowa Wildlife Sanctuary.</li> </ul> </li> <li>Minimization: <ul> <li>The emission shall meet Pollution Control Board standards.</li> <li>The batching plants must be sited</li> </ul> </li> </ul>	Contractor	PISC, PIU and PMU

Construction/ Subproject activity	Environmental Aspect	Anticipated Impact	Mitigation Measures	Responsible for Implementation	Responsible for Supervision
			at least 1 km in the downwind direction from wildlife habitats with high biodiversity value.  - All slopes and embankments will be turfed as per best engineering practices to help minimize the dust generation during operation.		
			Remediation:  - Vehicles delivering loose and fine materials like sand and fine aggregates shall be covered to reduce spills on existing road.  - Water may be sprayed on earthworks, on a regular basis.  During and after compaction of the sub-grade, water will be sprayed at regular intervals to prevent dust generation.		
			- Regular maintenance of machinery and equipment will be carried out		
			Ambient air quality monitoring shall be carried out during construction and the first year of operation phase as per the Environmental Monitoring Plan (EMoP)		
			- Plantation along the embankment shall be maintained.		
Construction embankment, and	of Acoustic i- environment	Noise level increase results from	Avoidance: - Stationary equipment shall be	Contractor	PISC, PIU and PMU

Construction/ Subproject activity	Environmental Aspect	Anticipated Impact	Mitigation Measures	Responsible for Implementation	Responsible for Supervision
erosion works and activities within construction camps		implementation of subprojects and related construction works.	placed along low biodiversity value areas.  No sand mining or any form construction works will be done in Dibru-Saikhowa Wildlife Sanctuary.	•	
			<ul> <li>Minimization:         <ul> <li>use of appropriate temporary noise barriers especially near noise sensitive receptors identified near the construction zone</li> </ul> </li> <li>Construction activities shall be prohibited between 9.00 pm and 6.00 am near high biodiversity value areas throughout the subproject stretch</li> </ul>		
			Remediation: Construction equipment and machinery shall be fitted with silencers and regularly maintained Regular noise monitoring measurements shall be carried out as per the EMoP during the construction period and 1st year of the operation period		

Construction/ Subproject activity	Environmental Aspect	Anticipated Impact	Mitigation Measures	Responsible for Implementation	Responsible for Supervision
	Biodiversity values	Disruption of migratory animals in the Brahmaputra River.  Decline of population of Ganges River Dolphins and other species (EN, CR and VU).  Disruption of breeding and spawning section of the river.	<ul> <li>Avoidance: <ul> <li>The construction activity in the riverbed shall be prohibited during the breeding period of April to August.</li> <li>Poaching, hunting and fishing by the construction workers shall be strictly prohibited.</li> </ul> </li> <li>Minimization: <ul> <li>Channels are not permanently obstructed during the construction period in any way nearby the work zone.</li> </ul> </li> <li>If Ganges River Dolphins are sighted near to the riverbanks during the construction period, works shall be temporarily suspended till it move out into the main channel. The same action will be taken for terrestrial and aquatic mammals.</li> <li>No work will start until clearance from wildlife authority is achieved. All conditions in the clearance should be strictly followed.</li> </ul> <li>Remediation: <ul> <li>Capacity building and workshops for the laborers shall be conducted about biodiversity and managing</li> </ul> </li>	FREMAA to get clearance	PISC, PIU and PMU

Construction/ Subproject activity	Environmental Aspect	Anticipated Impact	Mitigation Measures	Responsible for Implementation	Responsible for Supervision
Construction of embankment and anti-erosion works	Areas having biodiversity of significant social, economic, or cultural importance to local communities	Reduction on local fishing activities	risks to wildlife.  In case of accidental trappings due to construction works, wildlife department shall be immediately contacted for necessary actions.  Biodiversity and ecology assessment including surveys/census of IUCN Red listed species shall be carried out during the first monsoon season in construction period and winter season in the operation for all the 4 subprojects.  Avoidance: Construction shall be scheduled during non-monsoon season.  Minimization: Passage of local people to the river will not be blocked, and ensure access to the temporary ghats.  Remediation: Any local facilities affected shall be restored or maintained for undisturbed movement of the fisherman.	Contractor	PISC, PIU and PMU
			- During the construction, provide a		

Construction/ Subproject activity	Environmental Anticipated Aspect Impact		Mitigation Measures	Responsible for Implementation	Responsible for Supervision
			clear signages to guide which areas that local fishing boat should not pass.  During construction phase, contractors will provide alternate landing sites (ghats) with berthing facilities, access, and other common infrastructure  Regular consultation with local people in view of construction works.  In places the riverbank protection will provide steps to facilitate landing of local boats in support of trade and river crossings		

## Offsetting

Nature-based solutions (NbS) such as bioengineering techniques through planting of reeds will be pilot tested along embankment slopes. This will reduce maintenance requirements of the infrastructures and provide local stakeholders with income generating activities opportunities. Assam Agroforestry Development Board (AADB) will develop, implement, improve, guide, and supervise pilot NbS including relevant research and dissemination of research results. The pilots will provide employment opportunities for riverine rural poor and as the pilots can be upscaled to broader implementation, more employment opportunities will be created in the next phases. The purposes of the AADB pilots are to prevent erosion of the slopes of embankments, to plan and promote wetland revival and biodiversity, and to promote siltation on possibly reclaimed land.

For the NbS for embankments and riverbanks, the slopes shall be stabilized by using vetiver, khas and other deep-rooted grasses in different type of embankments. AADB shall also plan and execute business models for sustainable harvesting of these grasses through local communities as part of livelihood improvements for people vulnerable to flooding and riverbank erosion.

AADB also plans to undertake wetland conservation for watershed conservation and livelihood support. Identification of suitable vegetation for selected wetland conservation, wherein multipleuse of wetlands shall be promote and invasive species like water hyacinth (*Pontederia crassipes*) etc. shall be removed.

### VIII. Conclusion

The purpose of a critical habitat assessment is to identify areas of high biodiversity value that meet criteria set in ADB SPS 2009 and corresponding thresholds by IFC in Performance Standard 6 on Biodiversity Conservation and Sustainable Management of Living Resources (IFC, 2012a/2019). Based on the assessment, all the subprojects trigger Criterion 5, where the areas have biodiversity of significant social, economic, or cultural importance to local communities. Brahmaputra River and wetlands serve as fishing grounds to ensure food security. Fishing grounds should be classified as a priority economic importance. Locals were found to be fishing on the bank of the river with bamboo poles and nets and using boats to lay nets across the smaller channels.

The Ganges River Dolphin (EN) is noted from interviews with local people. In all subproject areas, there are sightings of this species and records from Assam Inland Water Transport Project, Dolphin Study Report (or AIWTDS) within the area of occurrence (1km radius from each subproject sites). However, there were no findings of Ganges River Dolphins in all proposed subproject areas during actual biodiversity survey. Available data is not sufficient to conclude dolphins would trigger critical habitat.

Dibru-Saikhowa National Park is the nearest protected area, particularly for works under Dibrugarh Subproject. There are no proposed works inside the boundaries of the national park. To manage potential impacts, biodiversity action plan includes prohibitions and mitigation measures that will be implemented during construction period.

Below are the SPS 2009 requirements for critical habitat, and compliance of the proposed project to meet these necessary conditions.

(i) There are no measurable adverse impacts, or likelihood of such, on the critical habitat which could impair its high biodiversity value or the ability to function.

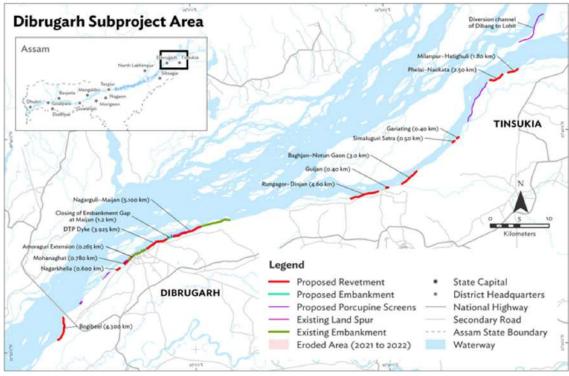
Compliance: Structural works of the project would create temporary disturbances to fishing activities of local people. However, this are only temporary and specific to the sites of construction works. Without the implementation of subprojects, target areas will be continuously affected by floods and severe soil erosion that would put the socioeconomic conditions and life at an increasing risk, and could potentially worsen the living environment due to future extreme weather events. For the Ganges River Dolphins (EN), this species is not likely to meet the thresholds of the critical habitat (Criterion 1a and 1c). Secondary data shows presence of this species within the area of analysis of the proposed protection works during monsoon period. Primary data collected for the project did not show any presence of the species during the dry season (data collected during March-April 2023). There may be potential impact to this species due to transport of materials for the works through barges. However, construction works will be done during dry season when dolphins are in the deep channels and not nearby river banks.

- (ii) The project is not anticipated to lead to a reduction in the population of any recognized endangered or critically endangered species or a loss in area of the habitat concerned such that the persistence of a viable and representative host ecosystem be compromised.
  - Compliance: There are EN and CR species in Dibru-Saikhowa NP, however no proposed works will be implemented inside the protected area. The subprojects will not lead to the reduction of Ganges River Dolphin's (EN) population and loss of its habitat because this species can be sighted within 100 m or more from the river bank during monsoon season when there is no construction works. To have measures safeguarding wildlife and their habitats, BAP will be part of contractors' commitment to mitigate the potential impacts from civil works.
- (iii) Any lesser impacts are mitigated (Mitigation measures will be designed to achieve at least no net loss of biodiversity. They may include a combination of actions, such as post project restoration of habitats, offset of losses through the creation or effective conservation of ecologically comparable areas that are managed for biodiversity while respecting the ongoing use of such biodiversity by Indigenous Peoples or traditional communities, and compensation to direct users of biodiversity)

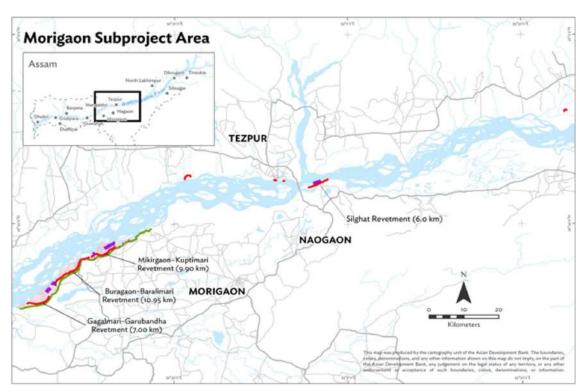
Compliance: The project will implement NbS. As a form of offsetting and to achieve no net loss, it will be beneficial in strengthening the flood protection works and embankment, and rejuvenating target wetlands along the Brahmaputra River.

## Appendix 1. Map showing locations of the 4 subprojects

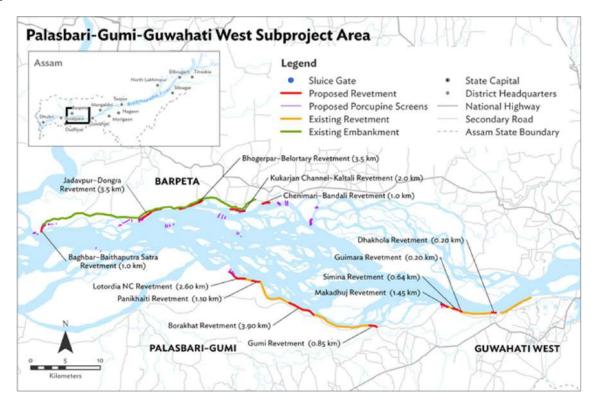
# Appendix 1a.



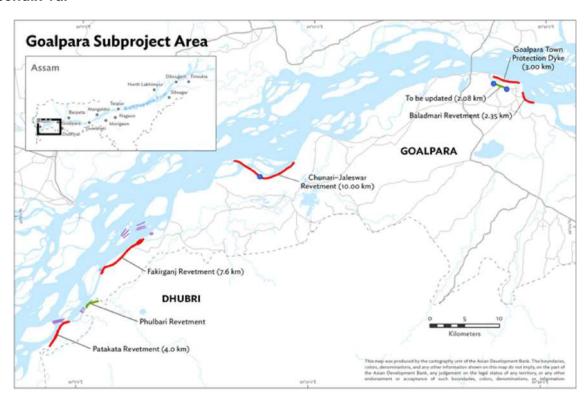
# Appendix 1b.



## Appendix 1c.



## Appendix 1d.



# Appendix 2. Summary of structural works in 4 subprojects

Subproject Men (kn		nk-	Upgrading Embankments (km)		Riverbank Revetments (km)		Adaption Works/Emer- gency contin- gency (km)		Porcu- pine screen (no.)	Porcu- pine screen (km)	Regulator (no.)		Fish pass (no.)	Other works
Dibrugarh (Including Tinsukia district)	Close gap in embankment at Maijan Beel	1.20	0		Nagaghuli to Kachari Line	0.90	Kasuoni	1.00	173	24.1	RCC triple	1	1	Revive of
					Filunuguri to 7400 ft Spur	1.70	Mothola	2.40			shutter sluice gate			Maijan beel with
					DTP Dyke (Dibrugarh Town Area)	3.93	DTP dyke	1.00			in Maijan Beel em-			nature based so-
					DTP Dyke (Amoraguri)	0.27	Emer- gency	0.25			bankment			lutions
					Mohanaghat	0.78								
					Nagakhelia 0.6									
					Chaulkhowa at D/S of Bo- gibeel Bridge	3.69								
				Milanpur to Hatighuli	1.50									
				Pheliai to Naokota	2.00 0.40									
						Gariating Gaon								
					Simaluguri Satra	0.40	0.40							
					Bahjan to Notun Gaon	2.10	)							
				upstream Guijan	0.30									
					Rungagorah to Dinjan	2.70	7							
Subproject Total	1.20		0		21.26		4.65		173 24.1		1		1	
Morigaon	0	Shift- ing/wid-		0.70	Mikirgaon-Kathani-Tenga- guri area	7.50	Emer- gency	0.25	7	1.0	0	- (	0	-
			ening existing		Kuptimari-Balidunga area	1.90								
			embank- ment at Kup- timari		Upstream of Panchali spur	0.25								
			Chutia- gaon	1.38000	Downstream of Panchali spur to Baralimari	2.00								
			spur re- coup- ment		Gagalmari-Garubandha area	4.00								
Subproject Total	0		1.15		15.65		0.25		7	1.0	0		0	

Subproject New Embank- ments (km)		nk-	Upgrading Em- bankments (km)	Riverbank Revetments (km)		Adaption Works/Emer- gency contin- gency (km)		Porcu- pine screen (no.)	Porcu- pine screen (km)	Regulator (no.)		Fish pass (no.)	Other works
PGP/Gu- wahati West	0		0	Kalitapara	0.80	Palash- bari	3.50		2.7	0		0	Pump house at Palishbari Hostel for
				Futuri	1.45	Guwahati West	5.00						
				Simina	0.64								
				Guimara									trainees
				Gumi		Emergency	y 0.25						next to Assam
				Borakhat	3.90								Water
				Panikhaity	1.10								Center in
				Lotordia	2.60	1							Guwahati
Subproject Total	0		0	11.54		8.75		8	2.70	0		0	
Goalpara	Embank- ment Goal- para town	ment Goal-	0	Goalpara Town Two stretches, 2.35 km - Baladmari 3.00 km - Goalpara (geobags with PCC blocks)	5.35	Emer- gency	0.25	6	4.50	Goalpara town (1 shutter sluice and 4 shutters sluice)	2	0	
				Chinair to Jaleswar	6.00					Chunari (4 shutters)	1	0	
Subproject Total	2.08		0	11.35		0.25	0.25		4.50	3		0	
Project To- tal	3.28	3.28 1.15 59.80			13.90		194	32.30	4		1	As above	

# Appendix 16. Lessons Learned from Assam Integrated Flood and Riverbank Erosion Risk Management Investment Program (AIFRERMIP)

**Introduction:** Out of India's total land area of 329 million hectares (ha), more than 40 million ha are prone to floods. Flooding is a recurrent hazard and has been increasingly severe in recent years. Riverbank erosion is one of the most prominent causes of disasters in Assam due to highly dynamic morphology of the Brahmaputra River and its tributaries. About 40% of the state (i.e., about 9.4% of the national flood prone area) is inundated on average annually during the monsoon by the Brahmaputra River and its tributaries, resulting in damages and loss of assets and crops.

The Assam government's development plans reflect the critical need for effective, sustainable flood risk management since most urban and agriculture areas are prone to floods and have suffered devastation from flooding for years. As part of the boarded plan to address and manage the flood hazard in the state of Assam, the multitranche financing facility (MFF) between the Government of India and the Asian Development Bank (ADB) for the Assam Integrated Flood and Riverbank Erosion Risk Management Investment Program (AIFRERMIP) was approved by ADB in 2010 with two tranches.<sup>98</sup>

The program used a phased approach and focused on three selected and appraised subprojects—Palasbari—Gumi, Kaziranga, and Dibrugarh—that have flood embankment systems protecting critical urban and productive rural areas along the Brahmaputra River, and capacity-building initiatives. The program introduced international best practices of riverbank protection technologies and community participation. A major initiative was state-level institutional capacity strengthening for flood and erosion risk management. Resilience against the possible impacts of climate change which may increase the frequency and magnitude of flood disasters was to be strengthened through the investment program, thereby contributing to the efforts of climate change adaptation.

Project 1 (Tranche I) became effective on 4 August 2011 and was completed on 31 July 2017. Project 1 successfully executed immediately required protection works in the three subproject areas, and laid the foundations for institutional strengthening for flood and riverbank erosion risk management (FRERM) and community participation. Project 2 (Tranche II) was approved by ADB on 30 November 2018 with completion date of 18th October 2020. Project 2 aimed to complete the remaining protection works in the same three subproject areas, and continue institutional strengthening activities, to accomplish the appraised investments with necessary refinement.

The MFF and projects 1 and 2 are rated *likely sustainable*. The design and technology adopted in the subprojects are innovative and appropriate given (i) the huge advantages of non-structural and innovative structural solutions and technology (geotextile bags, pro-siltation, and heightened embankments), which have addressed climate resilience and morphological changes; and (ii) the involvement of communities in flood management and their provision with better opportunities for income generation and tourism<sup>100</sup>. The project was nonrevenue-generating and so the financial internal rate of return was not calculated. Instead, financial sustainability was assessed based on

<sup>&</sup>lt;sup>98</sup> ADB. 2010. Report and Recommendation of the President to the Board of Directors: Proposed Multitranche Financing Facility to India for the Assam Integrated Flood and Riverbank Erosion Risk Management Investment Program. Manila.
<sup>99</sup> Built during 1950–1960, the area's flood embankments are among the most critical reaches of the Brahmaputra River, spanning 90 kilometers (km). They are at risk of being breached because of river erosion and overtopping during extreme floods.

<sup>&</sup>lt;sup>100</sup> Besides tourism, livelihood activities were weaving and spinning, agro-diversification, and vegetable production.

guidelines of the ADB.<sup>101</sup> The analysis shows that the program is likely to be financially sustainable since, historically, WRD has received on average 85% of the operation and maintenance (O&M) budget from the Assam government, and the agency has been utilizing on average 94% of its budget in the last few years.

Environmental Safeguards ADB approved environment category of project 1 was A, per ADB's Environment Policy 2002; and category B for project 2, per ADB's Safeguard Policy Statement (SPS) 2009. The environmental impact assessment (EIA) report was prepared in June 2009 and disclosed on the ADB website. The EIA was carried out in the three subproject areas covered by Projects 1 and 2. While no significant negative environmental impacts were anticipated, ADB classified project 1 as environmental category A in consideration of the diverse riverine environment. An environmental assessment and review framework (EARF) was prepared and disclosed on ADB website to guide the subprojects selection, screening and categorization, environmental assessment, preparation, and implementation of the safeguards plans and documentation. Three initial environmental examination (IEE) reports were prepared for subprojects under project 2 from March to August 2018 and disclosed on ADB website. The EARF was also updated and disclosed to reflect the requirements for small community works proposed under project 2. An addendum to the IEE report—covering the Health and Safety Plan (in response to the coronavirus disease COVID-19 pandemic)—was prepared and disclosed on ADB website in June 2020 under project 2.

Positive environmental impacts included preservation of flora and fauna from the impacts of river erosion and flooding, including wetlands, pond fisheries, and agricultural lands. Interventions near Kaziranga helped preserve wildlife habitat by preventing the impacts of sudden flooding (from embankment breach). Based on environmental monitoring reports, no damage was occured to the endangered species (i.e. Ganges River Dolphins) and to Kaziranga National Park. he anticipated impacts on hydrology and morphology were also deemed insignificant. This is because the program supported the proper functioning of the existing flood embankment systems, and riverbank protection works were carried out taking an adaptive approach, i.e., providing protection along the naturally developed bank lines where and when necessary. Nevertheless, close monitoring was undertaken to detect any unforeseen impacts and that mitigation measures were provided. Possible negative impacts included those associated with construction, which were temporary, site-specific, and reversible and could be mitigated through prescribed mitigation measures under the environmental monitoring and management plan that was operationalized under the projects, with the necessary capacity building of the executing agency.

**Statutory environmental compliance** The regulatory permissions required under the then prevailing environmental and labor-related laws of India at the national, state, and local levels were reported to have been obtained—with significant delays for both projects 1 and 2. Given the nature of activities undertaken under both projects, regulatory compliances were commonly required. During project 1, the regulatory permission to undertake works in the Kaziranga National Park area was significantly delayed. As a result, the works proposed in this protected area were shifted to project 2 for implementation. The level of regulatory compliance during project 1 was observed to be limited. During the initial stages of project 2 implementation, regulatory compliance continued to be limited and needed persistent efforts to obtain them. The state's Forest Department had imposed penal sanctions for the regulatory lapses for which the civil works contractors paid fines imposed by the regulatory agency. The applicable forest and tree-cutting permissions were obtained. Initially, during project 2 implementation, regulatory shortcomings were observed: the earth used were obtained from borrow areas, construction materials were procured from quarries and mines,

<sup>&</sup>lt;sup>101</sup> ADB. 2019. Financial Analysis and Evaluation: Technical Guidance Note. Manila.

construction water was sourced from wells and bore wells, and construction plants were utilized for the projects. With sustained follow-ups, these shortcomings were addressed to achieve regulatory compliance. Labor licenses, as required under the labor laws of India, were also obtained and renewed with some lapses during project 2 implementation. With regular follow-up, it was ensured that the project personnel were adequately insured by the contractors and their subcontractors during the implementation of the projects. By the project closure, all regulatory permissions were reported to have been obtained and were valid.

**Institutional arrangements.** During the implementation of project 1, the project management unit (PMU) designated one of its contractual staff as the environmental officer with the additional responsibility of managing the tasks related to environmental safeguards. The PMU-designated environmental officer did not possess the requisite academic background or professional experience in the subject area. This officer participated in ADB-organized capacity- building programs on safeguards for enhanced understanding. The same environmental officer continued to provide inputs for project 2. The executive officer of the PMU was ably supported by the environmental expert engaged within the consultancy firm. The civil works contractors designated their existing site engineers and/or engaged environment, health, and safety officers to implement the environmental management and monitoring plans. During project 2, the executive officer of the PMU held regular review meetings for environmental safeguards with the staff from the consulting firm and the contractors, which was helpful in identifying the areas requiring attention. Overall, the institutional arrangements during implementation were assessed to be just adequate. Towards the closure of the MFF program, the PMU was staffed with two full-time environmental practitioners on a long-term contractual basis who both have the requisite academic training and professional experience.

Implementation of environmental management, monitoring, and reporting. The civil works contracts included the environmental management and monitoring plans (EMMP). The consultant's and contractors' staff were provided training by the environmental expert from the consulting firm to understand the requirements in the EMMPs. The overall implementation of the EMMPs could have been better if the corrective actions were systematically executed. The concern areas—such as safety measures at the sites, the provision of basic amenities to laborers, housekeeping practices, and others—continued throughout the implementation of both projects 1 and 2. This is due to the adequate institutional set up to manage environmental safeguards. The testing of parameters for ambient air quality and noise levels was very limited during the initial stage of the project, which improved with regular follow-ups by the PMU and by the project management consultant. The environmental performance of the MFF improved over the period with increased monitoring and coordination by ADB with the project staff. During project 2 implementation, time-bound corrective action plans to address shortcomings were prepared but implemented with some delays. Semiannual environmental monitoring reports (EMR) since project commencement to its operation period were submitted with some delays. The testing of parameters for ambient air quality, water qualities, and noise levels and the submission of semi-annual EMRs improved over the period with regular guidance from ADB. A total of 20 EMRs (during July 2014 to September 2022), capturing the implementation of environmental safeguards during construction and operation stages, were prepared. The EMRs captured the status of regulatory compliances, the implementation of EMMPs, and the public consultations held during the implementation of the program, and these were disclosed on ADB website.

**Public consultation and grievance management system** The project staff from the PMU, project implementing units (PIUs), consultants, and contractors conducted consultations with the local residents and other government agencies including regulatory agencies regarding project-related activities. The project staff increased the frequency of informal consultations with the locals to disseminate project benefits, identify issues, and address problems encountered by the public

during implementation. Copies of environmental planning documents were made available at site offices. The grievance redress committees were established at PMU and PIU levels and continued to be functional till closure of the project. The routine grievances registered at site offices on environmental aspects were mainly on issues such as dust, removal of debris, and borrowing earth from authorized areas. The project staff responded to these grievances within a reasonable time and obtained feedback from the complainants about their resolution prior to closing the grievance log.

The project engaged women in FRERM decision-making by increasing their participation in public consultations and representation in community-based village DMCs. Project 2 included lessons learned on gender in the draft FRERM plan document, which emphasized building the gender-mainstreaming capacities of FREMAA staff. The institutional environment and gender-mainstreaming capacity building will have long-term impact. The enabling factors will contribute to the likely sustainability of GAP achievements.

Conclusion The environmental implementation performance of the program was initially lacking due to limited institutional arrangements under the project, however, it improved over the period with increased monitoring and coordination by ADB with the project staff during project 2 implementation. Better environmental performance could have been achieved by deploying appropriate safeguards experts at the PMU and among contractors. To improve the environmental performance of the project, the envisaged institutional arrangements for environmental safeguards should be fully functional from commencement to closure of the project. The PMU and PIUs were unfamiliar with ADB's procedures and policies on environmental safeguards during the initial stages of the project, and needed regular handholding by ADB through training at frequent intervals during the implementation of the project.

Appendix 17. No Objection Letter from Office of the Principal Chief Conservator of Forest (Wildlife) and Chief Wildlife Warden for construction activities within the ESZ of Orang NP and Pobitora WLS.

GOVERNMENT OF ASSAM

OFFICE OF THE PRINCIPAL CHIEF CONSERVATOR OF FORESTS (WLDLIFE) AND CHIEF WILDLIFE WARDEN, ASSAM::PANJABARI::GUWAHATI 37/MAHATI 27/MAHATI 27/MAHATI

Email ID: pccf.wl.assam@gmail.com

No. WL/FG.31/Water Resource/2023,

Date: 14.07.2023

To,

The Additional Chief Engineer, EAP Wing, Water Resource Department, AWC, Basistha, Guwahati-29.

Sub: Permission for execution of river protection works under ADB funded Climate Resilient
Brahmaputra Integrated Flood and River Bank Erosion Risk Management Project
(CRBIFRERMP) in Assam near Protected Area – regarding.

Ref: 1. CEO, FREMAA's letter No. FREMAA (P)/PROJ/17/2022/4418 dated 30.06.2023.
 Your letter No. WR/ACE/EAP/ADB/2/2022-23/82, dated 14.07.2023.

Sir

With reference to the subject and letters cited above it is to inform you that, as per the O.M. dated 17th May, 2022 issued by the MoEF & CC, Govt. of India vide letter No. FC-11/119/2020/FC and in view of your letter dated 14.07.2023 mentioned under ref. 2 conveying that porcupine screen will be excluded from the river work near Protected Areas under the ADB funded CRBIFRERMP, no objection is hereby conveyed to implement the ADB funded Climate Resilient Brahmaputra Integrated Flood and River Bank Erosion Risk Management Project in the Eco Sensitive Zone of Dibru Saikhowa National Park, Orang National Park and Pobitora Wildlife Sanctuary subject to fulfilment of the following conditions:

- 1. No porcupine screens shall be installed.
- No adverse impact shall be caused to Gangentic River Dolphin and other riparian wildlife including their habitat during project implementation.

This is for favour of kind information and necessary action.

Yours faithfully,

(Sandeep Kumar, IFS)
Principal Chief Conservator of Forests, Wildlife & Chief Wildlife Warden, Assam.

Copy for information & necessary action to:

- 1. Divisional Forest Officer, Tinsukia Wildlife Division, Tinsukia.
- 2. Divisional Forest Officer, Guwahati Wildlife Division, Guwahati.
- Divisional Forest Officer, Nagaon Wildlife Division, Nagaon.
- 4. Divisional Forest Officer, Mangaldoi Wildlife Division, Mangaldoi.
- 5. Divisional Forest Officer, Nagaon Division, Nagaon.

Principal Chief Conservator of Forests, Wildlife & Chief Wildlife Warden, Assam.

Contd..2

### Copy for information to:

- Additional Chief Secretary to the Govt. of Assam, Environment & Forest Department, Dispur, Guwahati-06.
- Additional Chief Secretary to the Govt. of Assam, Water Resource Department, Dispur, Guwahati-06.
- Principal Chief Conservator of Forests & Head of Forest Force, Assam, Panjabari, Guwahati-37.
- 4. Additional Principal Chief Conservator of Forests, Upper Assam Zone, Jorhat.
- 5: Chief Executive Officer, FREMAA, Basistha, Guwahati-29.
  - 6. Conservator of Forests, Northern Assam Circle, Tezpur.

Principal Chief Conservator of Forests, Wildlife & Chief Wildlife Warden, Assam.





